suriname prosperity village perica

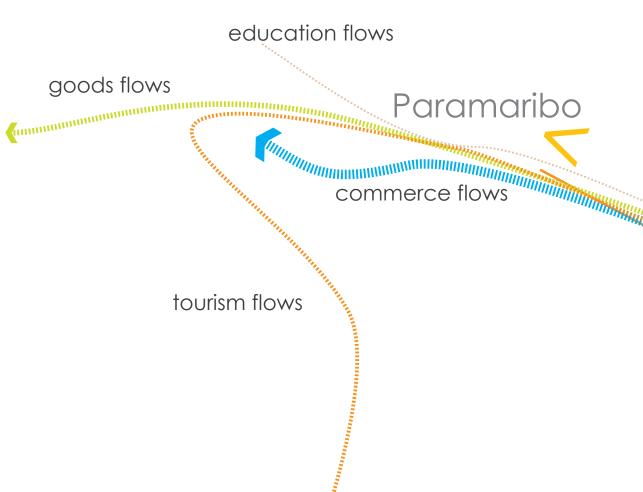


north suriname Development of Perica as an ecological village and model for future urban growth.

Valuable information was collected, through interviews with local people about the small initiaves upon which they base the development of their settlements.

The places visited composed an image of the economic, social and environmental conditions in Suriname, much more tactile than the one created during our outside-in approach.

+ + + + + - - - - - - - - supporting family structure but criminality social issues colonial history can be a great potential but the inland war is still preventing development history politics development + + + + + + + + - + + - + - + - + - + - + - - + - + skeptical about the urban areas but the road provides easy access economy people don't use the existing possibilities tourism +++ good existing examples services Paramarib . Afoboka Dam wine Vision:



an approach sensitive to the particular locality. The inhabitants of Perica are developing their village by combining/production of podosiri palm and small scale eco and agro tourism.

a design based on the instance: people use what they have and do not make more than they need.

a method of Celebration, where the example of Perica by celebrating its particularity can spread in its surrounding region

a seed, a forest & fifty tourists

Christina ampatzido

Urbanism Spacelab

main mentor:

Alexander Vollebregt Urban Renewal and Management

mentor:

Thorsten Schuetze Environmental Design

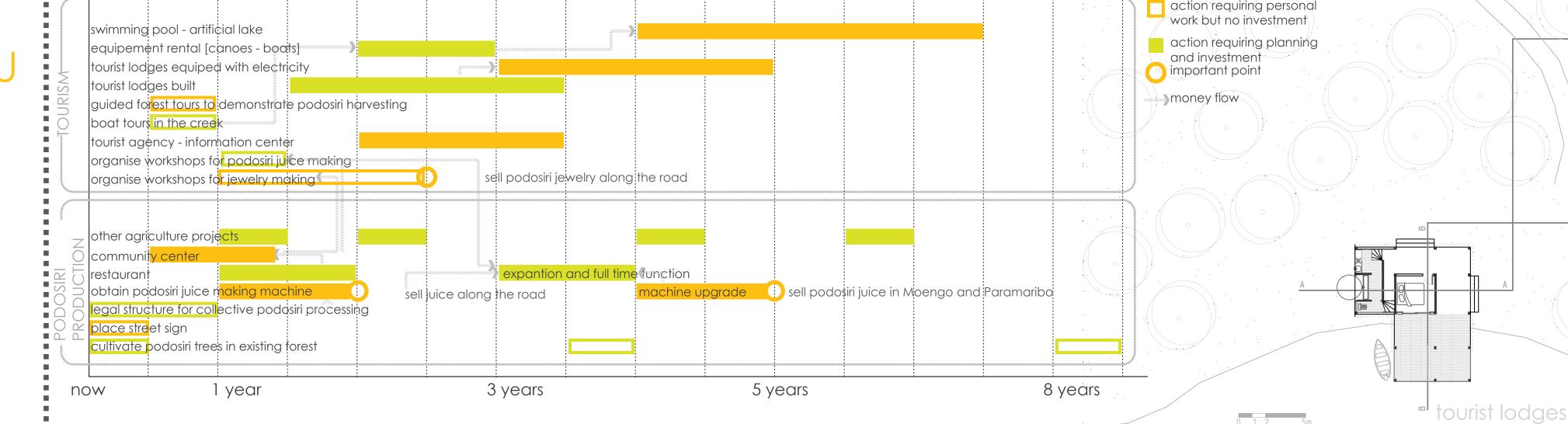
mentor:

Wim Poelman Product Development



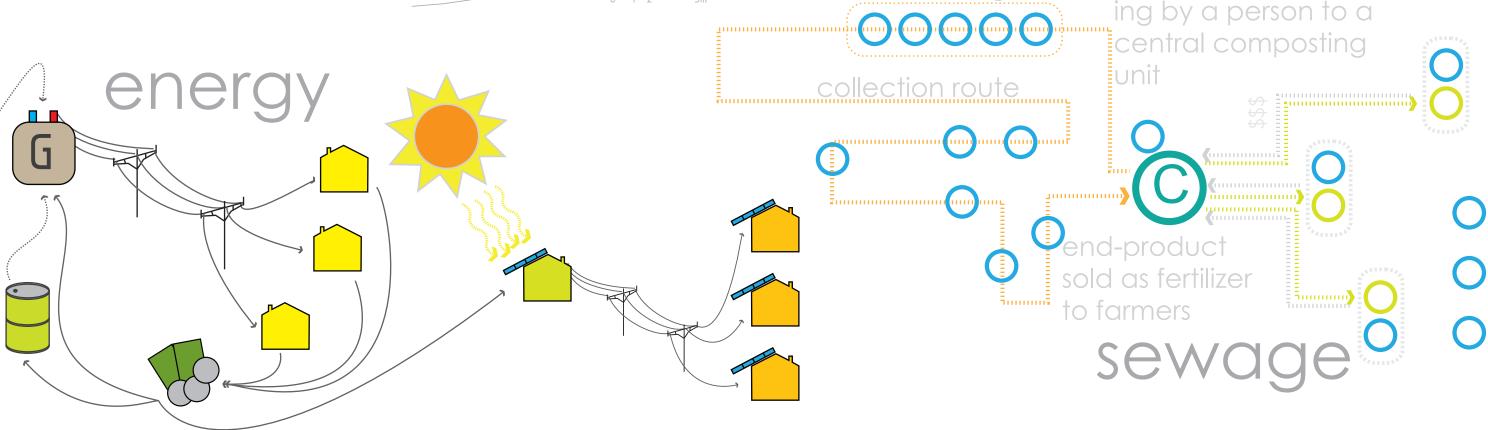


Integration with Eco & Agro Tourism



Ecological Perspective





collection and process-