Hybrid Hydro- Habitat Maayan Daniel



l. Problem Statement

ll. Hypothesis

III . Research Question

IV. Factual/Technological Research

V. Spatial/Architectural Research

VI. Project Proposal

VII. Conclusion

Content

l. Problem Statement

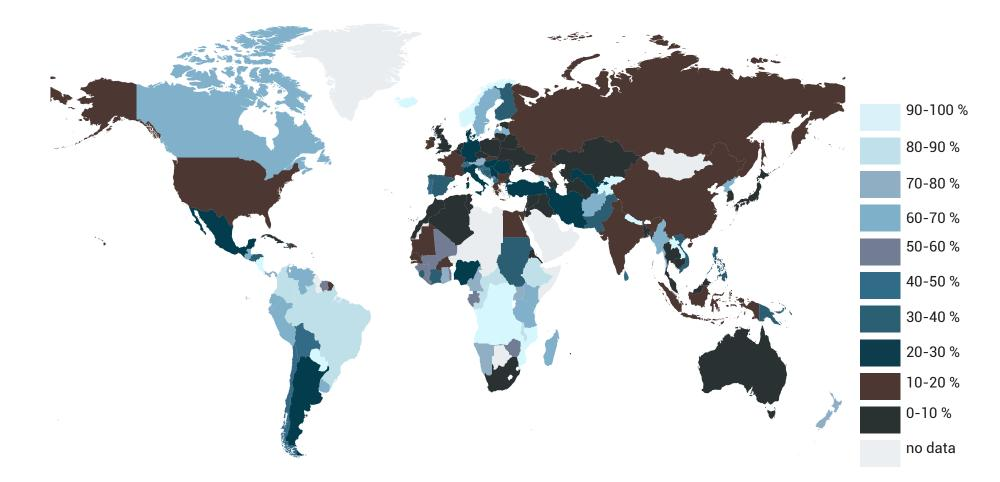
II. Hypothesis
III. Research Question
IV. Factual/Technological Research
V. Spatial/Architectural Research
VI. Project Proposal
VII. Conclusion

_

Content

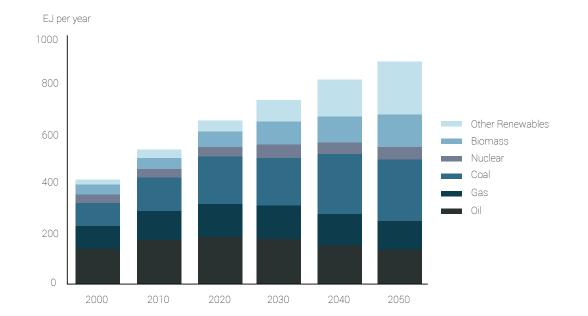
Energy Perspective

Problem Statement



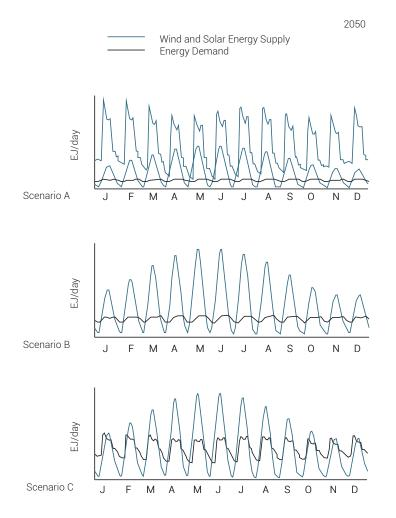


"Eventually, locally developed alternative supplies -- biofuels, wind, and thermal solar -- also contribute on a much greater scale than before (Shell, 2008)."





Intermittency Graph



Energy Perspective

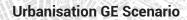
Table I. Summary of energy storage demands in demand scenarios I, II, and III, based on the model deschribed and GEA prognosis for average renewable energy generation in 2030 and 2050.

Demand Scenario	Short term storage demand 10 ⁻² EJ/day		Long term, seasonal, storage demand, EJ	
	2030	2050	2030	2050
I	2-8	5-9	16.5	108
II	2-9	3-20	10.7	27.5
III	1.5-8	1-14	10.8	29.2



Urbanisation Perspective

Problem Statement

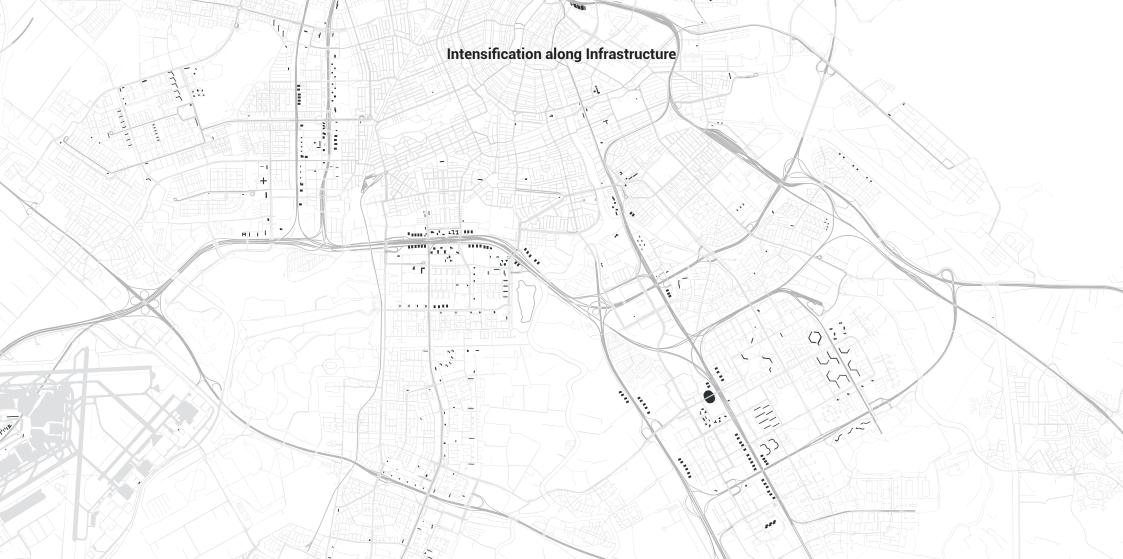


Urbanisation Perspective

Sourc



Urbanisation Perspective



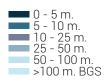
Urbanisation Perspective

Environmental Perspective

Problem Statement

Current Availability of Salt Groundwater, 2018

Depth underneath groundlevel 1000 mg/L Chloride-limit



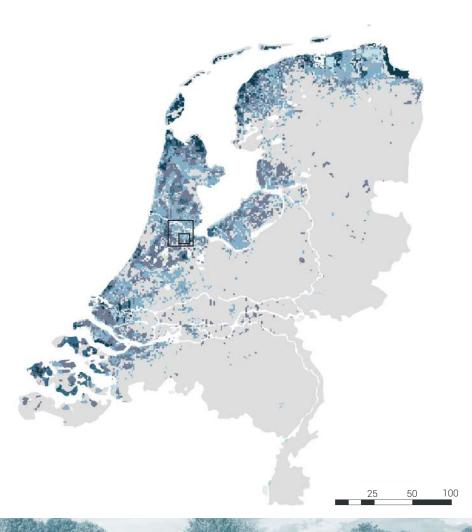


100

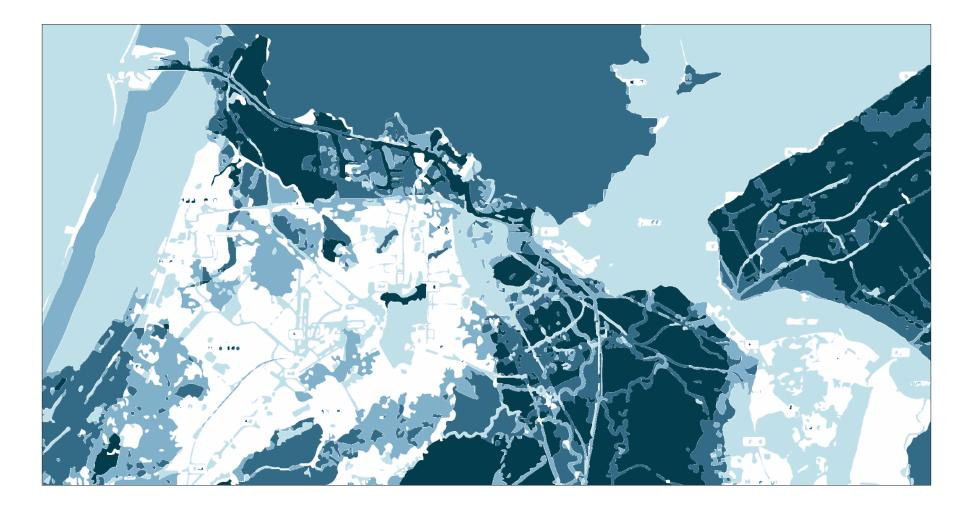
50

Difference in mg Cl/litre

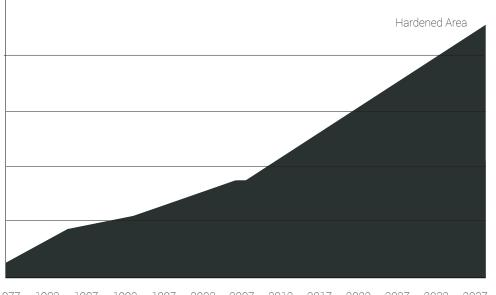




Environmental Perspective

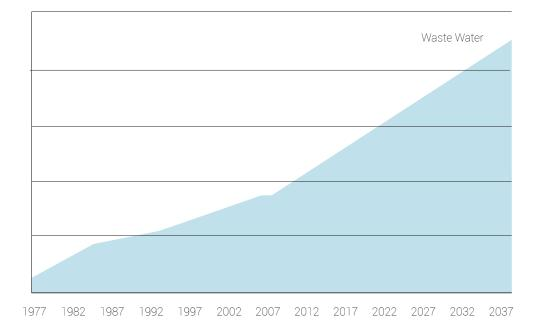


Environmental Perspective



1977 1982 1987 1992 1997 2002 2007 2012 2017 2022 2027 2032 2037

Environmental Perspective



Environmental Perspective

"Some of the major hydrological effects of urbanization are: (1) increased water demand, often exceeding the available natural resources; (2) increased wastewater, burdening rivers and lakes and endangering the ecology; (3) increased peak flow; (4) reduced infiltration and (5) reduced groundwater recharge, increased use of groundwater, and diminishing base flow of streams (Mukherjee, 2016)."

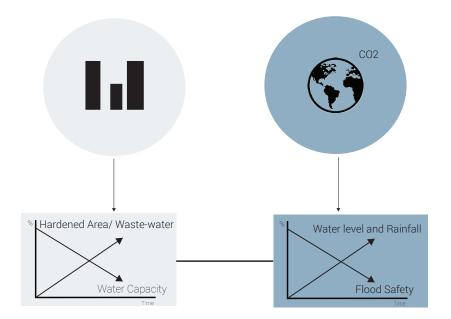


Summarised

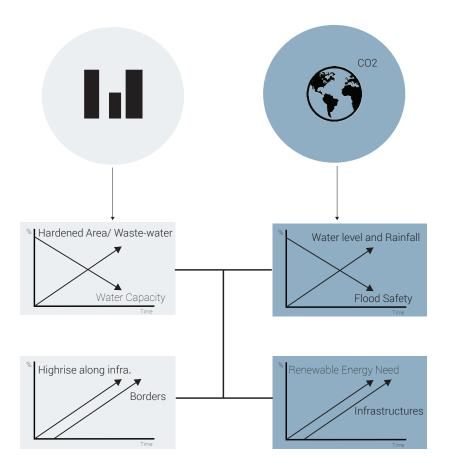
Problem Statement



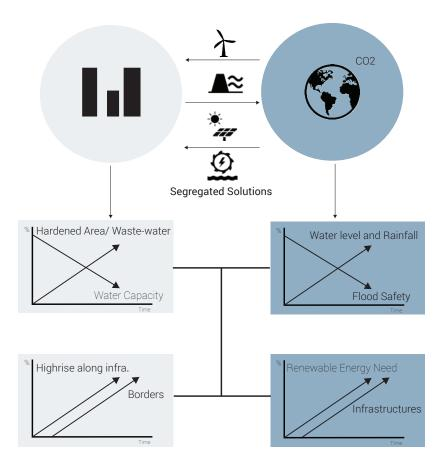




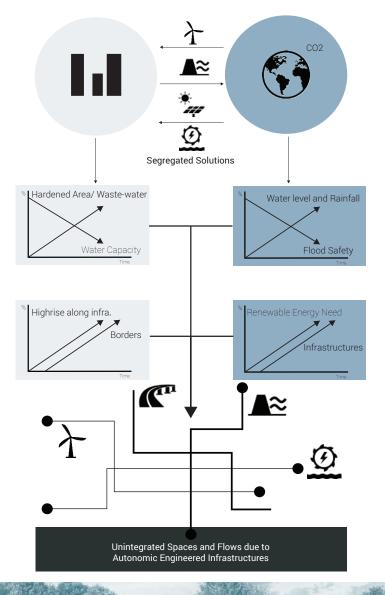












Problem Statement

trapolation

ource: Own E

I. Problem Statement

II. Hypothesis

III. Research Question

IV. Factual/Technological Research

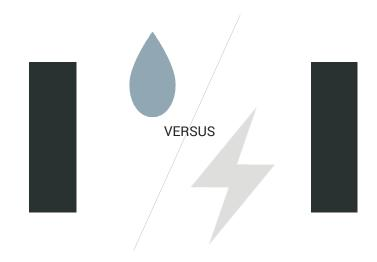
V. Spatial/Architectural Research

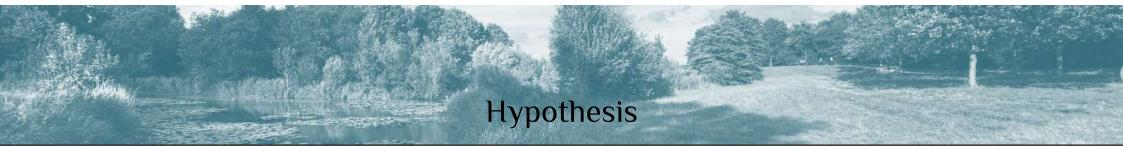
VI. Project Proposal

VII. Conclusion

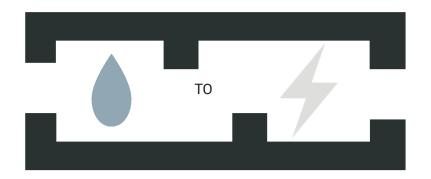
Content

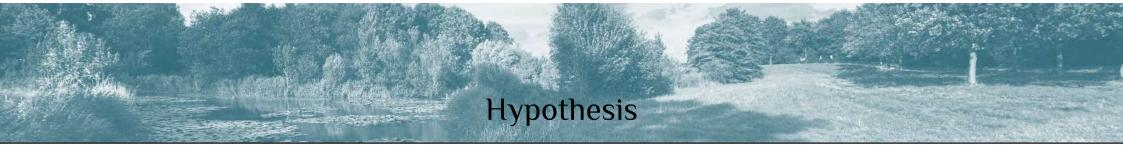
from; Reproducing & Losing



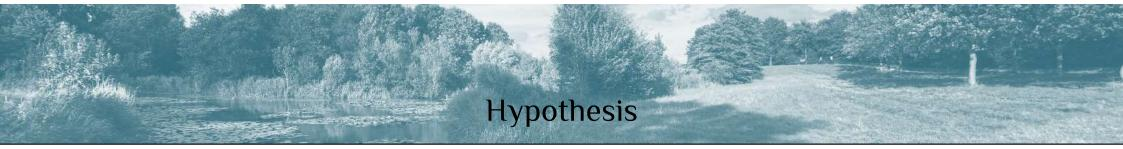


to; Capture & Store Integratively





"Bundling energy and water services can contribute to a future of reduced operating costs and safer, healthier buildings (Isaacson, Gudell, Miller, Wiese, Wilson. & Center of Neighbourhood Technology, 2014)".



I. Problem Statement

II. Hypothesis

III. Research Question

IV. Factual/Technological Research

V. Spatial/Architectural Research

VI. Project Proposal

VII. Conclusion

Content

How can integrative water storage contribute to an architectural energy system?



I. Problem Statement

II. Hypothesis

III. Research Question

IV. Factual/Technological Research

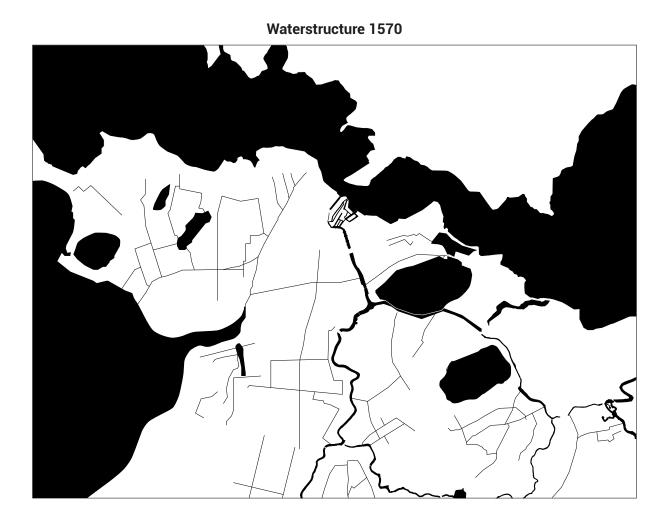
V. Spatial/Architectural Research

VI. Project Proposal

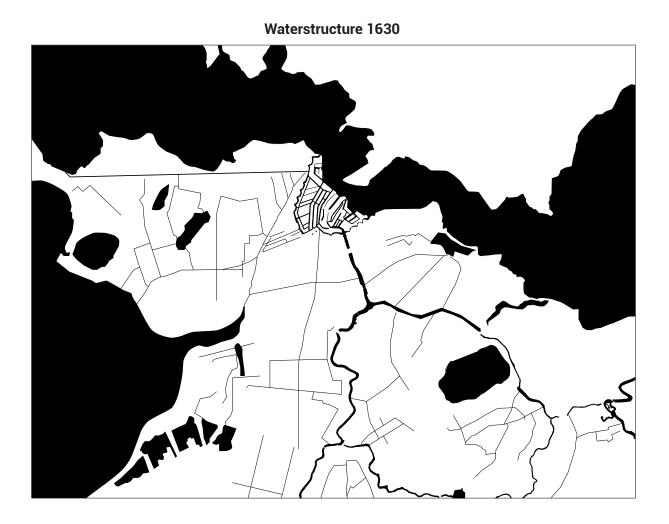
VII. Conclusion

1. Why is the current system un-integral?

The Integral Approach





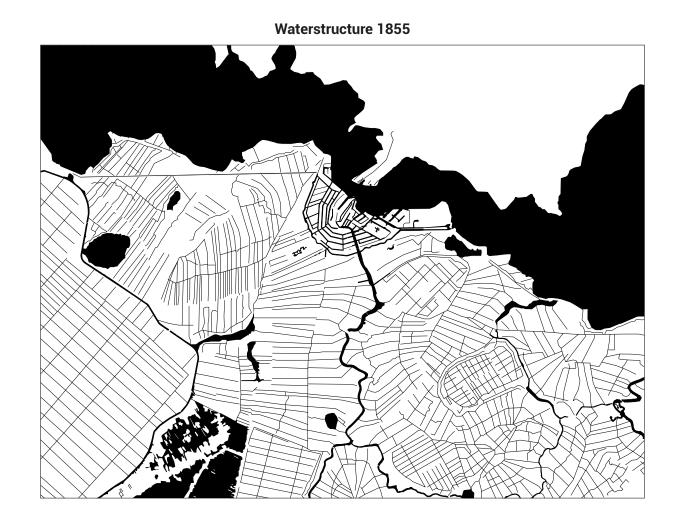




Steem engines





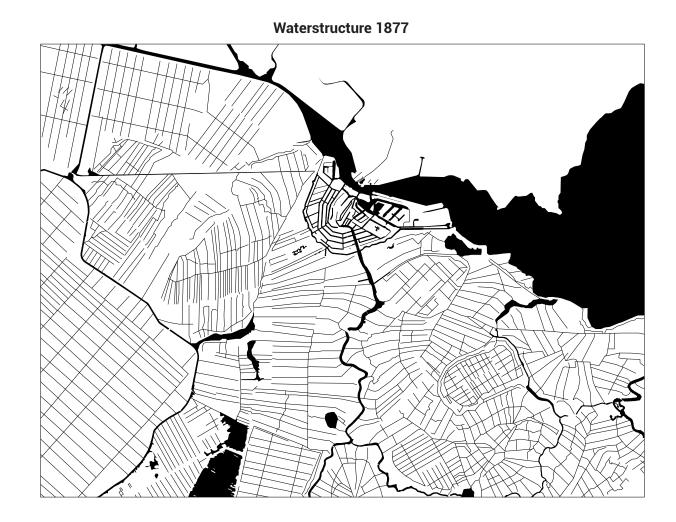


Source: topotijdreis, nt, n.d. The Historic Integral Approach

The Dam







Source topotijdreis nt.n.d. The Historic Integral Approach

Sewage System





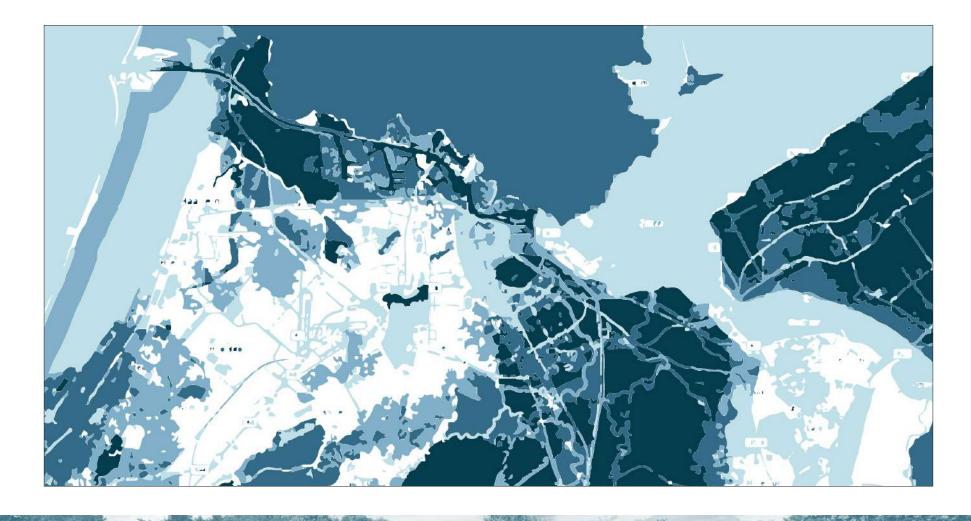
Waterstructure Now Creaters.

The Historic Integral Approach

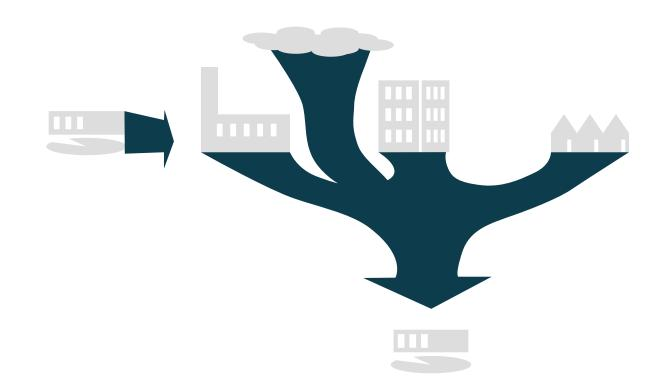
topotijdre

"The refinement of technology in the last decades of the twentieth century makes it possible not only to maintain that which is threatened, but also to **take in an increasingly vulnerable place in the game between water and land** (Hooimeijer, 2011)."



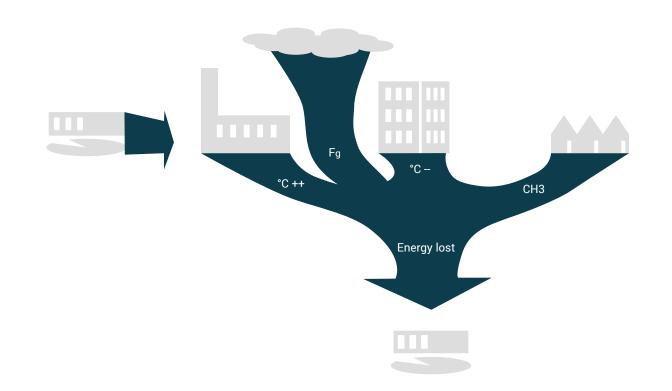


Lost integral Approach



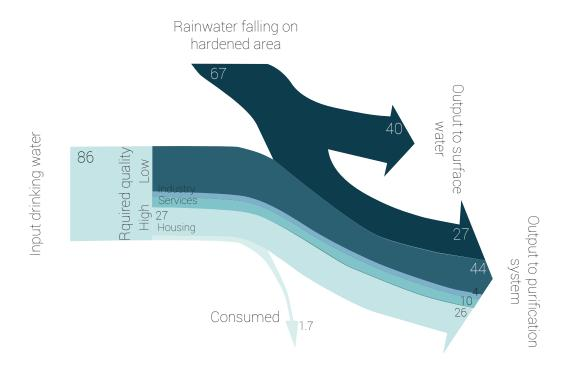


p 2 - 12/3/10/7a/11 7D-aMinaty at 1 1936/46



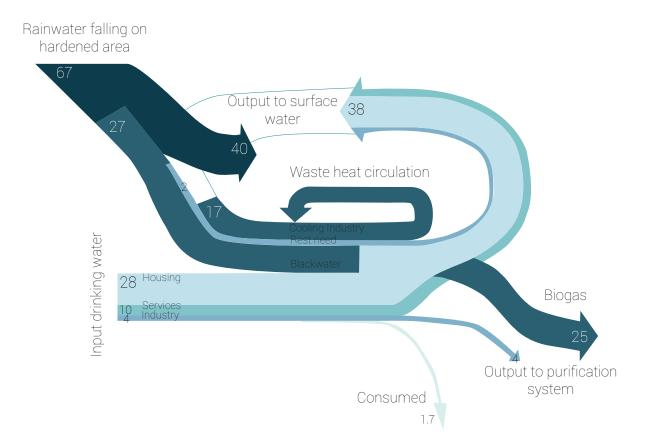


p 2 - 12/3/10/7a/11 7D-aMinety at 1 1936/46





Maximised Solutions





The Location

Site-Choice

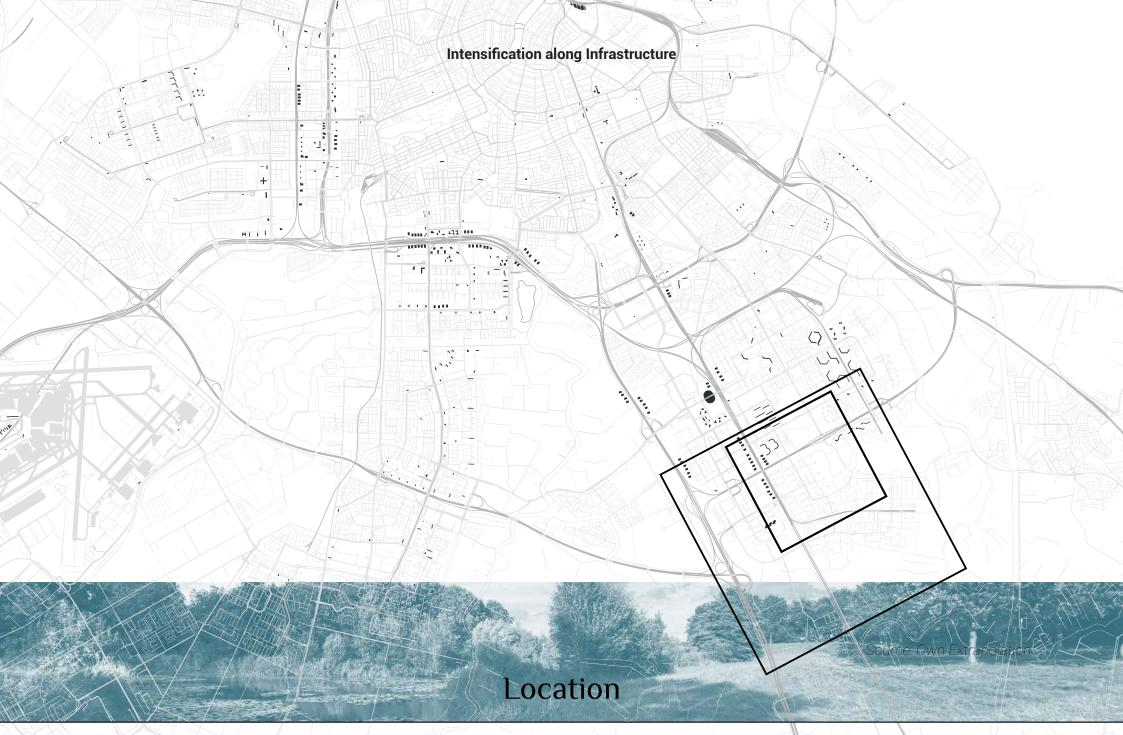
Studio Research

Floodnsk Amsterdam and Surroundings

-

Location

p 2 - 23/06/17- Maayan Daniel



Intensification along Infrastructure & Floodrisk

.....

-1 +

ні і

Location

Source: Own Extrapolation

p 2 - 23/06/17- Maayan Daniel

The Location

Factual Research

Studio Research

Current Availability of Salt Groundwater, 2018

Location

p 3 - 06/07/18- Maayan Daniel



Location

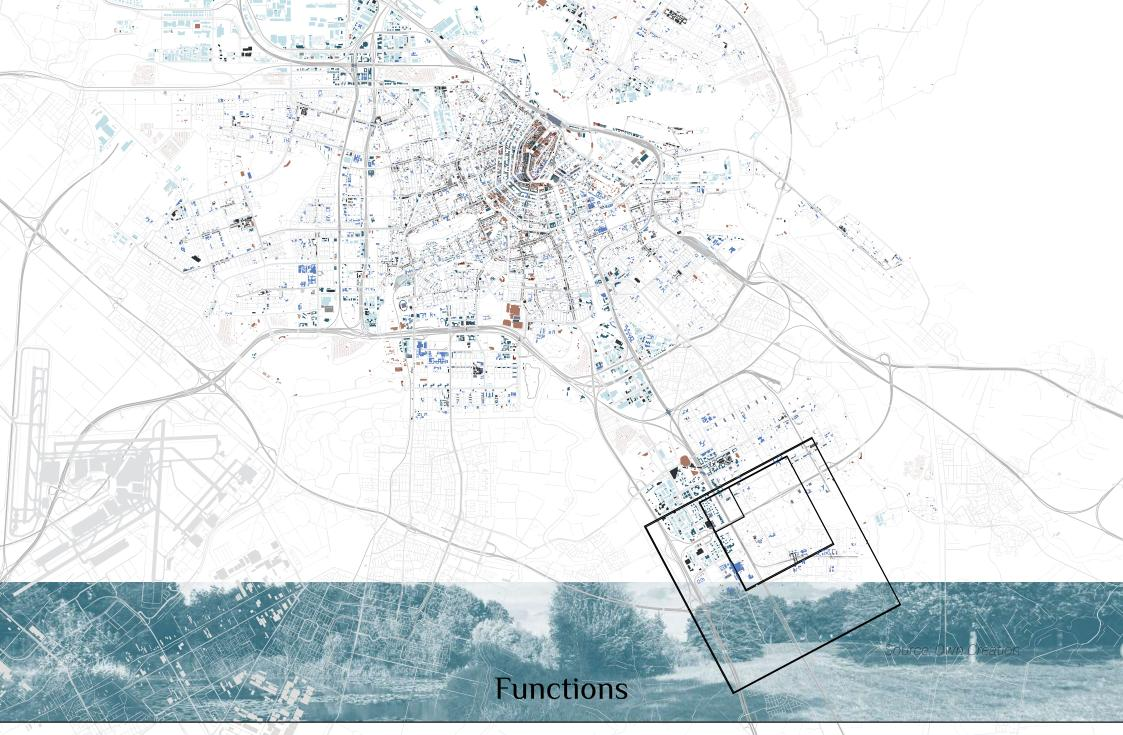
p 3 - 06/07/18- Maayan Daniel



The Location

Further Analyses

Studio Research



Functions

p 5 - Maayan Daniel - 4198646

6

Housing Bijlmer

Ĩ.

ŗ,



The Location







Building-heights

-

1. A

H

Water Structure

10

HI I

2 Store

Γ.

Der

12

D

6





The Location



5000 new dwellings in Amstel III




Social Demographics

Inhabitants of Amsterdam South East









I. Problem Statement

II. Hypothesis

III. Research Question

IV. Factual/Technological Research

V. Spatial/Architectural Research


VI. Project Proposal

VII. Conclusion

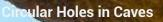
Content

Typology Study


Natural (Water) References







Natural References



Typology Study

Dutch Cultural (Water) References

Cultural References




Cultural References

Typology Study

Foreign Cultural (Water) References









Cultural References

Typology Study

Architectural (Water) References












Architectural References





Architectural References

I. Problem Statement

II. Hypothesis

III. Research Question

IV. Factual/Technological Research

V. Spatial/Architectural Research

Vl. Project Proposal

VII. Conclusion


Content

How can integrative water storage contribute to an architectural energy system?

Conceptual Framework

Concept City-Scale

Conceptual Framework



Concept City-Scale




\odot

















Concept City-Scale




Concept City-Scale




Concept City-Scale



Concept City-Scale



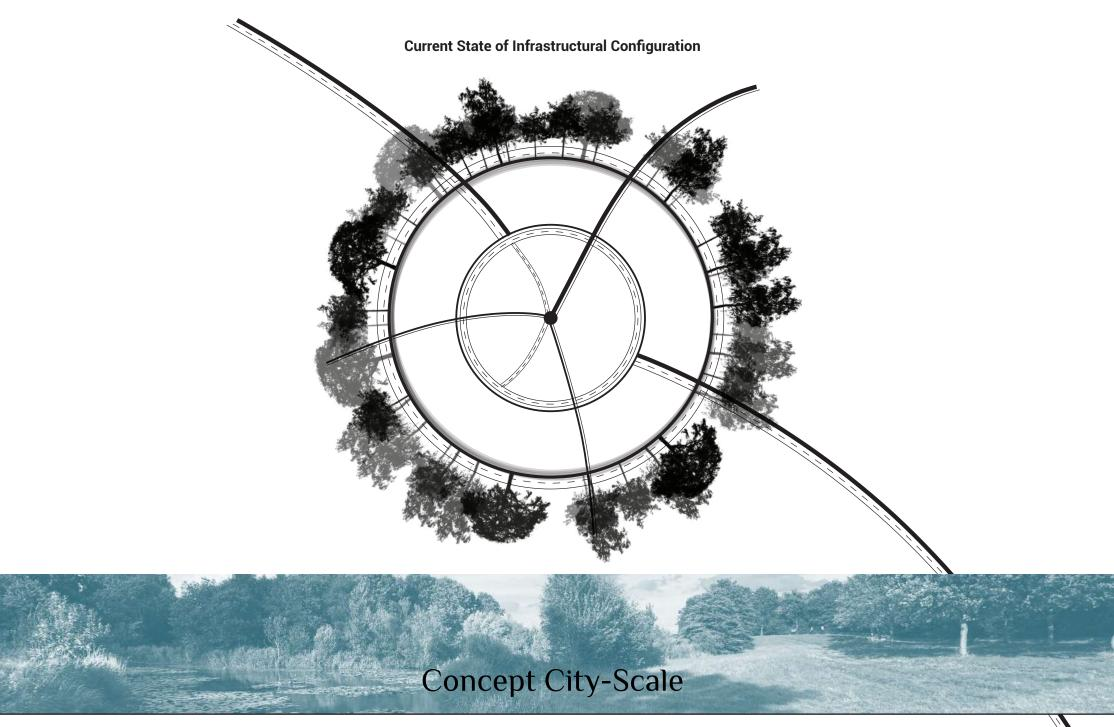
Concept City-Scale

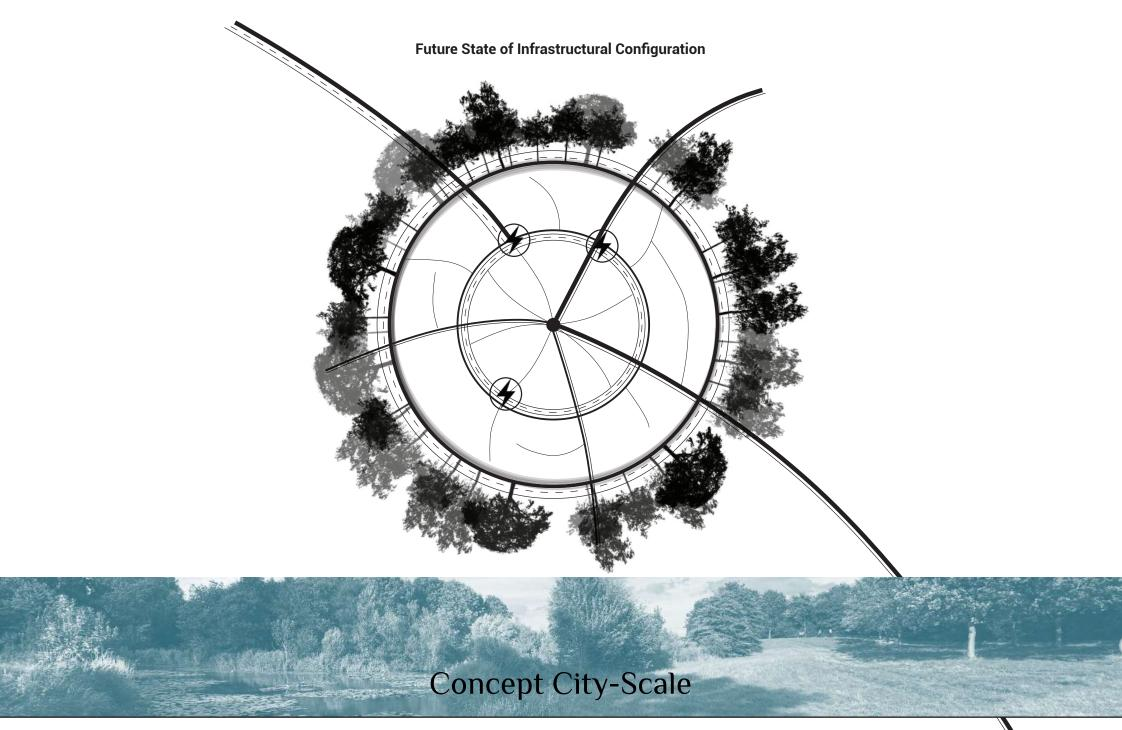


Concept City-Scale

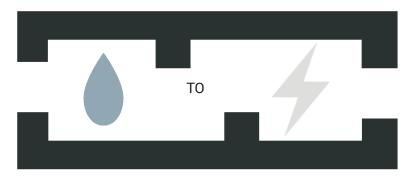


Concept City-Scale





The Water Bat-





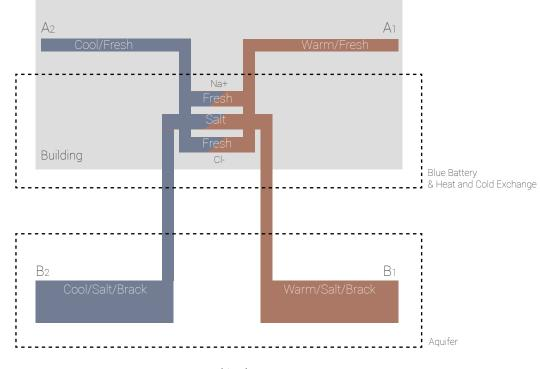


Concept Technical Level

Conceptual Framework

Blue Battery

Charging: Fresh water becomes positive or negative loaded and Salt water becomes Brack **Discharging**: Brack water becomes Salt by using the electricity to regenerate the salt from the Na+ and Cl- ions.

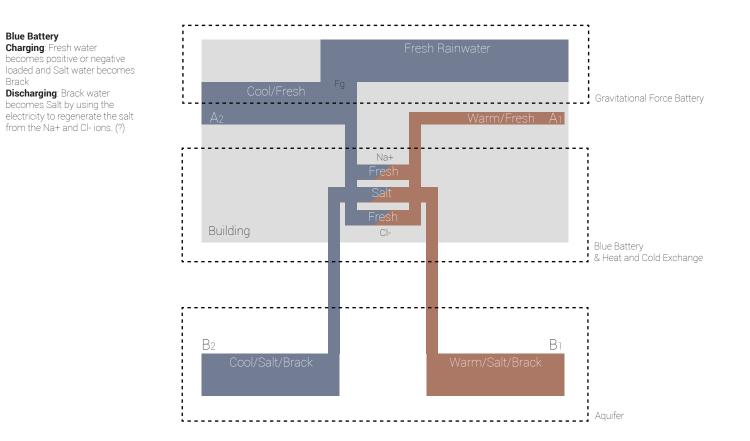


A1=A2 [Litres] B1=B2 [Litres]



Gravitational Force Battery

Charging: Water is pumped upwards Discharging: Energy of water falling down is transferred into electricity. Section of Water/Energy Exchange principal 2





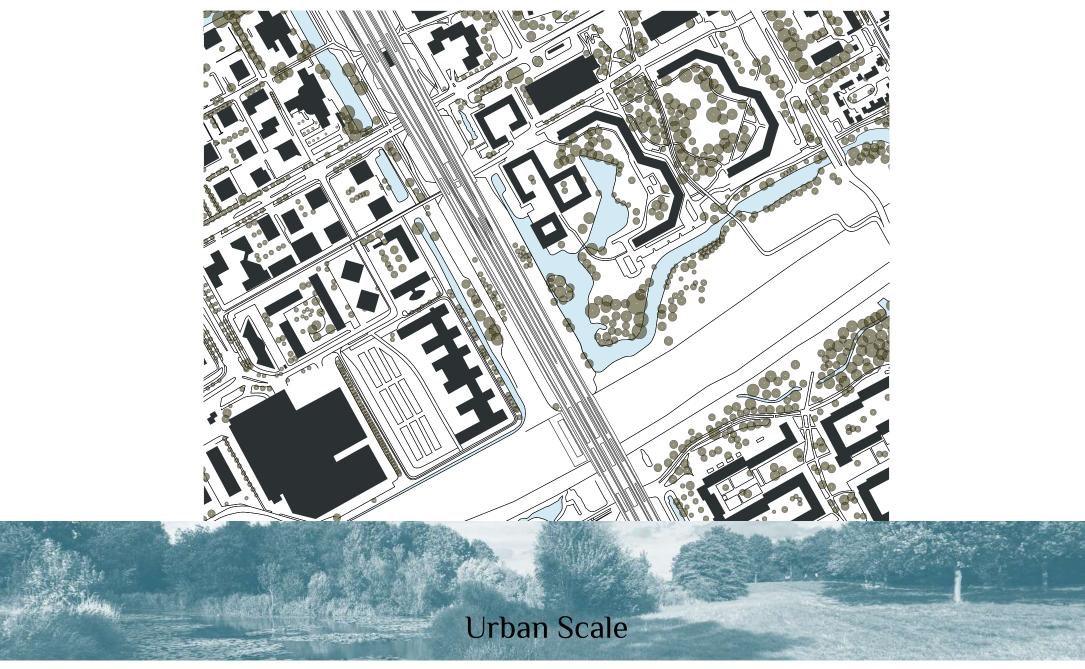
50 percent of Amsterdam will be provided with short-term storage with falling water and when provided at the site with salt-waterbatteries every buildings energy demand will be covered on longterm energy storage. Hence this building provides long term energy storage for it's surroundings.



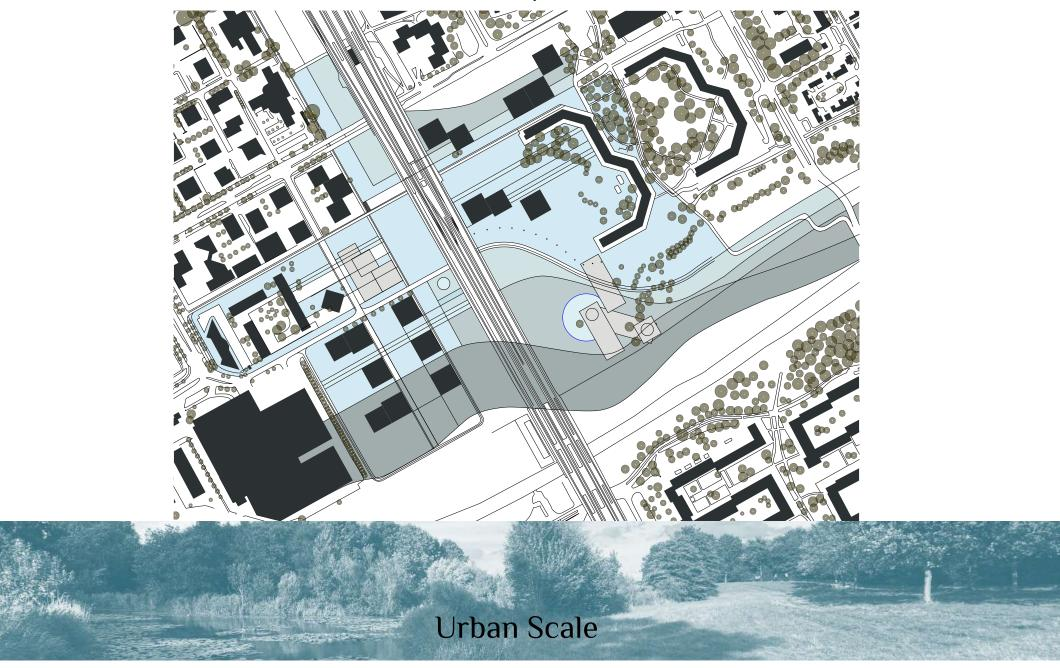
Masterplan

The Design Proposal

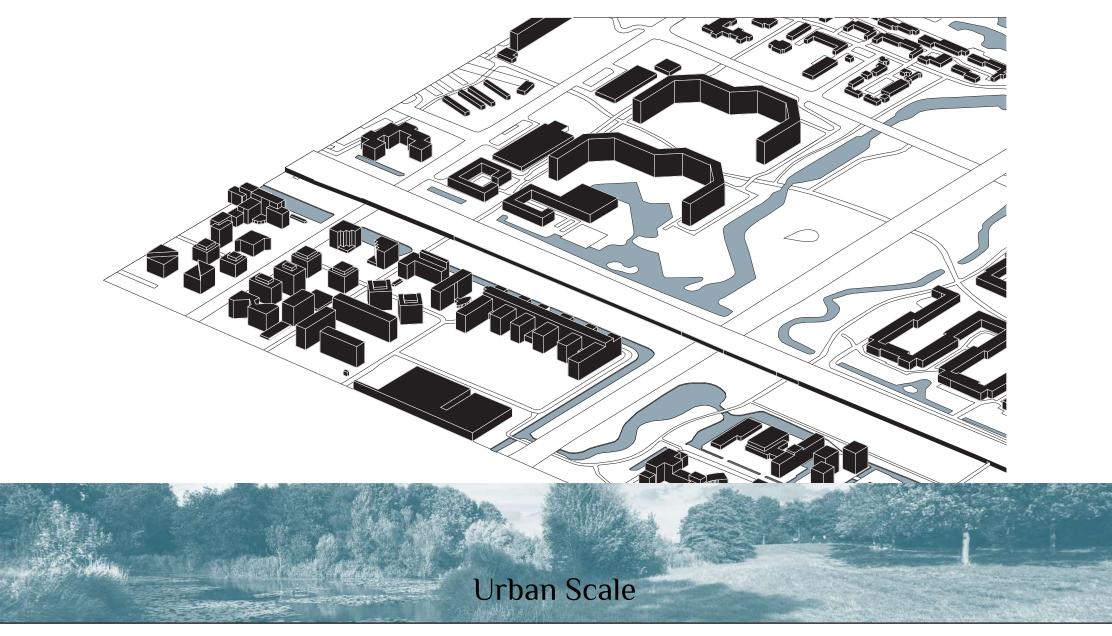
Current Situation



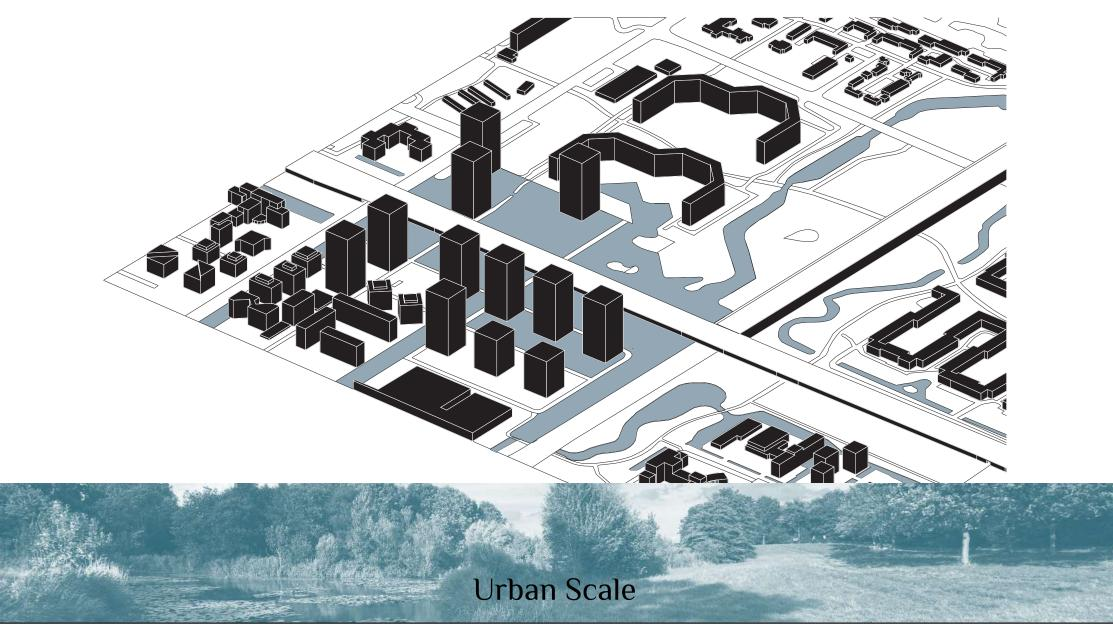
Future Proposal




Current Situation




Future Scenario

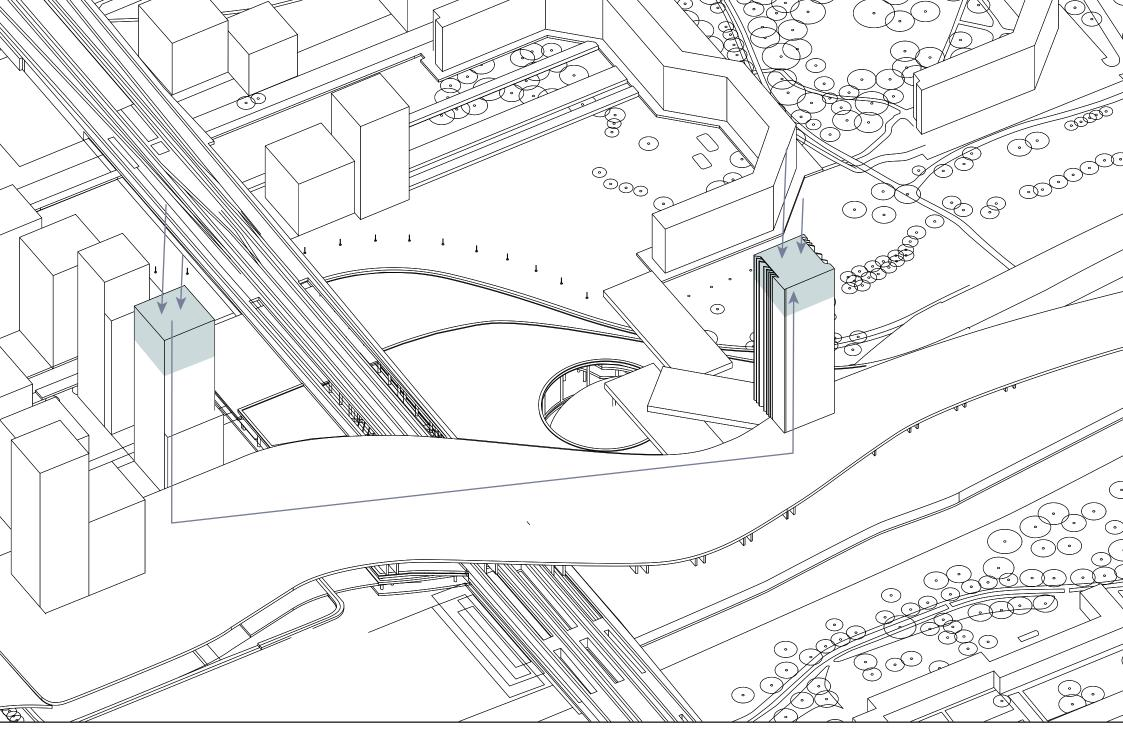




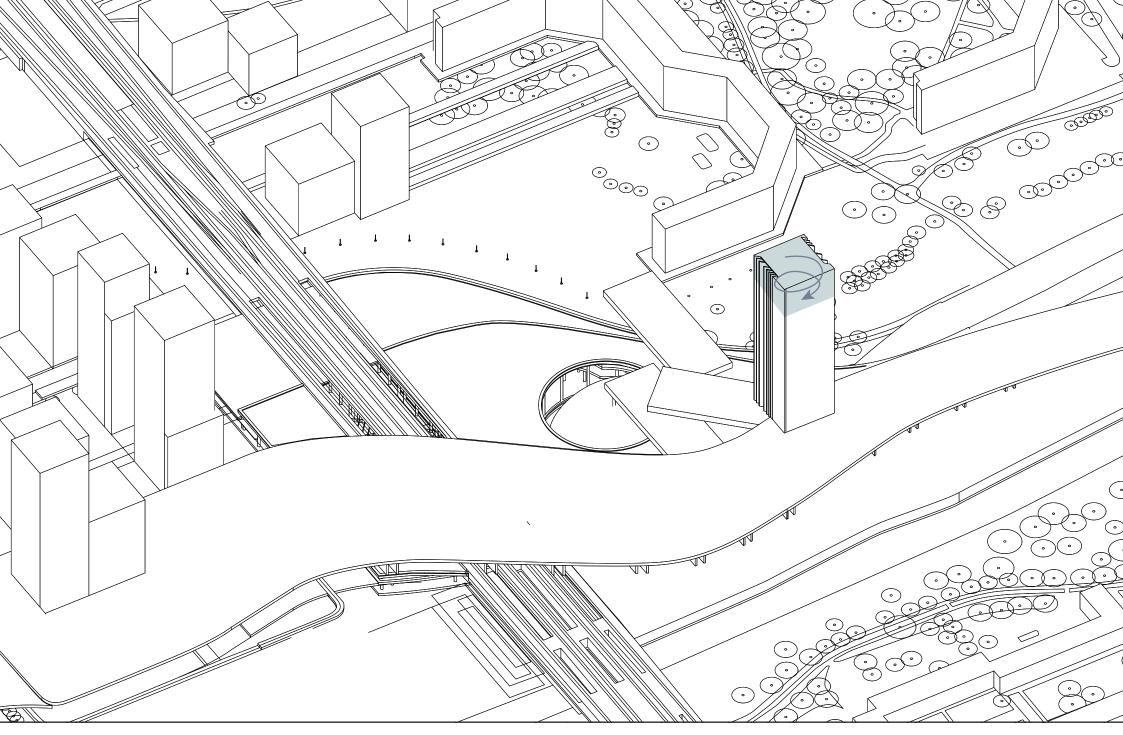
The Watercascade-Routing

The Design Proposal

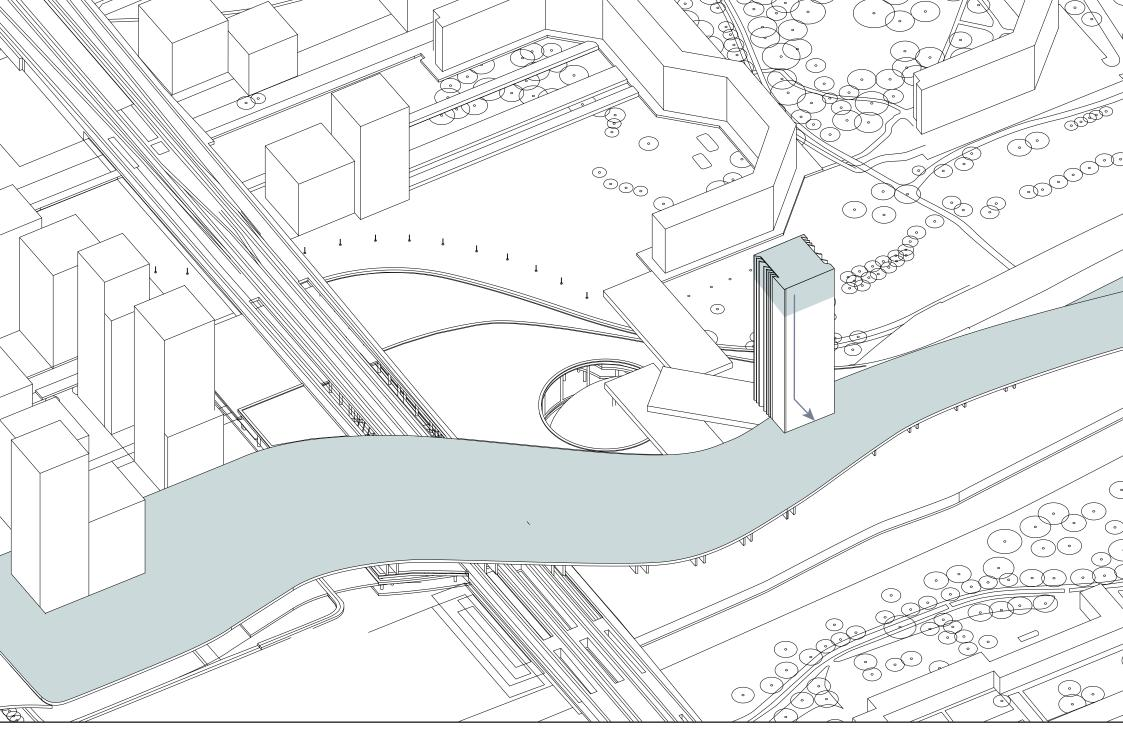




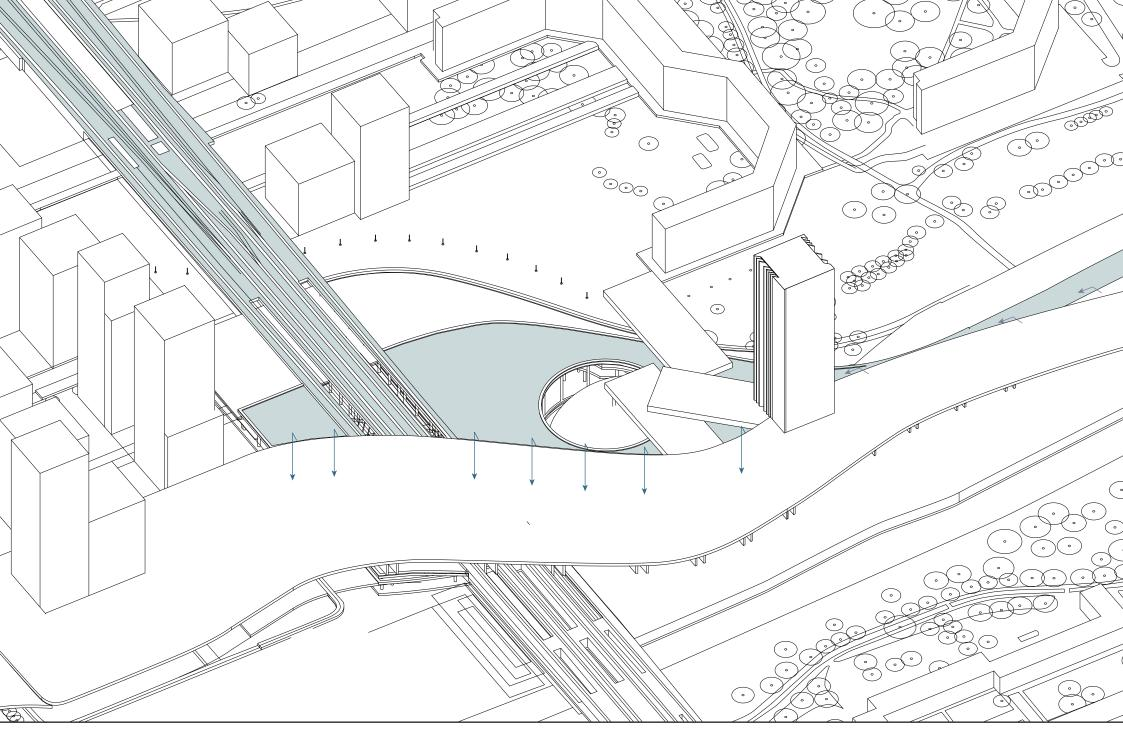
p 5 - Maayan Daniel - 4198646



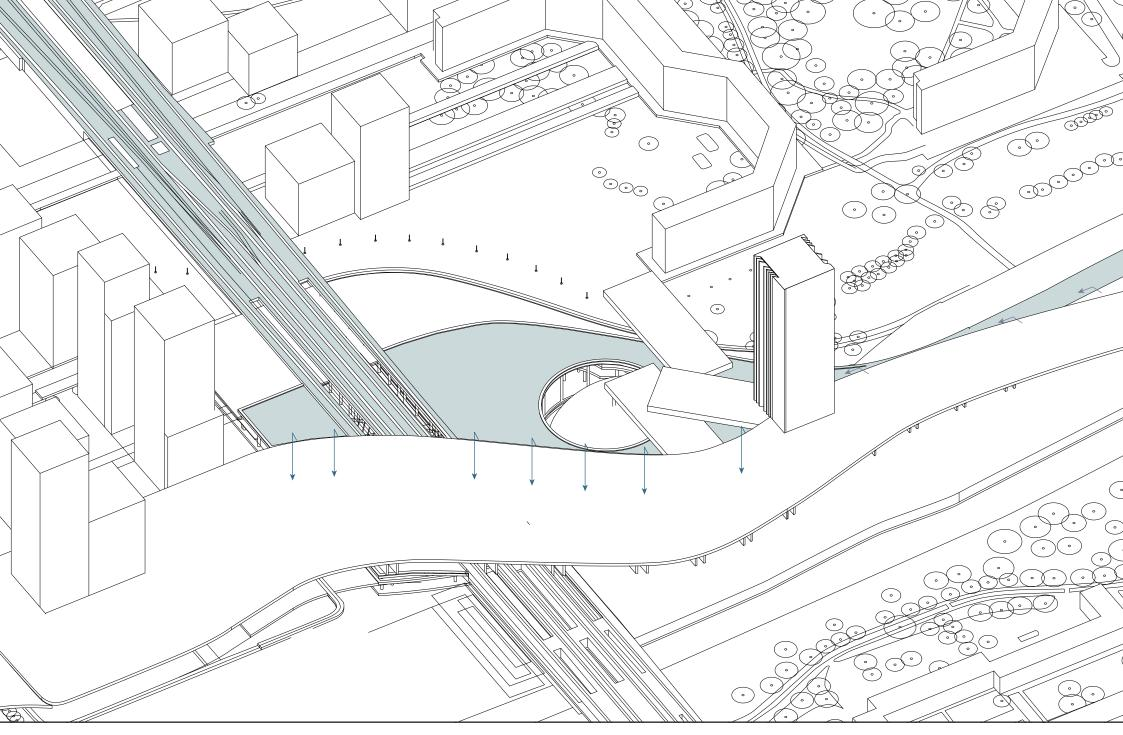
p 5 - Maayan Daniel - 4198646



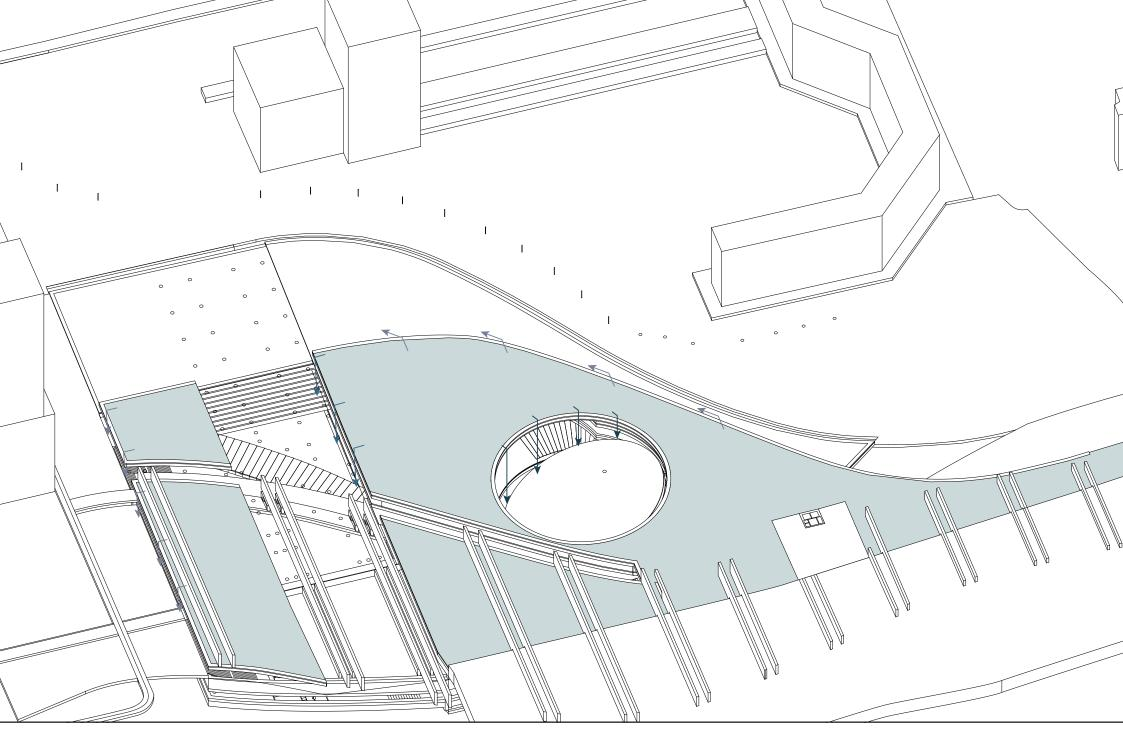
p 5 - Maayan Daniel - 4198646

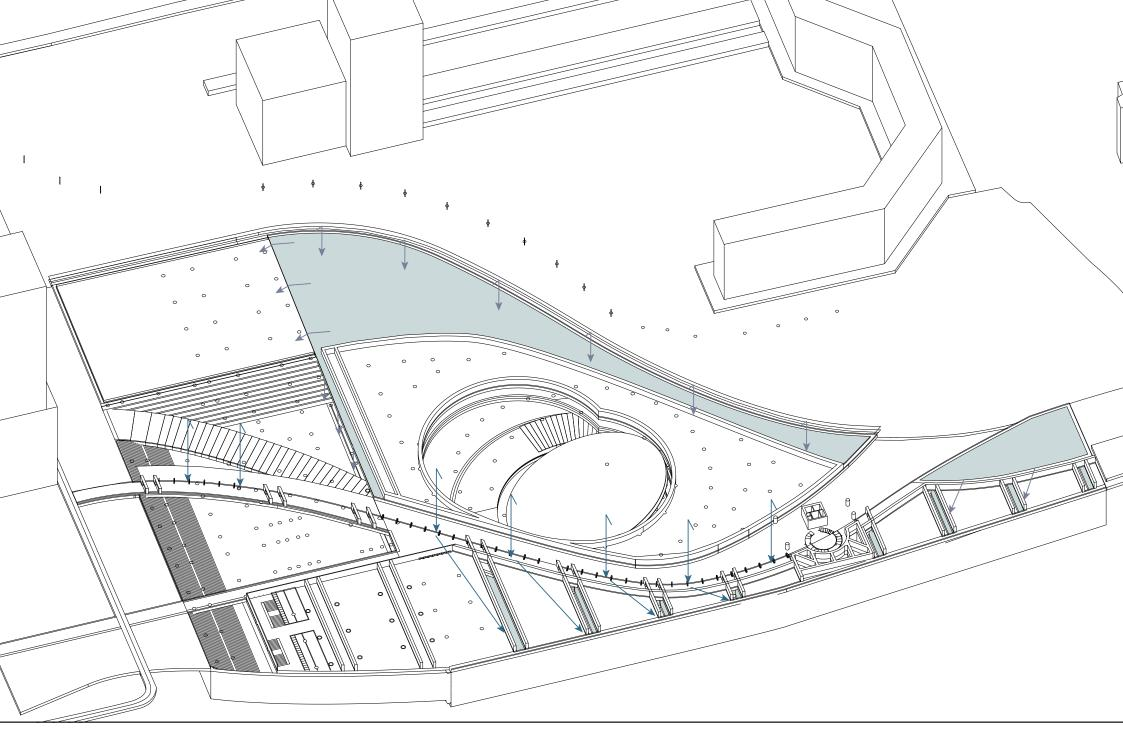


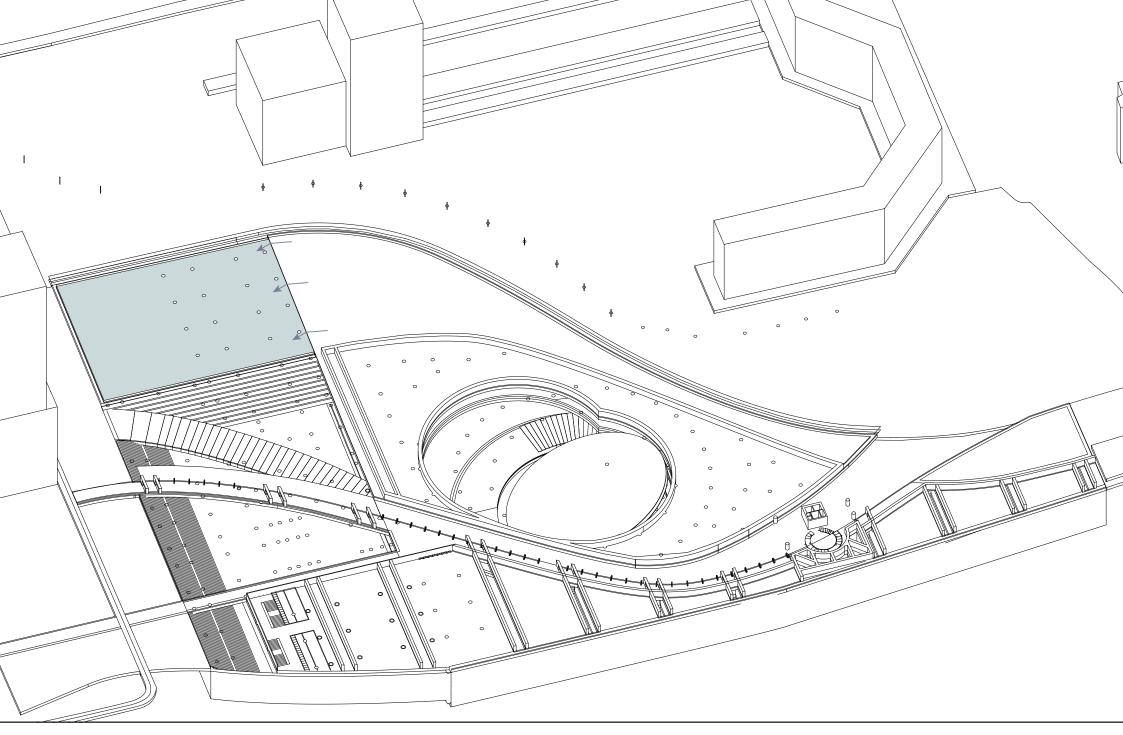
p 5 - Maayan Daniel - 4198646

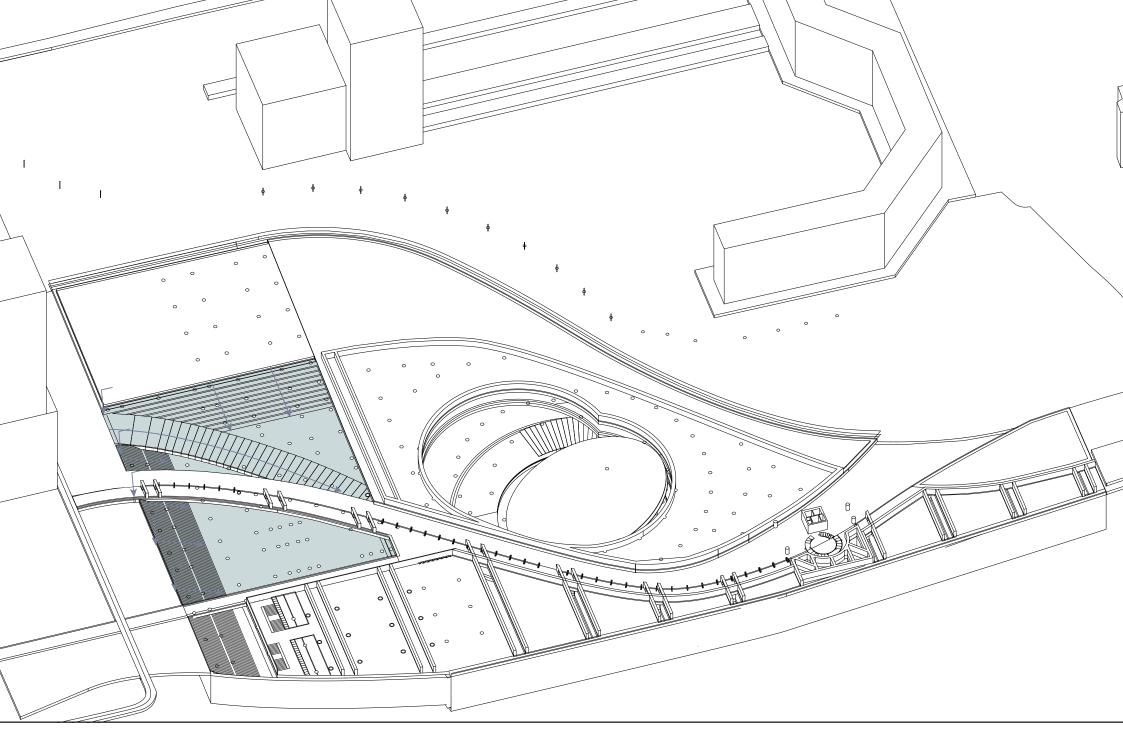


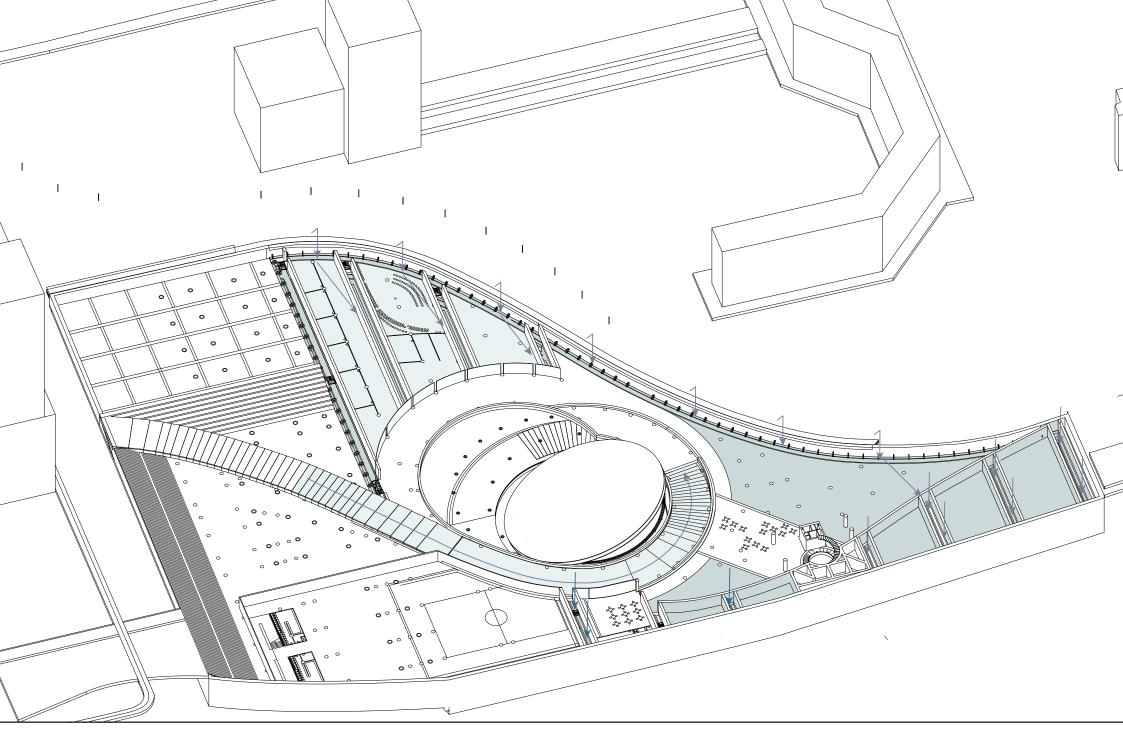
p 5 - Maayan Daniel - 4198646

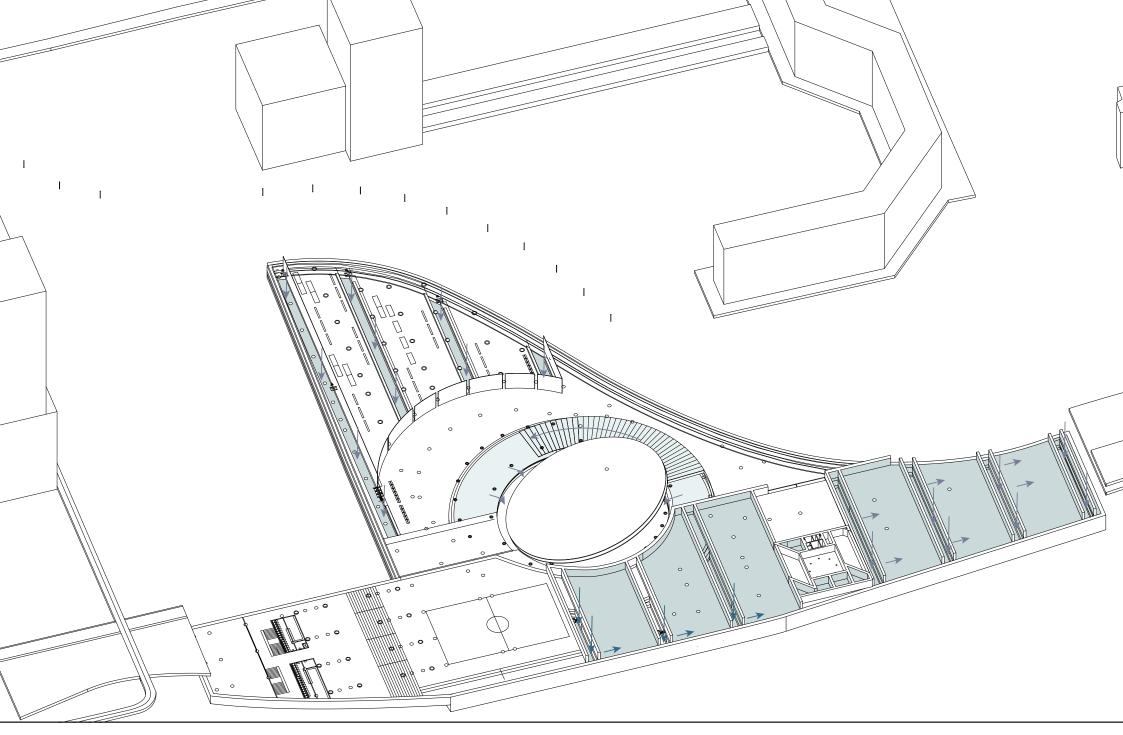


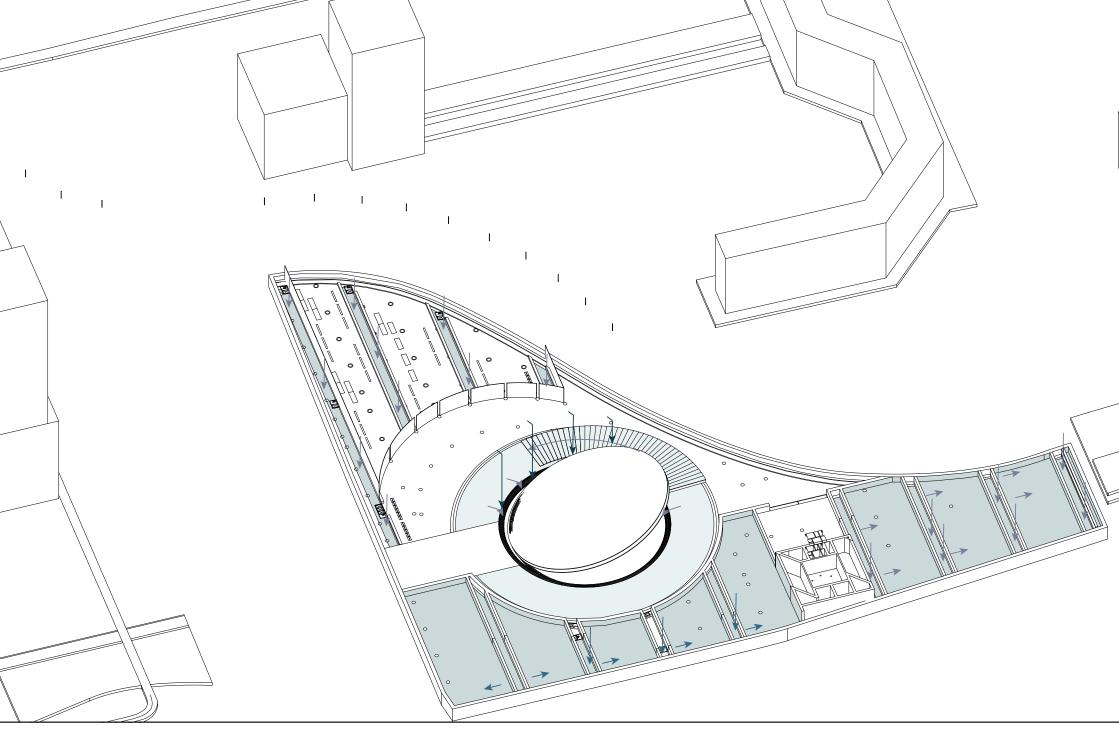


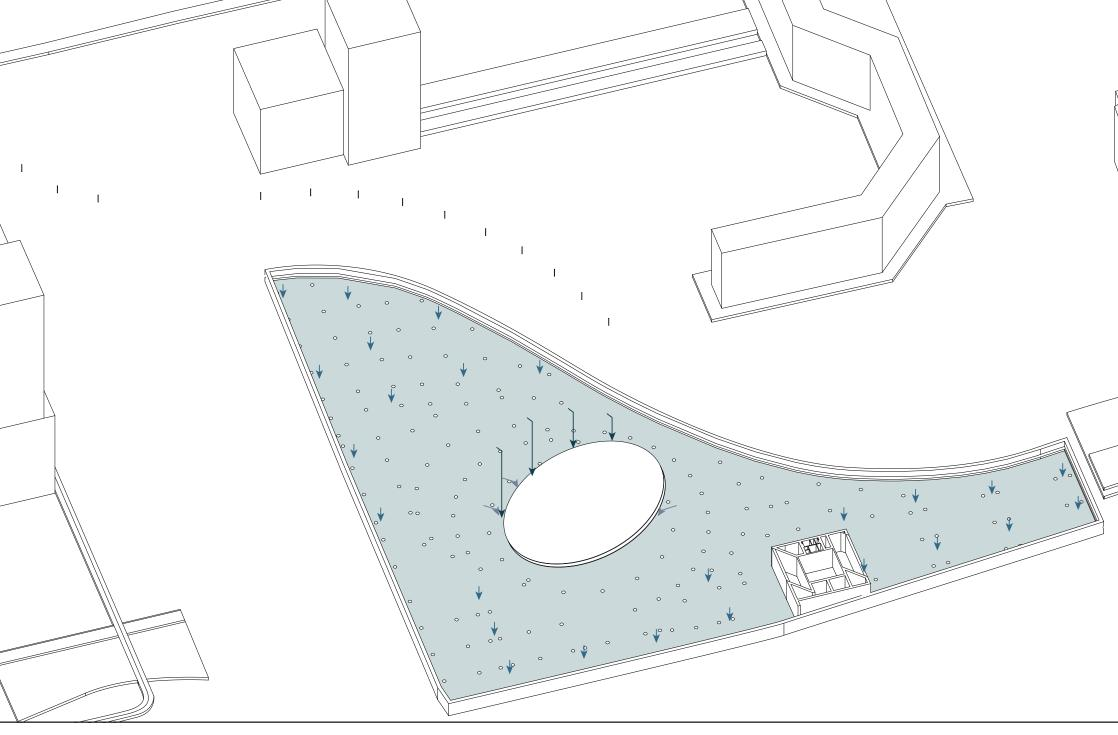


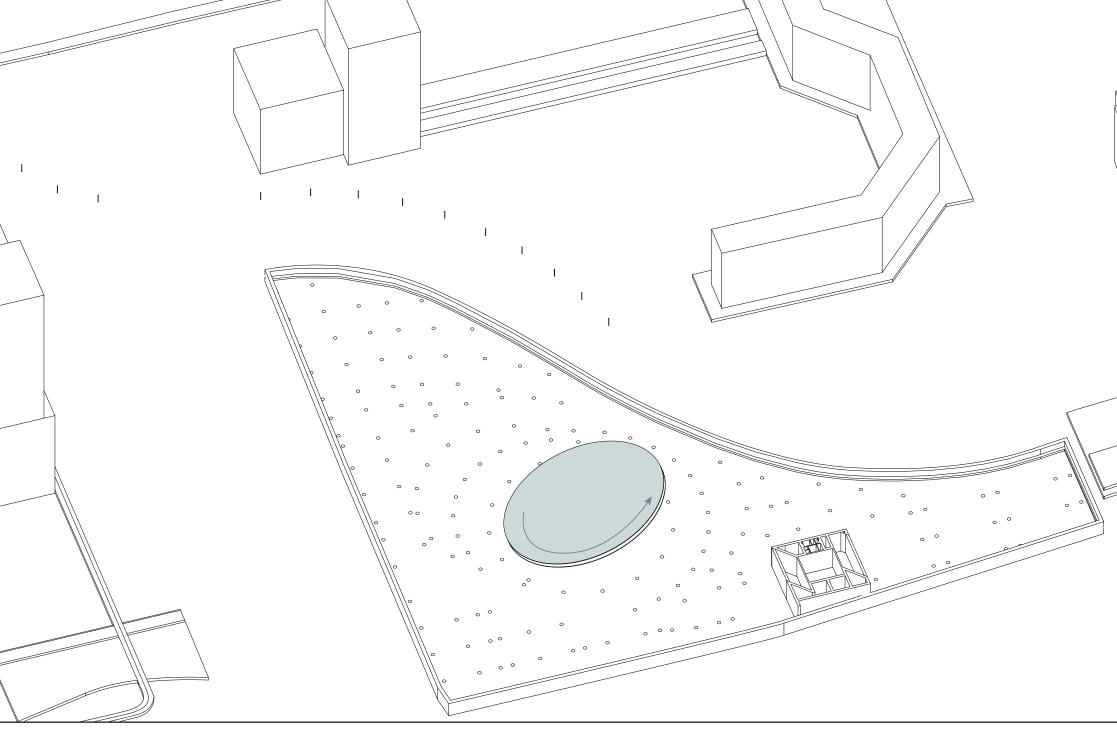


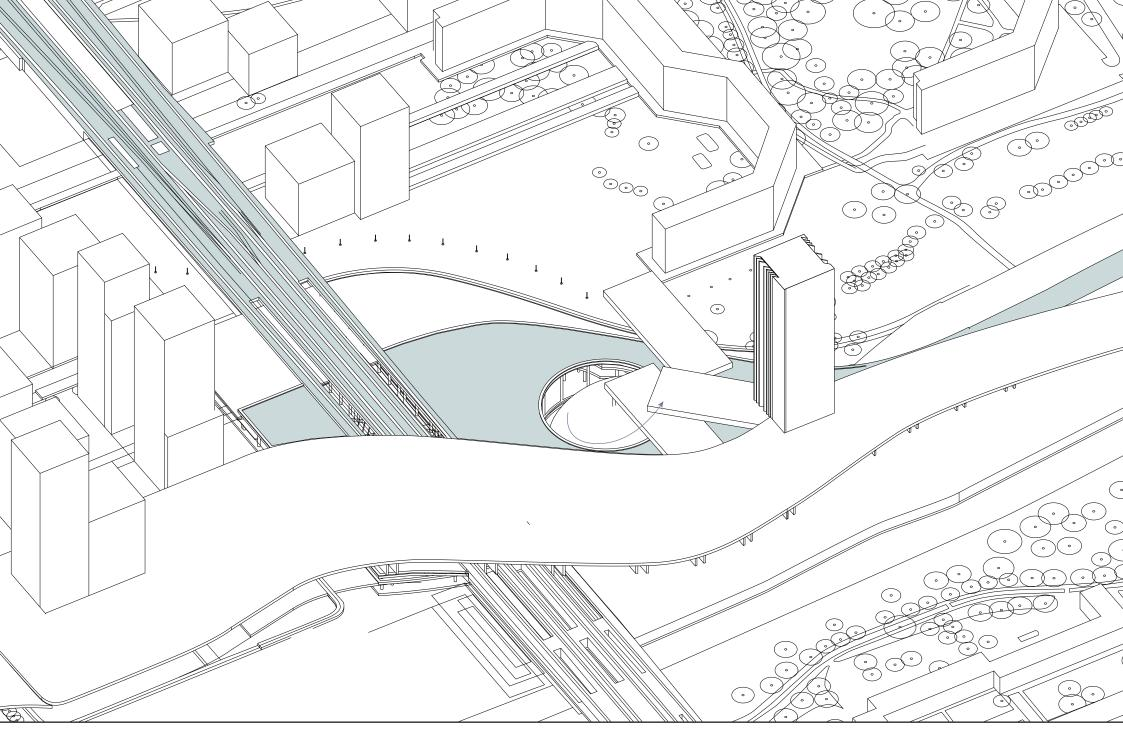












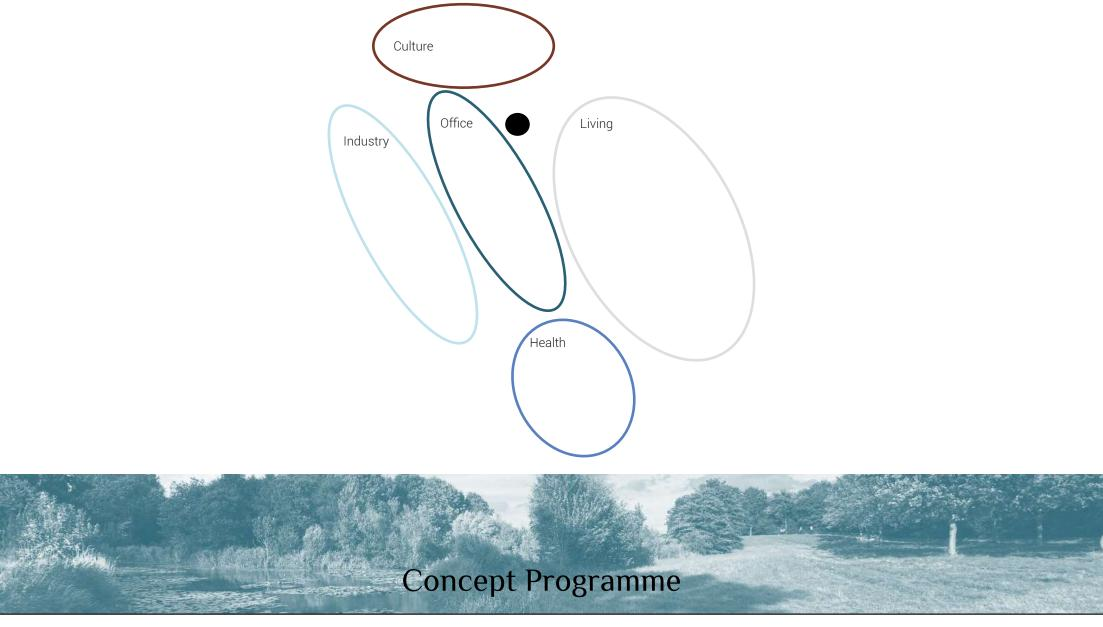
p 5 - Maayan Daniel - 4198646



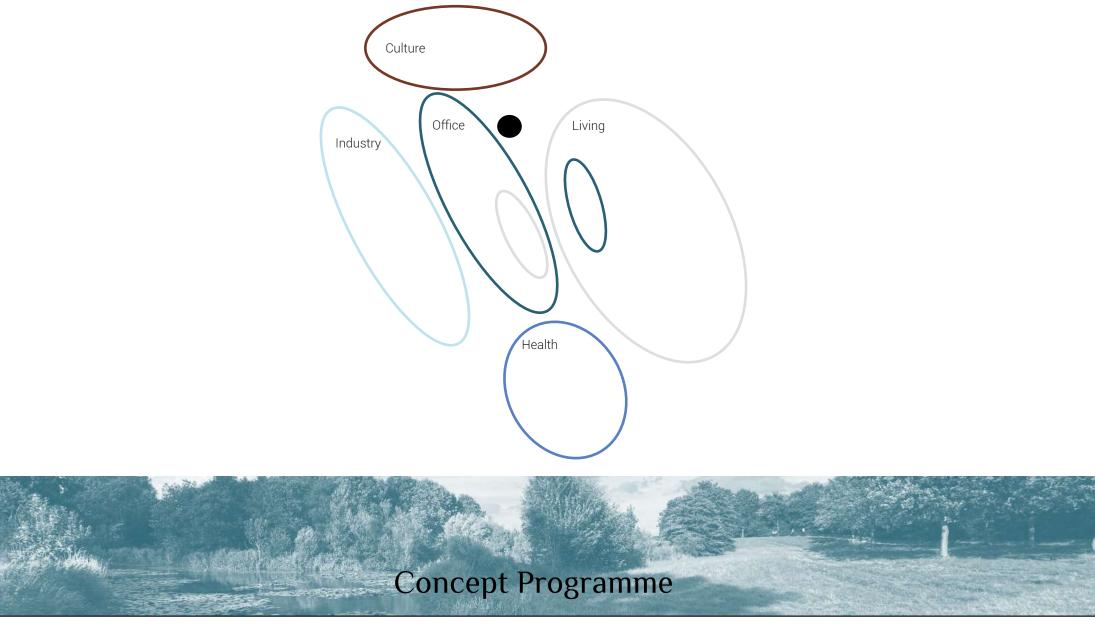
Program

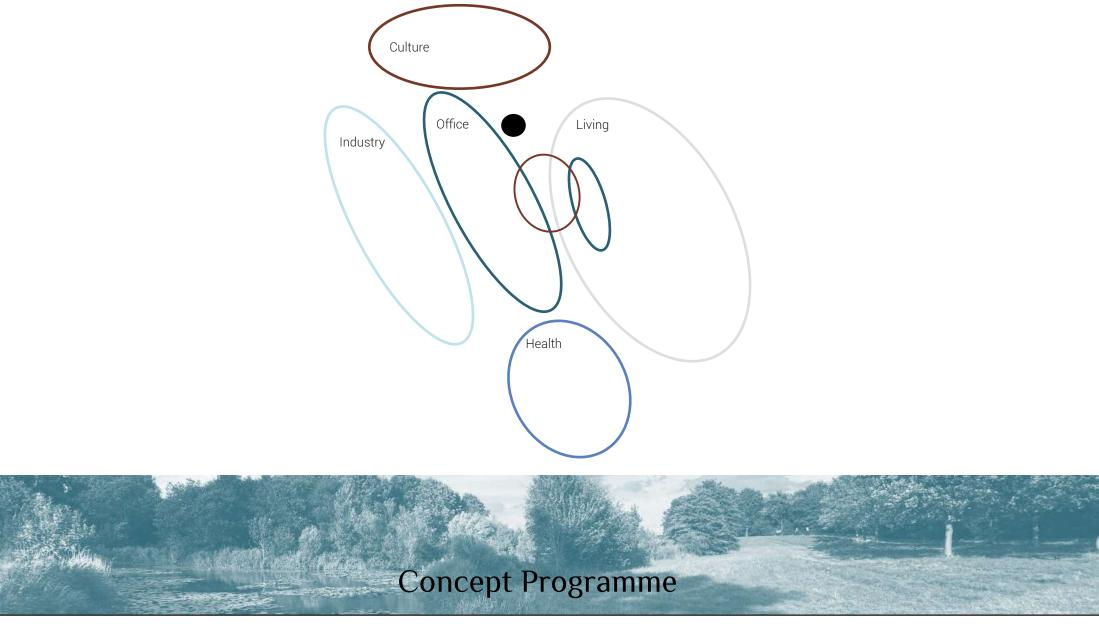
The Design Proposal

Current Clusters

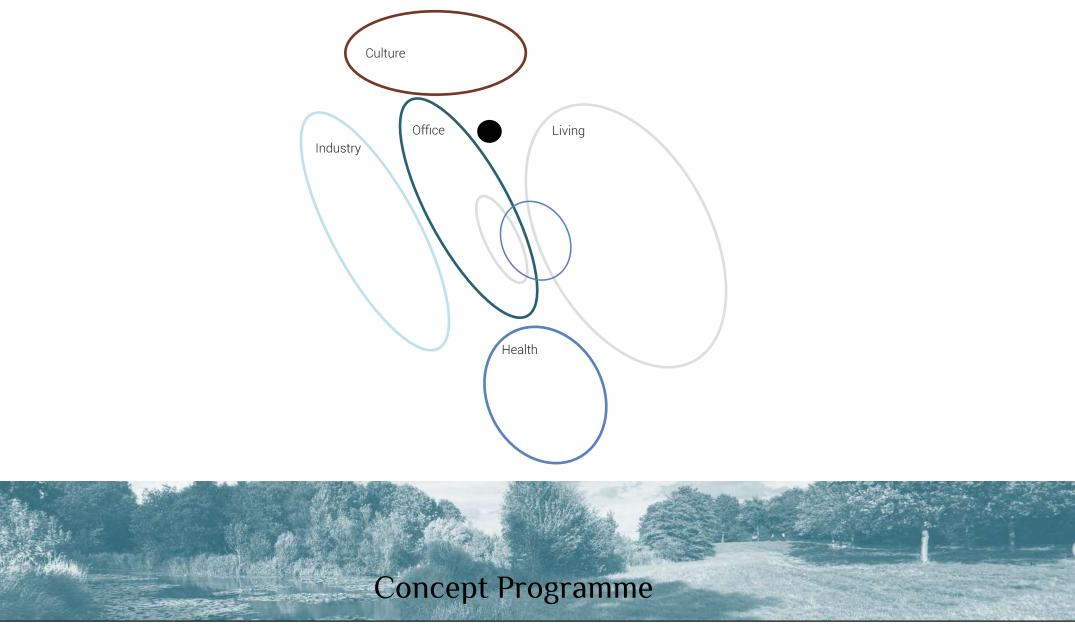


Proposed Intermingling

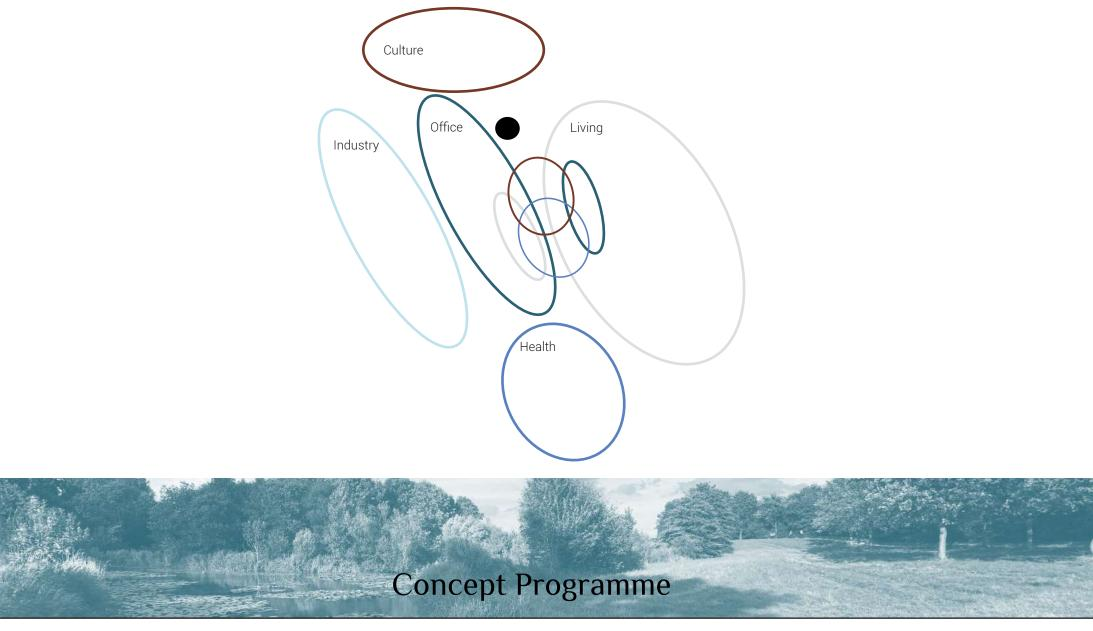


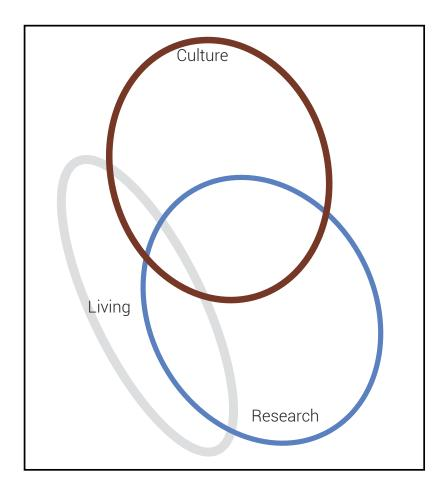


Drawing Office people to Health and Research Bufferzone

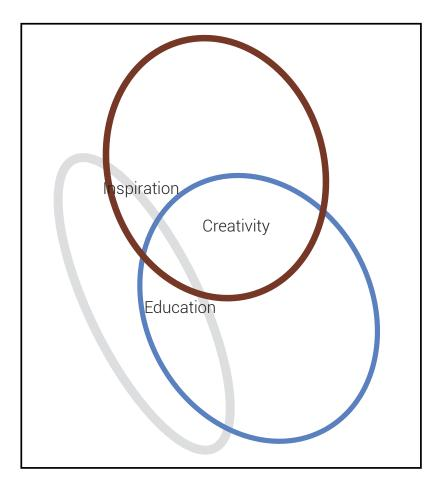


Proposed Intermingling

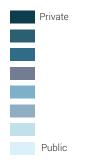




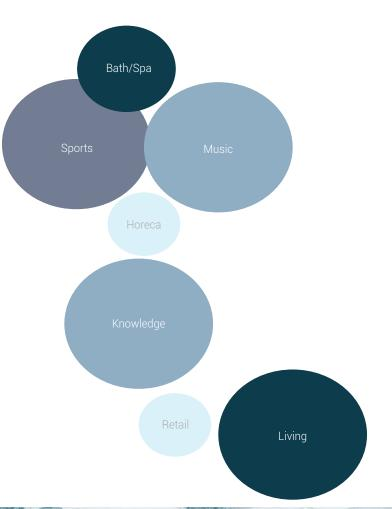









relationship diagram private vs public distribution




Concept Programme

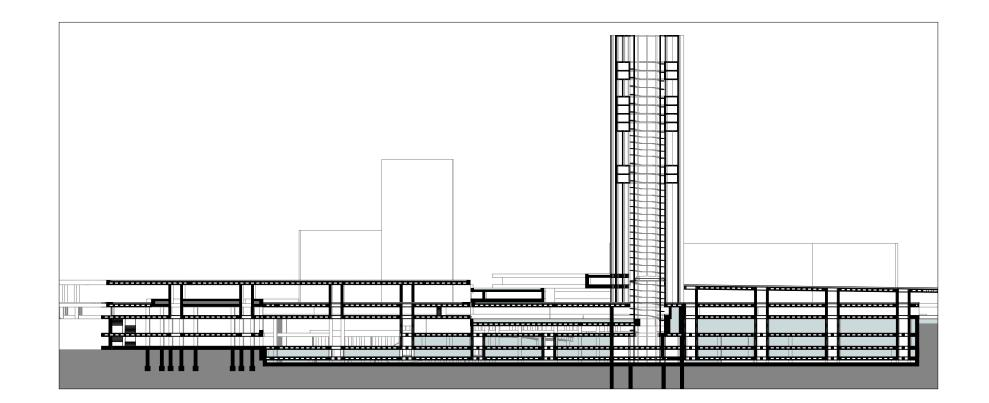


Plans & Routing

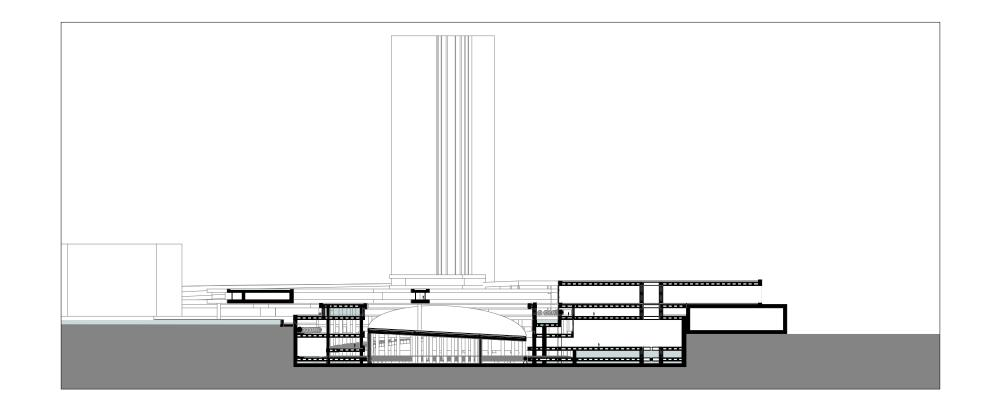
Plan





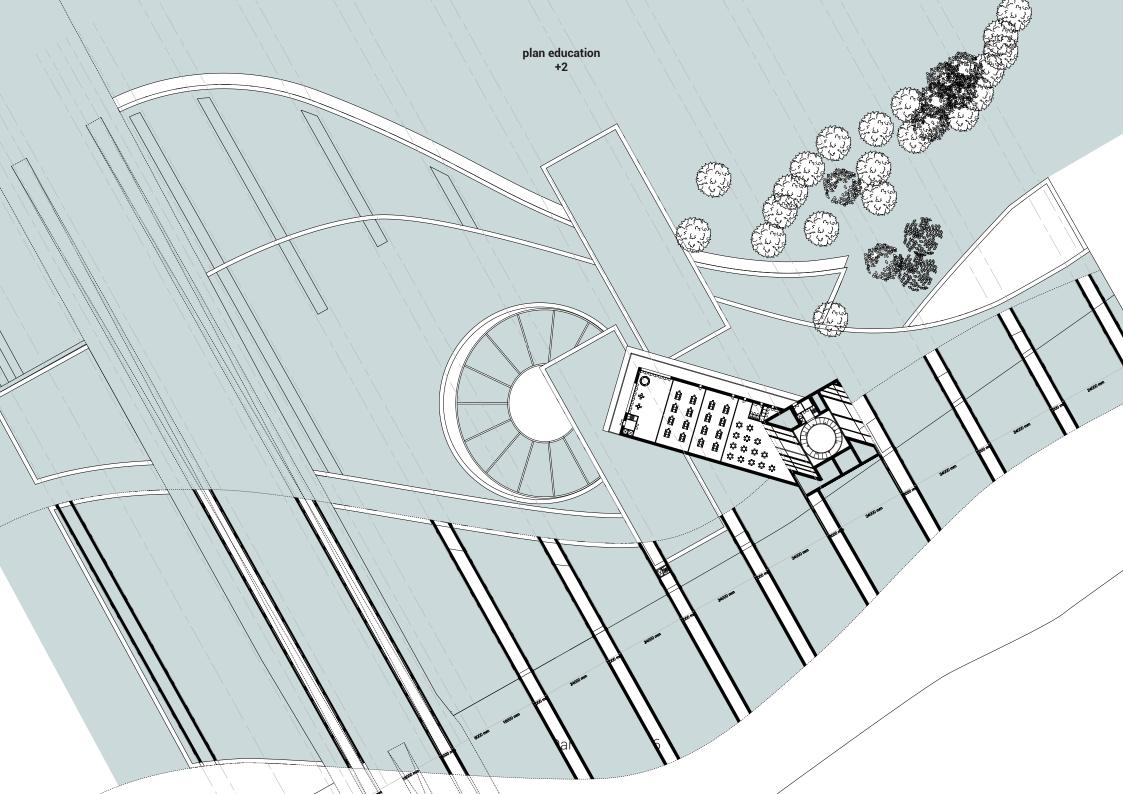


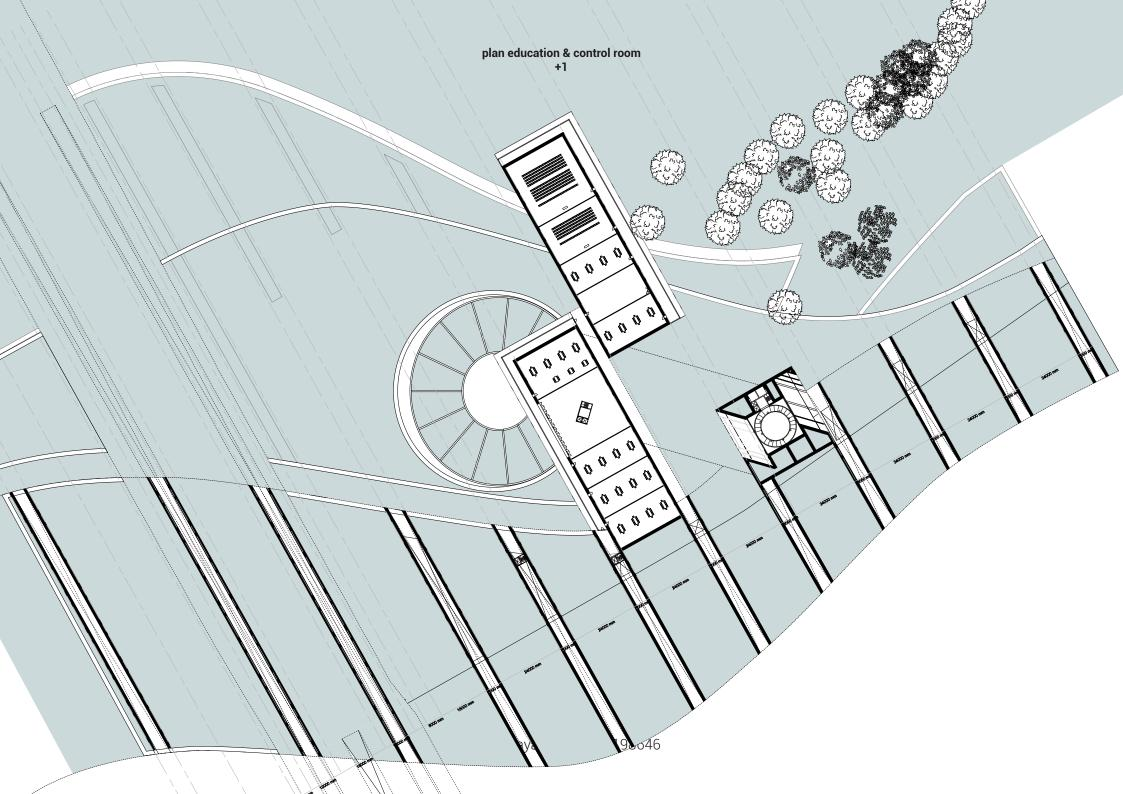





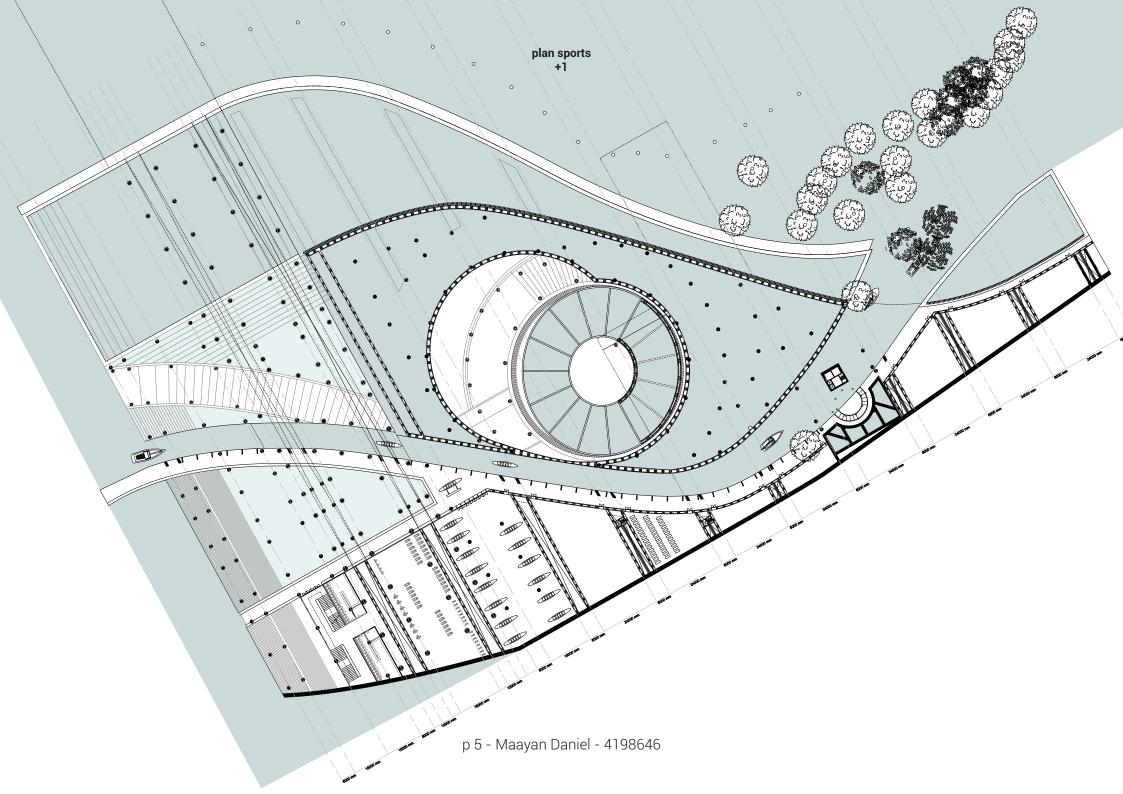










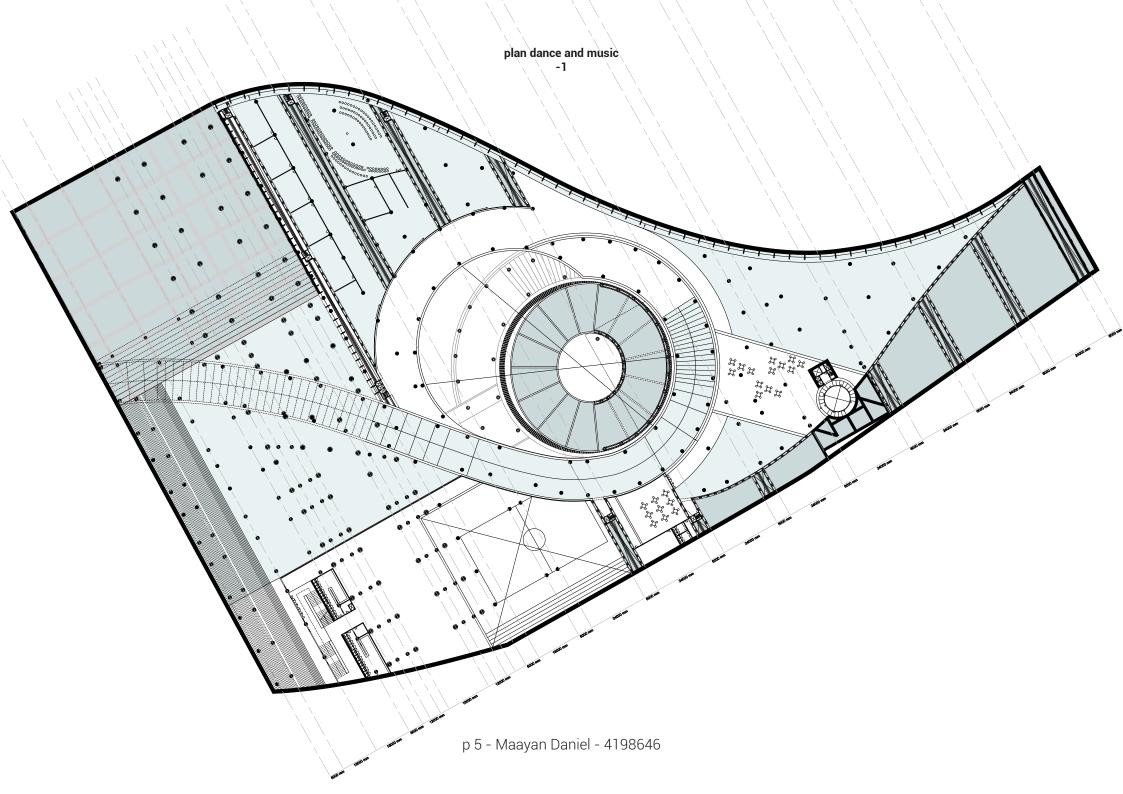


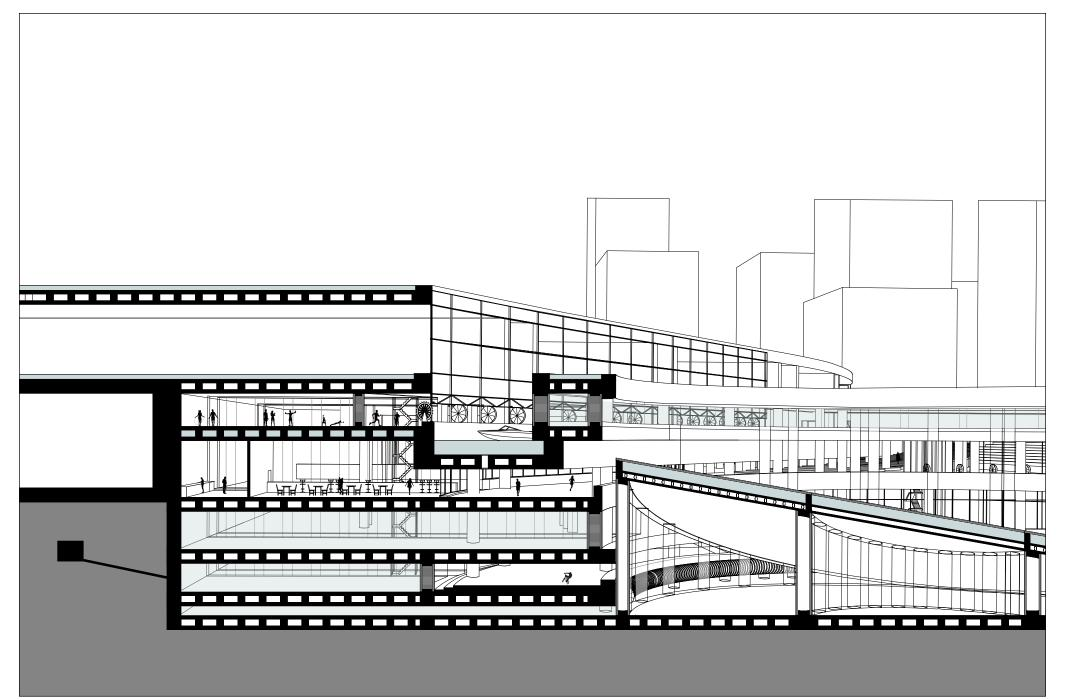




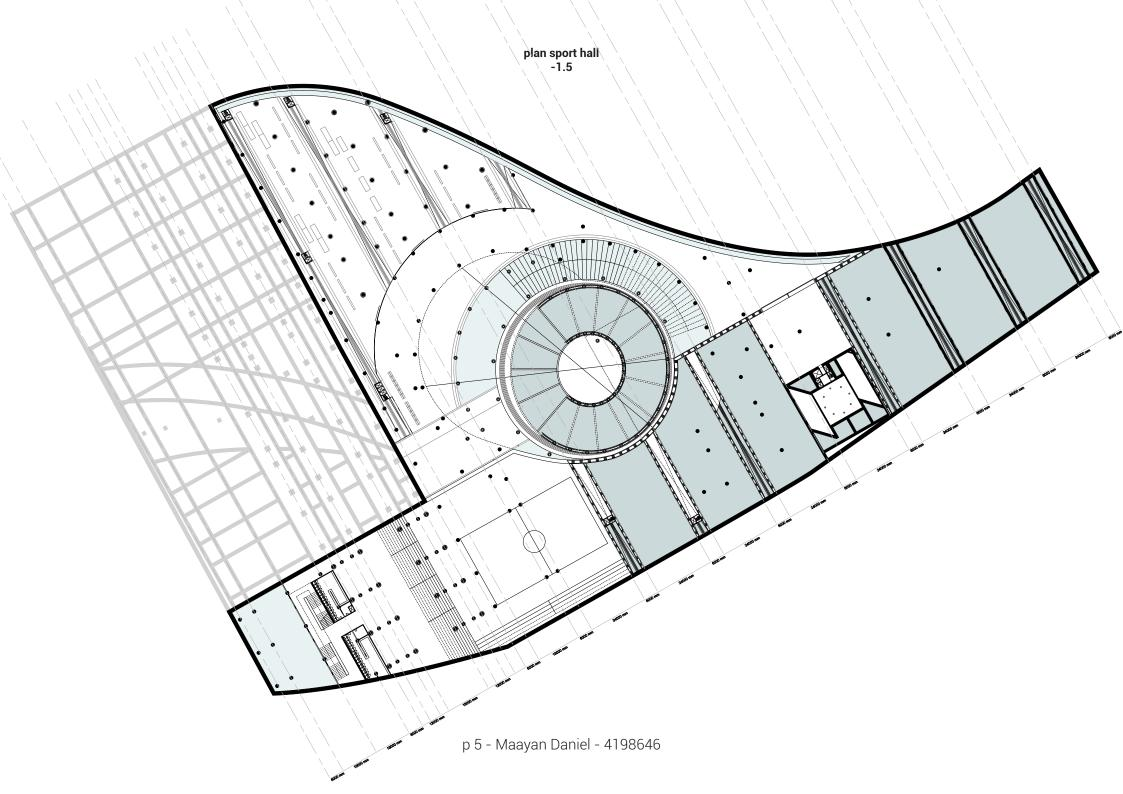


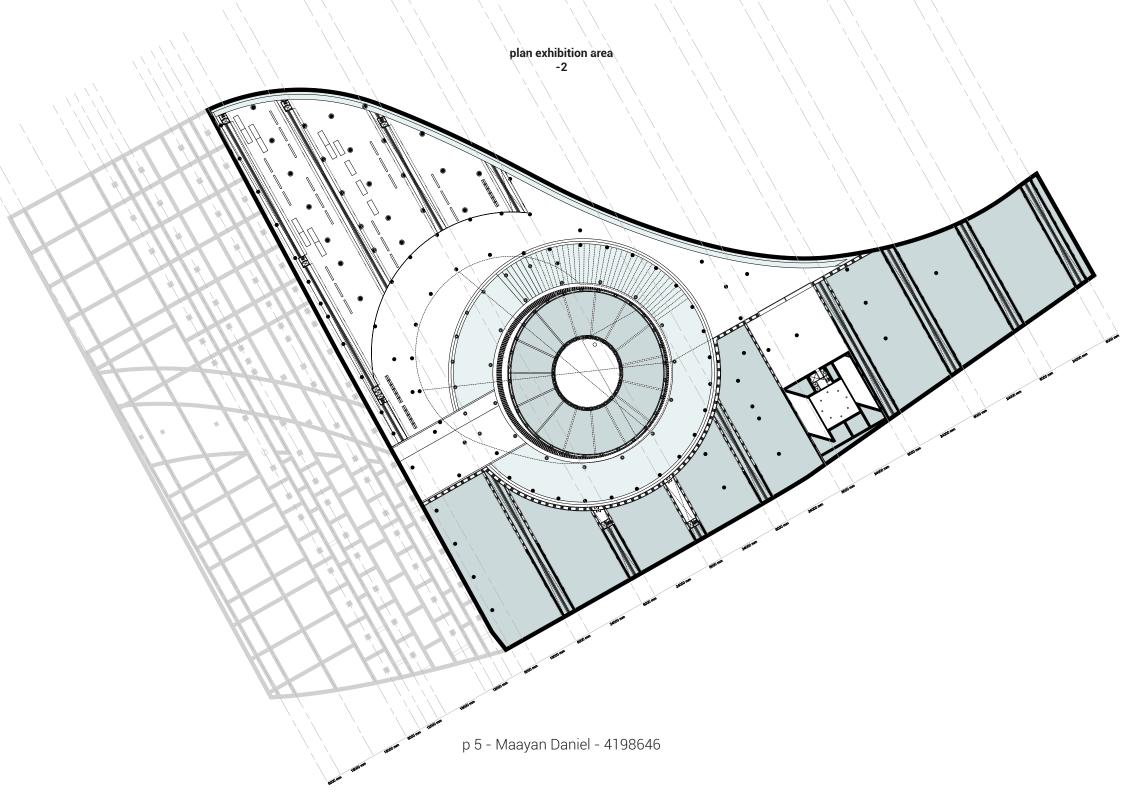









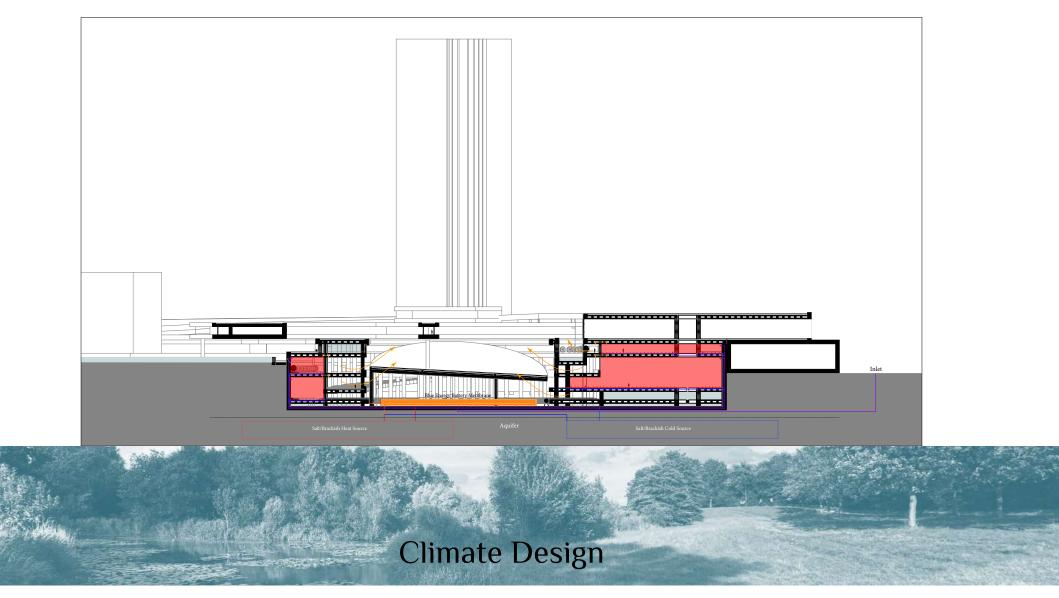






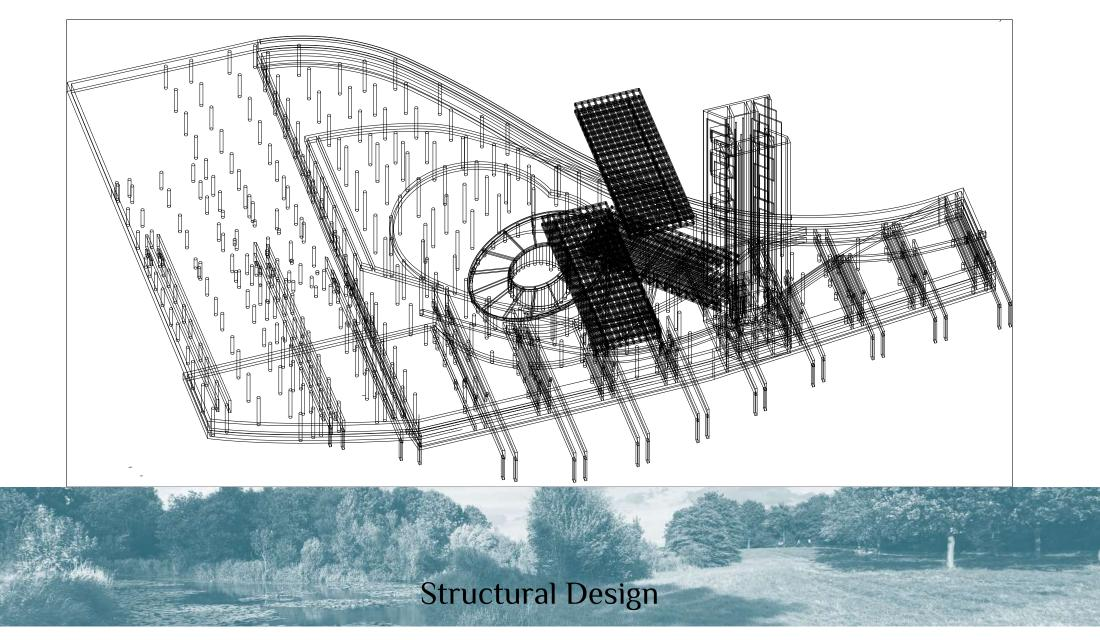
Climate

Construction



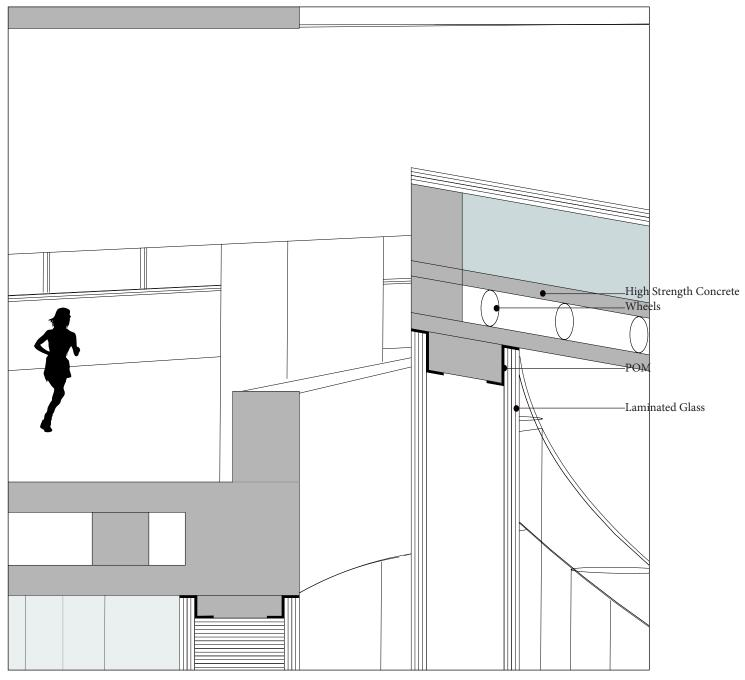
Load-bearing Structure

Construction

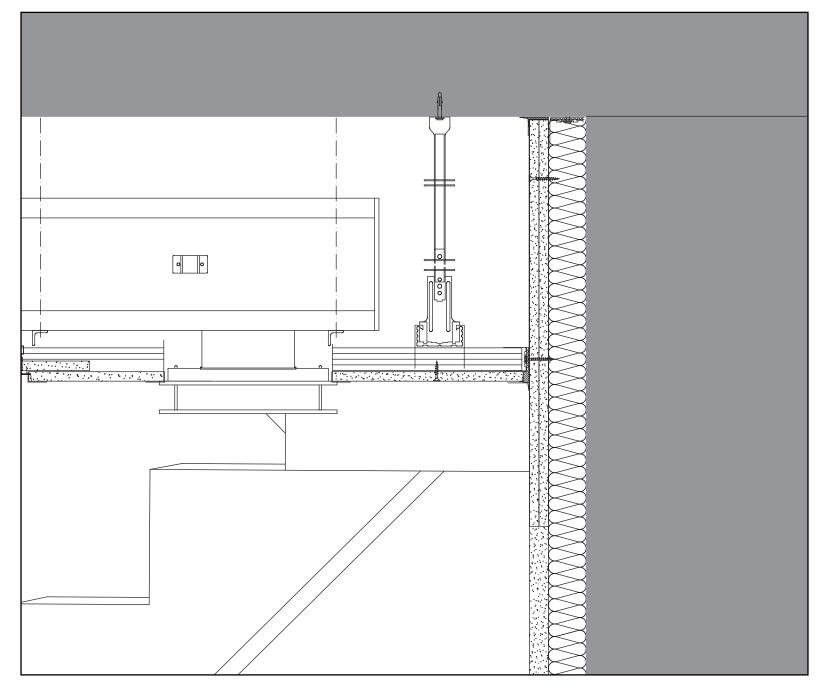


Details

Construction



p 5 - Maayan Daniel - 4198646



p 5 - Maayan Daniel - 4198646

I. Problem Statement

II. Hypothesis

III. Research Question

IV. Factual/Technological Research

V. Spatial/Architectural Research

VI. Project Proposal

VII. Conclusion

Content

Conclusions

Material variation due to direct climatic factors (sunlight, rain and humidity)

Ecological Consequences

Attraction

Construction Method - Investment Energy System

