# Indoor 3D Reconstruction from a Single Image

Chirag Garg

Mentor #1: Liangliang Nan Mentor #2: Jan van Gemert Mentor #3: Seyran Khademi

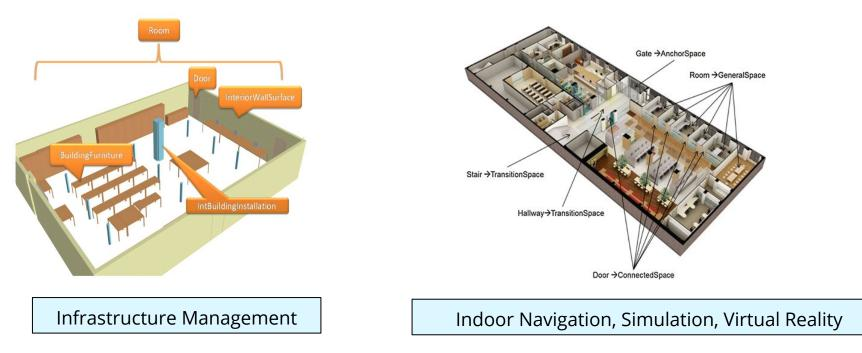


Motivation **Related Work Research** Questions Methodology **Results Conclusion** 



## **Motivation**

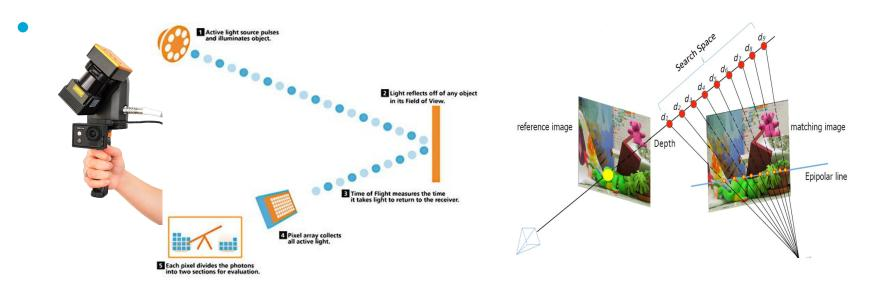
• Applications of 3D indoor reconstruction



[Donaubauer et al., 2010], [Zlatanova and Isikdag, 2017]



### Conventional Approaches for 3D Reconstruction



 Using sensors (laser scanner, IMU, GPU devices) - requires manpower & equipments

 Using multiple images (SFM/MVS) - needs considerable processing

#### • Motivation :

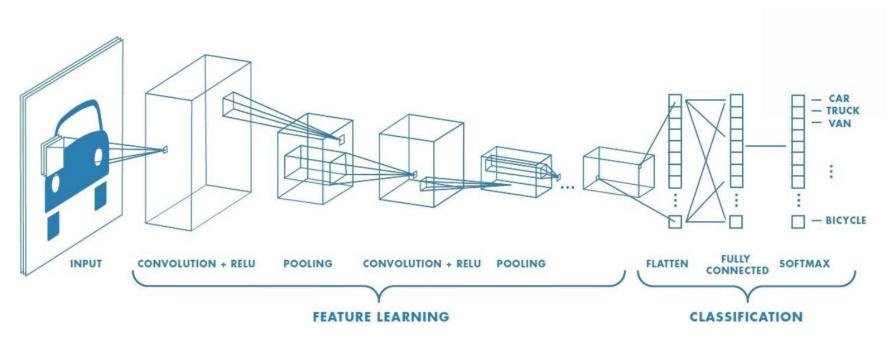
**U**Delft

- Minimize user effort for data acquisition
  - Use Single Image for understanding an indoor scene
  - Explore possibilities to extract 3D information

### Deep learning Approach

#### • Convolutional Neural Networks (CNN)

- Feature Learning using deep neural networks
- Task Specific network




[Saha, 2018]



### **Object Level 3D Reconstruction**

 Deformation based method for mesh of single objects



 Mesh R-CNN : Multiple objects using real world dataset



Input Image

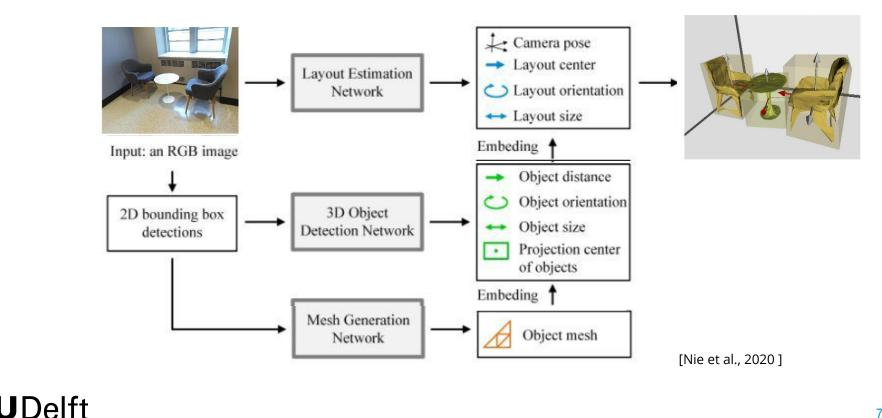


**3D Meshes** [Gkioxari et al., 2019]

Delft

#### Scene Level 3D Reconstruction

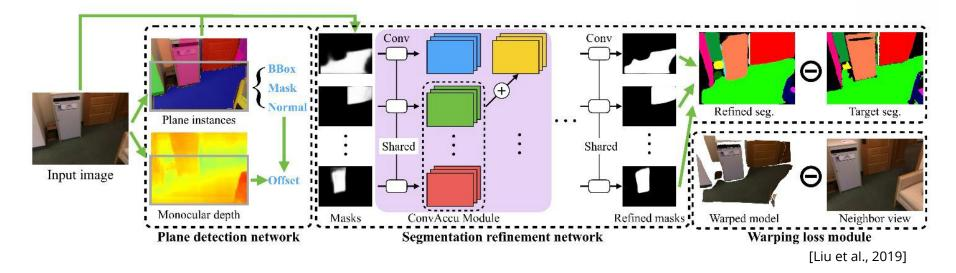
- **Mesh Based Approach** 
  - Total3DUnderstanding : Combined scene understanding and mesh Ο reconstruction



#### Scene Level 3D Reconstruction

#### Piecewise Planar Approach

• PlaneRCNN : Plane Detection and 3D Reconstruction using single image



• Jointly refines all the segmentation masks with a novel loss enforcing the consistency with a nearby view during training.



#### Investigation of the basic model of Planercnn







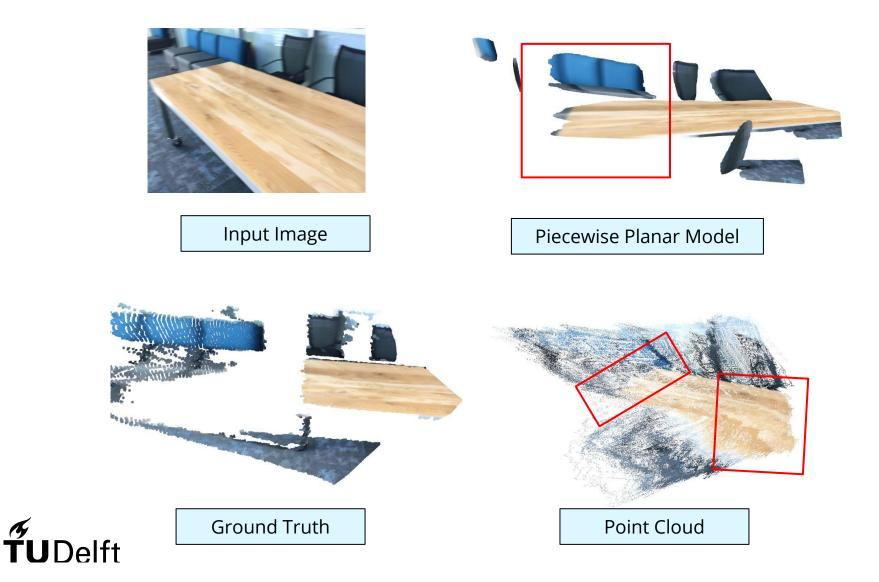
Input Image



Piecewise Planar Model



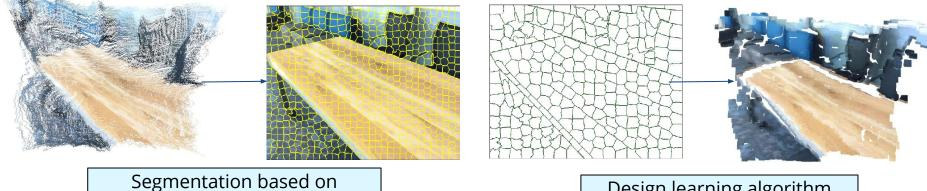
### Investigation of the basic model of Planercnn



# Motivation

- Spatial compatibility within neighbourhood is not maintained
- Inconsistent boundaries and extent of surfaces in reconstructed scene

Potential in using color information for guiding depth consistency at local level during supervision and 3D reconstruction



spatial and color compatibility

Delft

Design learning algorithm using segmented mask

#### Research questions

Can optimization based on the spatial and color compatibility of pixels within image, help in the improvement of 3D reconstruction from a single image ?

• How does the optimization approach influence the process of 3D Reconstruction in an indoor environment?



Segmentation based on spatial and color compatibility

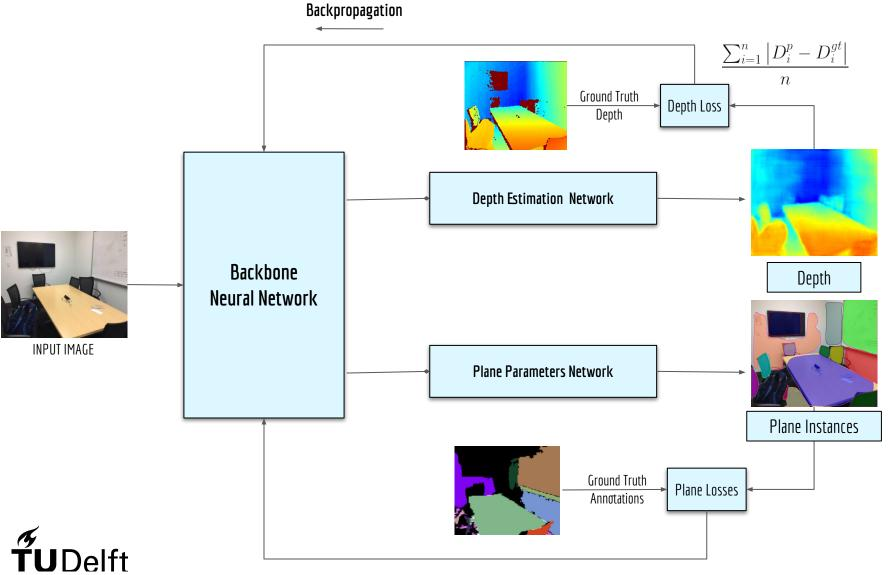


### Methodology

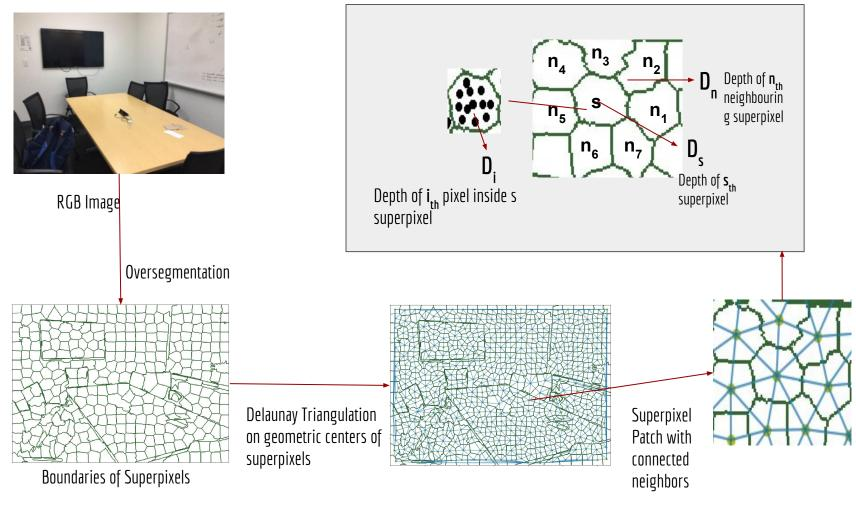
**ŤU**Delft

Data Collection	RGB Image	Ground truth Depthmap	Plane annotations	Up dredon View Plane Point Point View Plane Point View Plane Point View Plane Point View Plane Point View Plane Point View Plane
CNN Model Setup and Training	Hyperpara	neter Optimization using v	alidation dataset	
Learning Algorithm	<use <i="" for="" function="" loss="" proposed="" the="">depth optimization</use>			
Output				
3D Reconstruction	Global Depth	Plane Instances	3D Model	
Evaluation		• ours_0 = ours_0.1		13

#### Neural Network Architecture



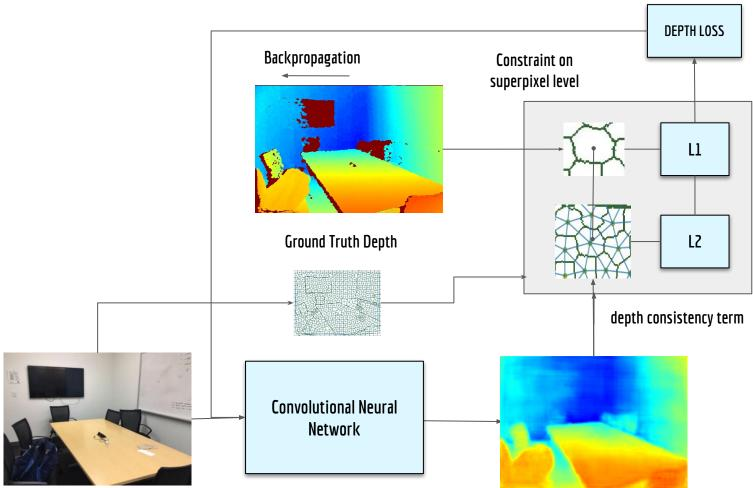
#### Geometry Aware Depth Loss



**ŤU**Delft

#### Geometry Aware Depth Loss

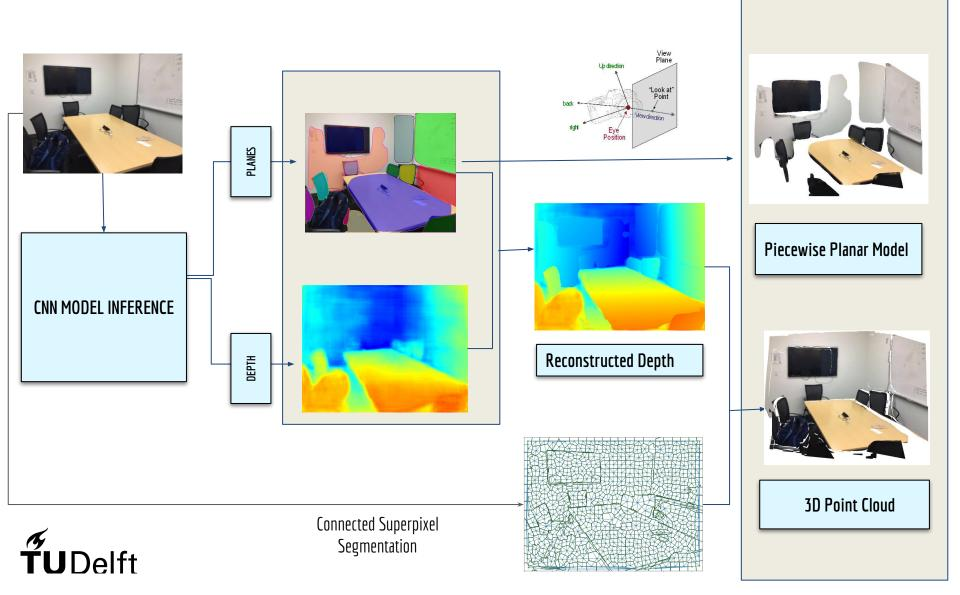
 $L = (1-w)L_1 + wL_2$ 



**Predicted Depth** 



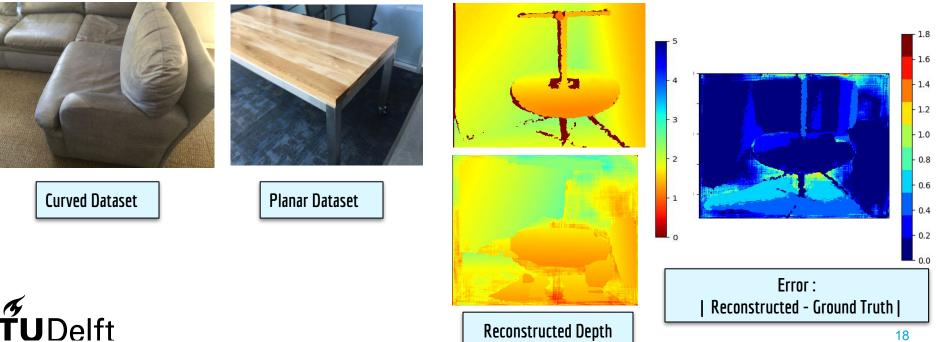
#### 3D Reconstruction from Single Image



#### **Evaluation**

- **Depth Estimation:** 
  - Mean Relative Error Ο
  - Root Mean Square Error Ο
  - Accuracy with respect to 0 depth error threshold

- **Plane Detection :** 
  - **Average Precision** 0
  - Segmentation Cover Ο
  - Variation of Information Ο
  - Rand Index  $\bigcirc$



#### Experiments Setup

#### • Training :

- Load the weights of pre-trained MaskR-CNN (coco dataset)
- All layers using randomly sampled images (minibatch : 15)
- Optimizer : Stochastic Gradient Descent
- LR =0.00001, momentum =0.9, weight decay = 0.0001

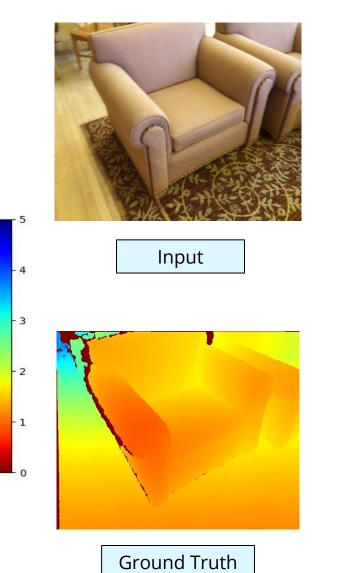
#### • Data :

- ScanNet : 7000, 1000 and 800 : Training, validation, testing
- NYU-Depth v2: 645 test images
- Plane Annotations using benchmark from PlaneR-CNN

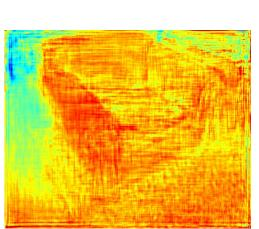
#### • Tools :

- Ubuntu 18.04 + 4GB on-board memory
- HPC cluster , TU Delft server
- Deep Learning Ecosystem: Pytorch, skit-learn, numpy, opencv, python, scikit-image
- Open3D : visualization, rendering 3D models

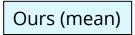
### Effect of Superpixel Representation



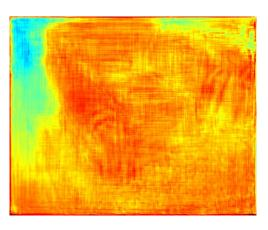
**ŤU**Delft




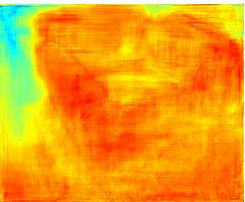
Baseline







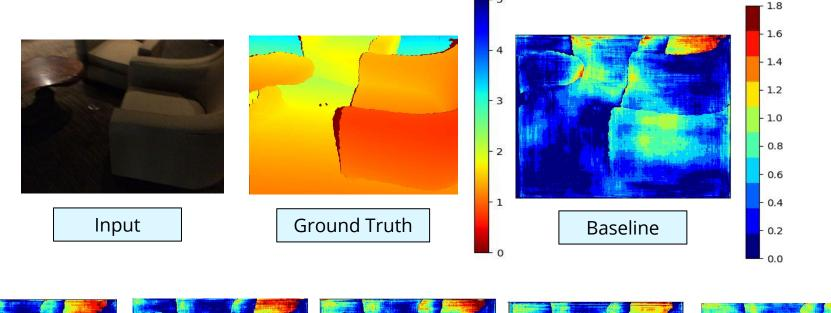


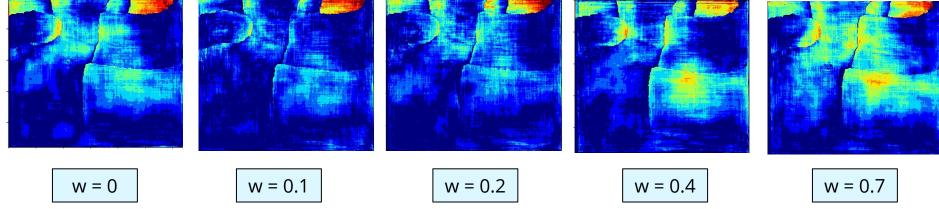


Ours (center)

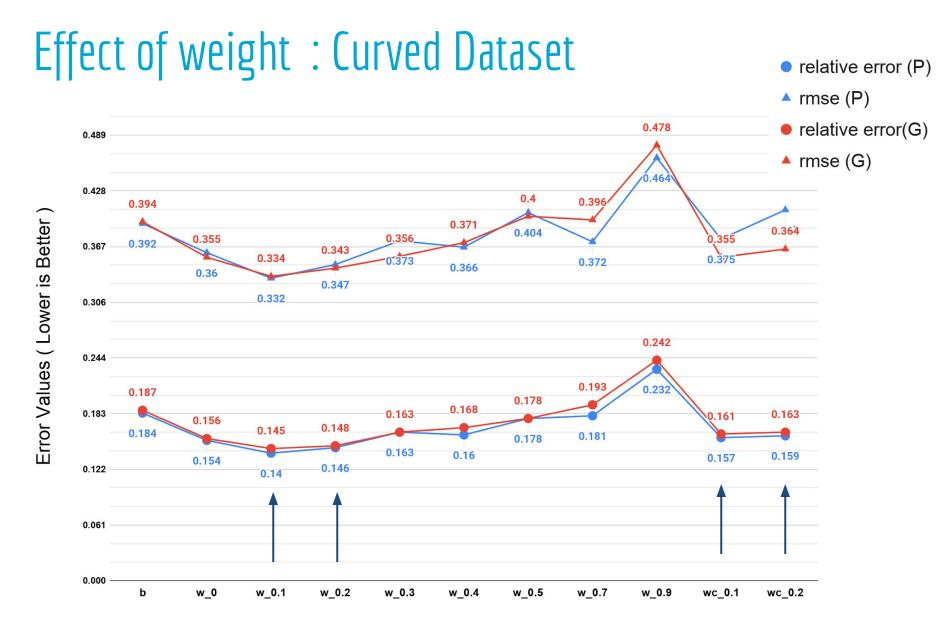


### Effect of weight of depth consistency term



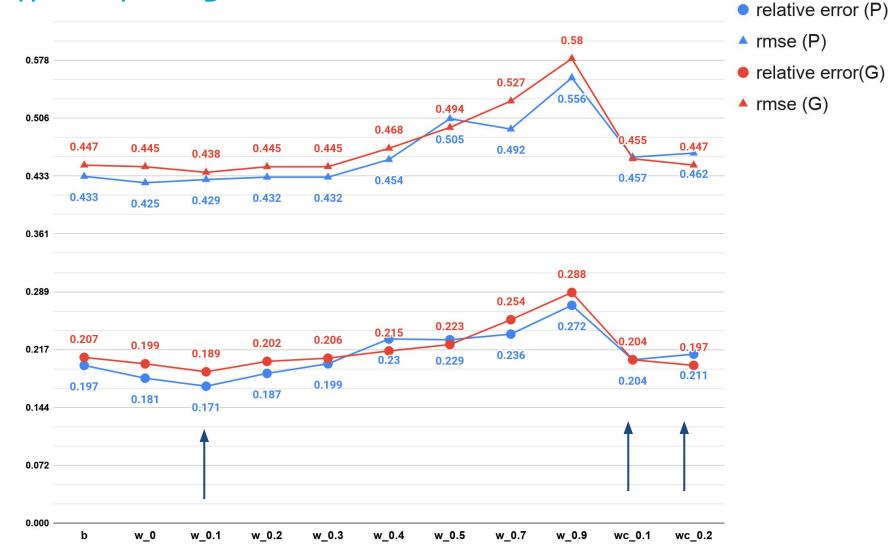






**∦ TU**Delft

#### Effect of weight : Planar Dataset



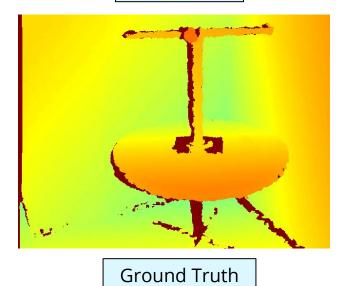
**∱ ŤU**Delft

Error Values (Lower is Better)

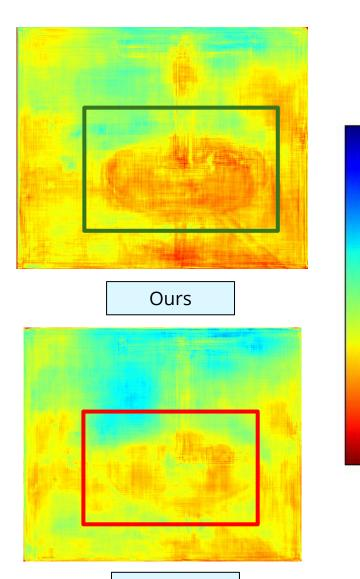
#### Depth Estimation Results



Input







Baseline

5

- 4

- 3

- 2

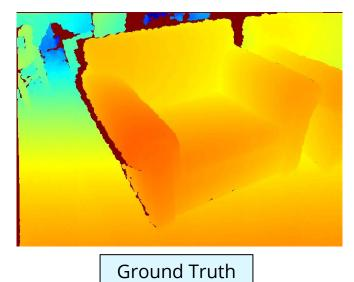
- 1

0

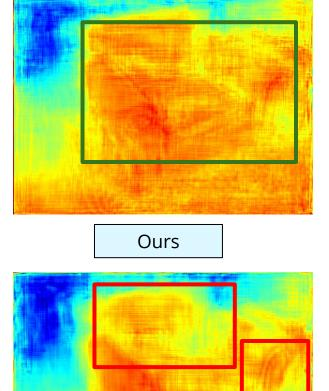
#### Depth Estimation Results




Input










Baseline

#### **Piecewise Planar Reconstruction Results**



#### Piecewise Planar Reconstruction Results




Input



Ours

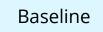






Baseline

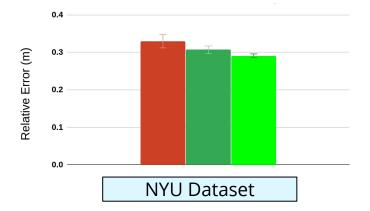
Ours



#### Quantitative Evaluation: Piecewise Planar Depth

b ours\_0 ours\_0.1

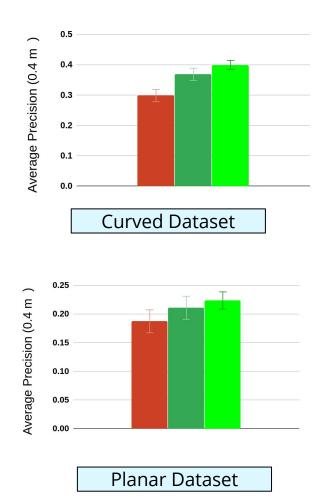






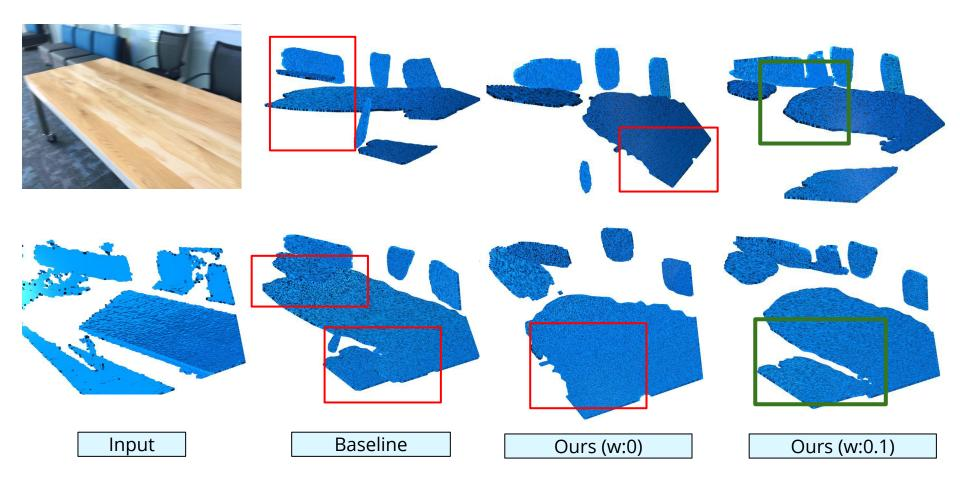
#### Quantitative Evaluation : Planar Reconstruction

■ b ■ ours\_0 ■ ours\_0.1




#### **TU**Delft

#### Evaluation : Piecewise Planar Reconstruction




#### **Evaluation : Piecewise Planar Reconstruction**

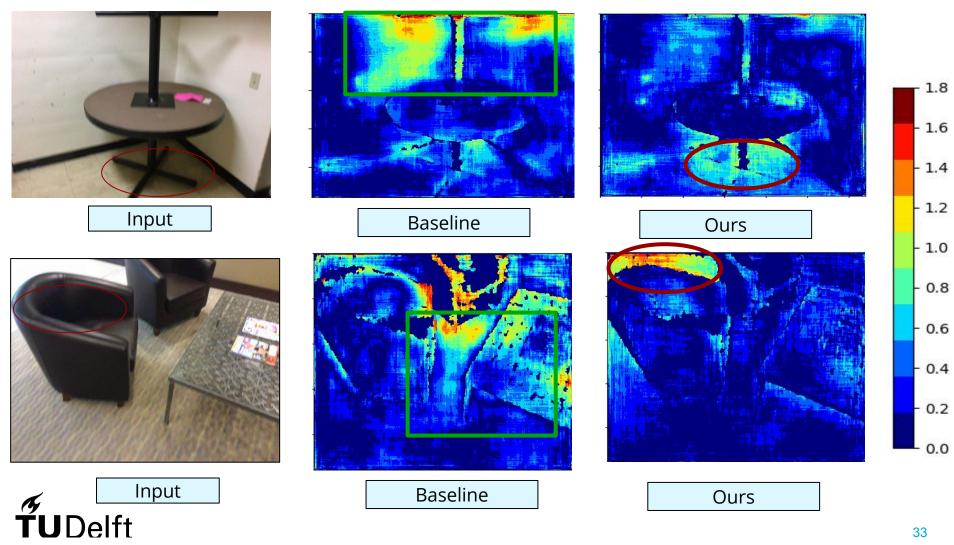


### *f***U**Delft

#### Evaluation : 3D Reconstructed Point Cloud



#### Limitations and Challenges



### Limitations and Challenges

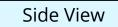






Input











```
Image View
```





### Limitations and Challenges

- No error reduction or over smoothing in non-differentiable color regions
- Training Time (7000 images)
  - Base: 6 hrs
  - Ours: 1st term : 9 hrs; both terms : 18 hrs
    - Create metadata beforehand
    - Using CUDA compatible preprocessing
- Scale of research framework the experiment
  - Limited computation power
  - Generalization using more datasets
- Limitations of superpixel segmentation and histograms



# Conclusion

- The proposed optimization approach helps in improving the 3D reconstruction in indoor environment
- Depth consistency term refines the reconstructed depth within local neighborhood based on spatial and color compatibility
- Second term affects both curved and planar surfaces while first term based on superpixel has more effect on curved surfaces in depth estimation
- In piecewise planar models, the surface extent and orientation improves for detected planar regions
- Consistency during 3D reconstruction step helps in better understanding of non-planar regions in the scene and has further potential



#### Future Work

- Using other superpixel segmentation and color comparison methods
- Testing with other datasets and neural networks for more insights
  - improved real world dataset
  - Synthetic Dataset
  - Different depth of network
- Exploration in Applications :
  - Using multiple images for full 3D reconstruction
  - Using semantic labels for direct analysis and further processing
  - Indoor Navigation and localisation using signature of 3D model
  - Using old historic images for virtual models in culture and heritage
- Explore using normal orientation term during supervision and 3D reconstruction



# Contribution

- Introducing new learning approach for neural networks in the context of 3D reconstruction
- Open source code for research community : <u>https://github.com/cgarg-tud/GeomAwareLoss</u>
- Working on paper :

#### Indoor 3D Reconstruction using Single Image

Abstract : 3D indoor reconstruction has been an important research area in the field of computer vision and photogrammetry. While the initial techniques developed for this purpose use sensor devices and multiple images for data acquisition and extracting 3D information and representation of the scene, with the advent of deep learning techniques, there has been a good progress in extracting 3D information of an indoor scene reconstruction using a single image. This has potential in minimizing user efforts and cost for data acquisition. The current state of the art method involves two main components, the global depth map and plane instances. After investigating the current state of the art methods, it is observed that there is inconsistency in reconstructed surface







# Thank You !!









# References

A. Donaubauer, T. K. Kohoutek, and R. Mautz. CityGML als Grundlage für die Indoor Positionierung mittels Range Imaging. abc-Verl., Heidelberg, 2010. ISBN 978-3-938833-42-1.

Canvas. Canvas: Create a 3d model of your home in minutes, 2016.<u>https://www.youtube.com/watch?v=XA7FMoNAK9M</u>.

S. Zlatanova and U. Isikdag.3d indoor models and their applications. Springer, 2017.

S.-H. Tsang. Review:Deepmask, an instance segment proposal method driven by convolution neural networks.2018. <u>https://towardsdatascience.com/review-deepmask-instance-segmentation-30327a072339</u>

E. Shelhamer, J. Long, and T. Darrell. Fully convolutional networks for semantic segmentation.2016

H. Zhao, J. Shi, X. Qi, X. Wang, and J. Jia. Pyramid scene parsing network. 2016.

K. Sun, Y. Zhao, B. Jiang, T. Cheng, B. Xiao, D. Liu, Y. Mu, X. Wang, W. Liu, and J. Wang. High-resolution representations for labeling pixels and regions. arXiv preprint arXiv:1904.04514, 2019.

Kim. Deep object detectors. techreport, Slideshare. 2017 .https://www.slideshare.net/IldooKim/deep-object-detectors-1-20166

B. D. Brabandere, D. Neven, and L. V. Gool. Semantic instance segmentation with a discriminative loss function. 2017. https://arxiv.org/pdf/1708.02551.pdf

D. Eigen, C. Puhrsch, and R. Fergus. Depth map prediction from a single image using a multi-scale deep network. In Advances in neural information processing systems, pages 2366–2374, 2014.

C. Liu, J. Yang, D. Ceylan, E. Yumer, and Y. Furukawa. Planenet: Piece-wise planar reconstruction from a single rgb image. In Computer Vision and Pattern Recognition(CVPR), 2018. https://arxiv.org/abs/1804.06278.pdf . TUDelft

#### 40