

## SUB — URBAN. REINVENTING THE PERI-URBAN VILLAGE

ESTABLISH COORDINATING URBAN-RURAL DEVELOPMENT THROUGH VILLAGE TRANSFORMATION

## P5 PRESENTATION | JIE ZHAO

FIRST SUPERVISOR: GREGORY BRACKEN

SECOND SUPERVISOR: BIRGIT HAUSLEITNER

PART I

**PART II** 

PART III

PART V

PART V

Methodology chapter

Analysis chapter

Strategy

Test design

Conclusion and reflection

# China Facts What is happening in China?

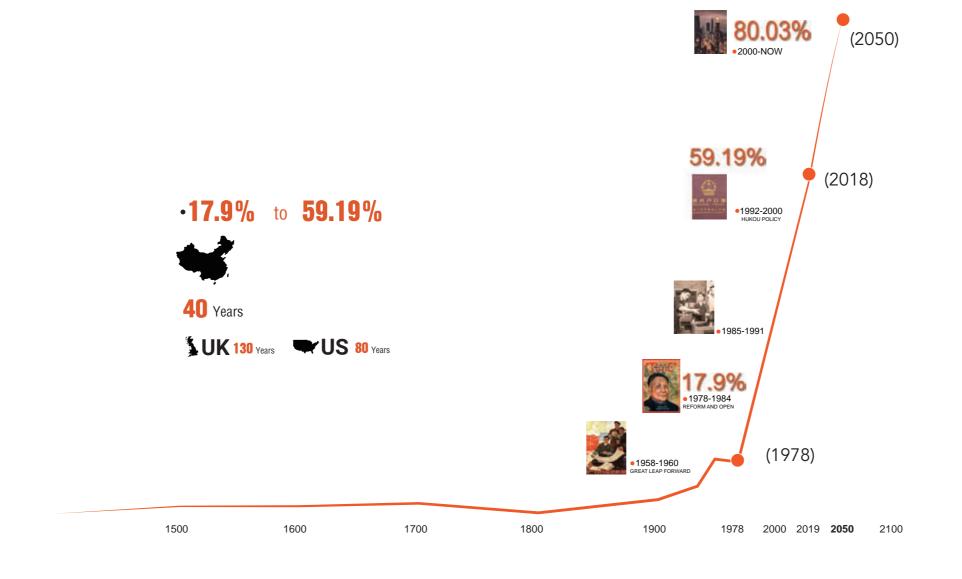
Research context & probelm field

The radical expansion of cities and the process of industrialization had a great impact on China—a traditional agricultural country

CONTEXT

## RAPID URBANIZATION IN CHINA

SINCE **REFORM AND OPING-UP** IN 1978



4

CONTEXT

## **GOVERNMENT ORIENTED DEVELOPMENT**

## Big city pressure



Traffic congestion



massive popullation migrations



Inadequate education resources

## Long-term existence of "three rural issues" in China



leftover children & aging population



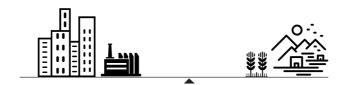
lost of traditional culture



empaty village

Coordinating urban - rural development model as the fundamental strategy of solving "three rural issues"






Choose peri-urban village as research subjects

## Choose peri-urban village as research subjects

## Why choose peri-urban villages as research subjects?

- It has great potential to become the link between urban and rural areas;
  - the **carrier** of rural resources;
  - the **platform** for absorbing rural surplus labor
- A buffer between city and nature
- The most **conflicting** region
- It has the dual characteristic of city and country
- Its own **strong demand** for development



## SITE LOCATION

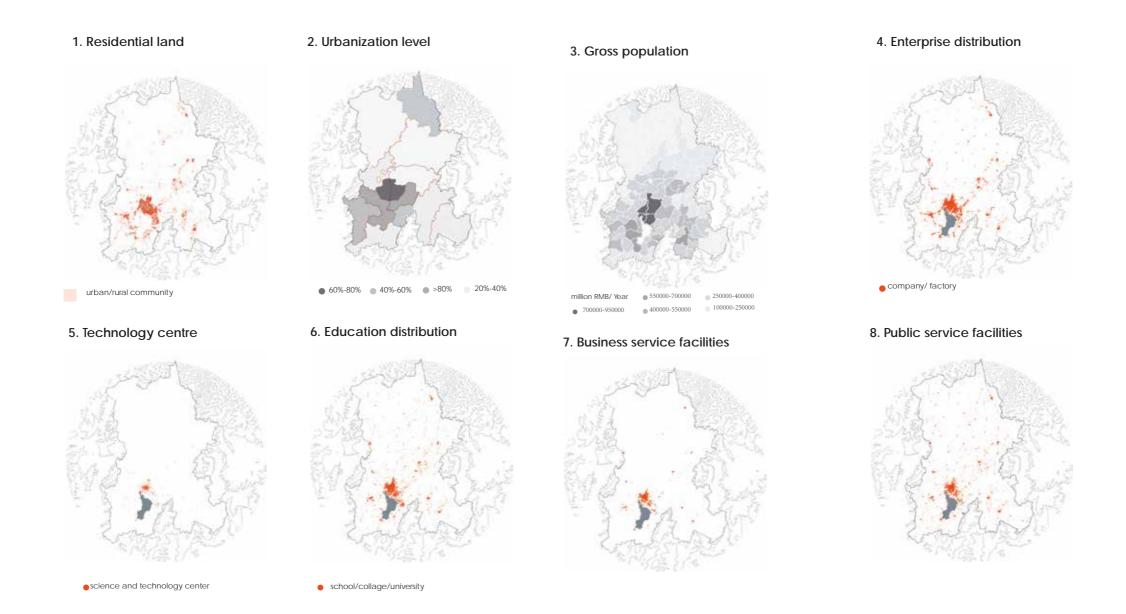


## Important industrial town in southwest China



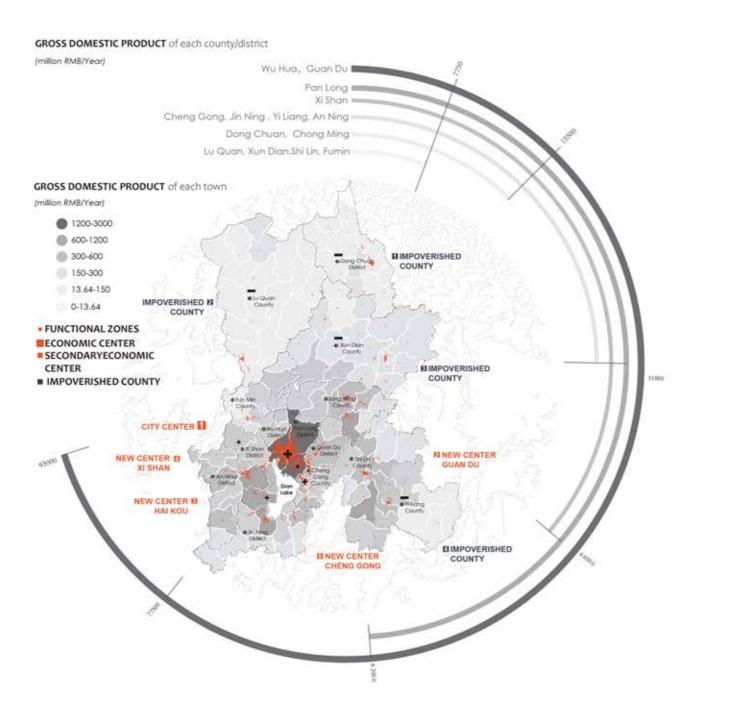
THE SITUATION

## MONO-CENTRIC DEVELOPMENT MODEL



**PROBLEMS** 

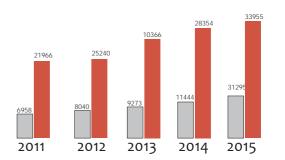
### Loss of economic value



# THE CHALLENGE 1 UNBALANCED ECONOMIC LEVEL LOSS OF ECONOMIC VALUE



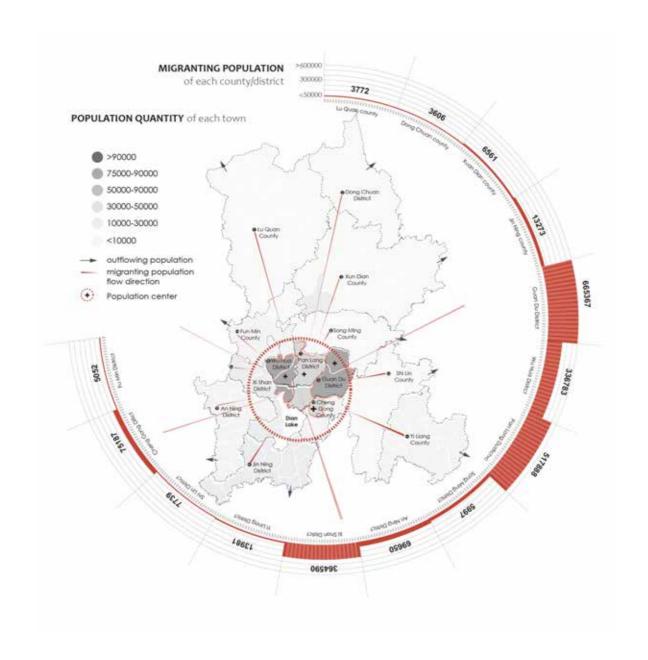
Urban-rural resedents RMB/YEAR



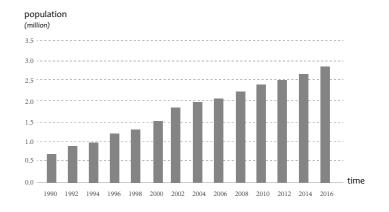
Loss of labor force capital

THE CHALLENGE 2

A MASS MIGRATION FROM RURAL TO THE URBAN
LOSS OF LABOR FORCE CAPITAL

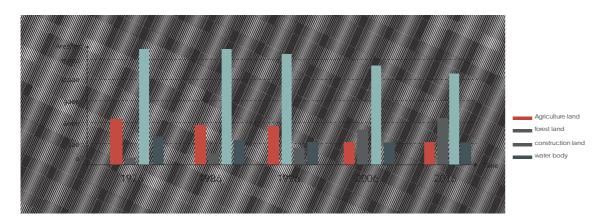







Loss of land capital

THE CHALLENGE 3
URBAN SPACE PRESENTS THE TREND OF SPRAWL
LOSS OF LAND CAPITAL



shrinking water body, decreasing woodland & farmland, expanding urban area



Depreciation of ecological capital

THE CHALLENGE 4
URBAN FUNCTION DIFUSSION & INDUSTRY RELOCATING
DEPRECIATION OF ECOLOGICAL CAPITAL



## Depreciation of ecological capital

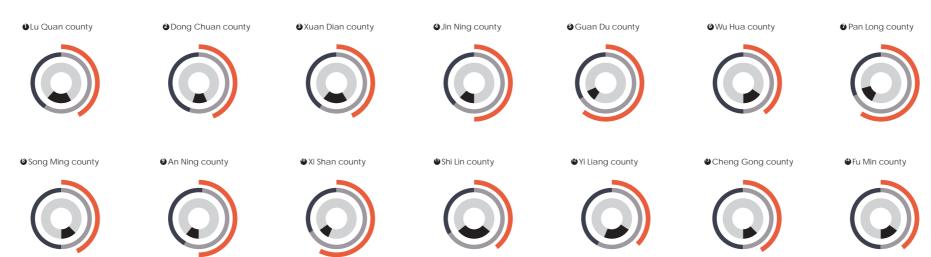
#### Main industry type of Kunming

Kunming's main pillar industrial product output in China's similar products rank

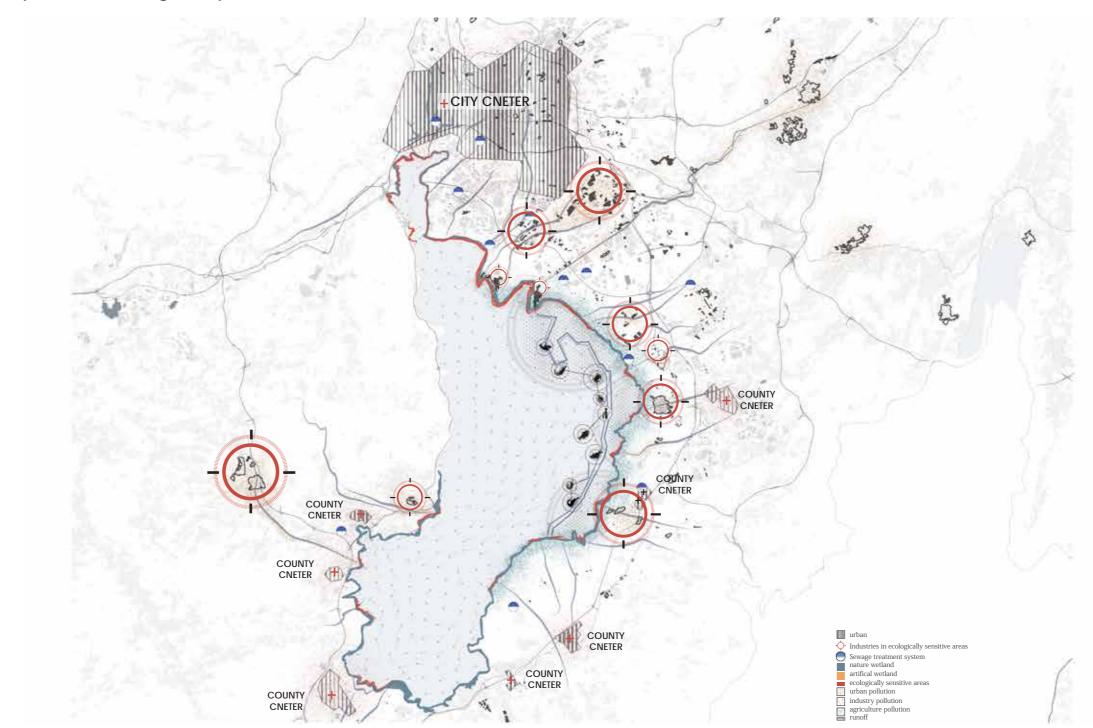
Industry type	cigarette manufacturing	Fertilizer manufacturing	non-ferrous metal metallurgy	Coal mining	Power generation	stell	Cement production	Sulfuric acid production
ranking	1	8	2	18	17	20	14	1

Chart.8 Industry ranking of Kunming

#### Industry structure of each county/district



Depreciation of ecological capital



#### PROBLEM STATEMENT

Peri-urban village Marginalization The loss of peri-urban villages' value

Peri-urban villages are experiencing economic prosperity under the "diffusion effect" of city center, at the same time, they also bear the constraint of the "polarization effect". The "polarization effect" of the city center is a resistance to the social and economic development of the urban periphery. The strong pulling power of city center has caused labor and capital to flow out of the rural area.

The homogeneity of urban industry diffussion resulted in the **single industrial structure** of the peri-urban villages and **low level of rural industry technology**. With the large number of **polluting industries** moving from urban to urban periphery, the **deterioration of the ecological environment** in peri-urban villages is particularly prominent, and the **ecological capital is devalued** seriously.

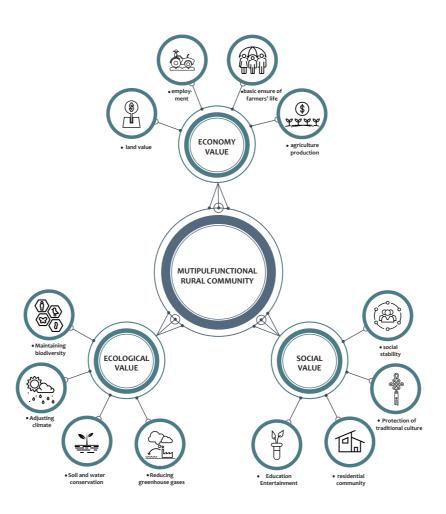
Due to the lack of scientific and standardized planning and corresponding governance systems, on one hand,rural land cannot be effectively integrated, which leads to a **decline in land use efficiency and benefits**. On another hand, as a major gathering place for immigrant populations, **social security problems** have long existed in many peri-urban villages due.

Per-urban villages in Kunming are faced with the pressure of industrial upgrading and the severe challenge of protecting the ecological environment during development.

The city's demand for the value of the peri-urban villages is rising

## the role of peri-urban village is changing

in the period of ecological civilization



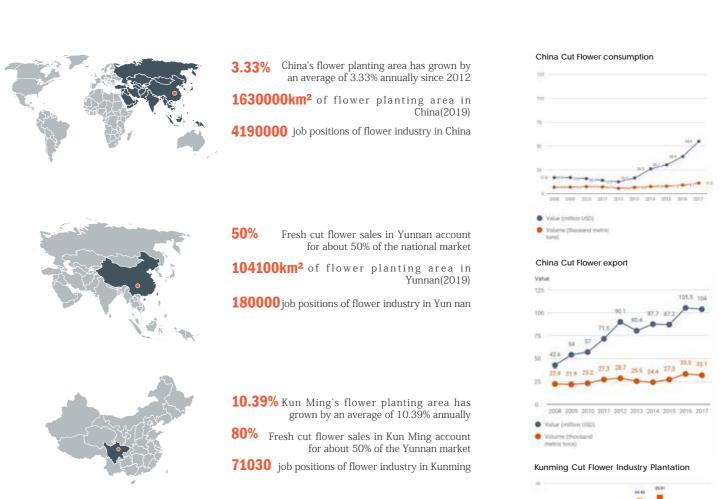
Rural industry transformation is driving force for Coordinating urban-rural development

## **FLOWER INDUSTRY**

as sunrise industry in China

THE TREND

## FLOWER INDUSTRY as sunrise industry in China




**78.8%** Fresh cut flower sales in Yunnan account for about 78.8% of the provincial market

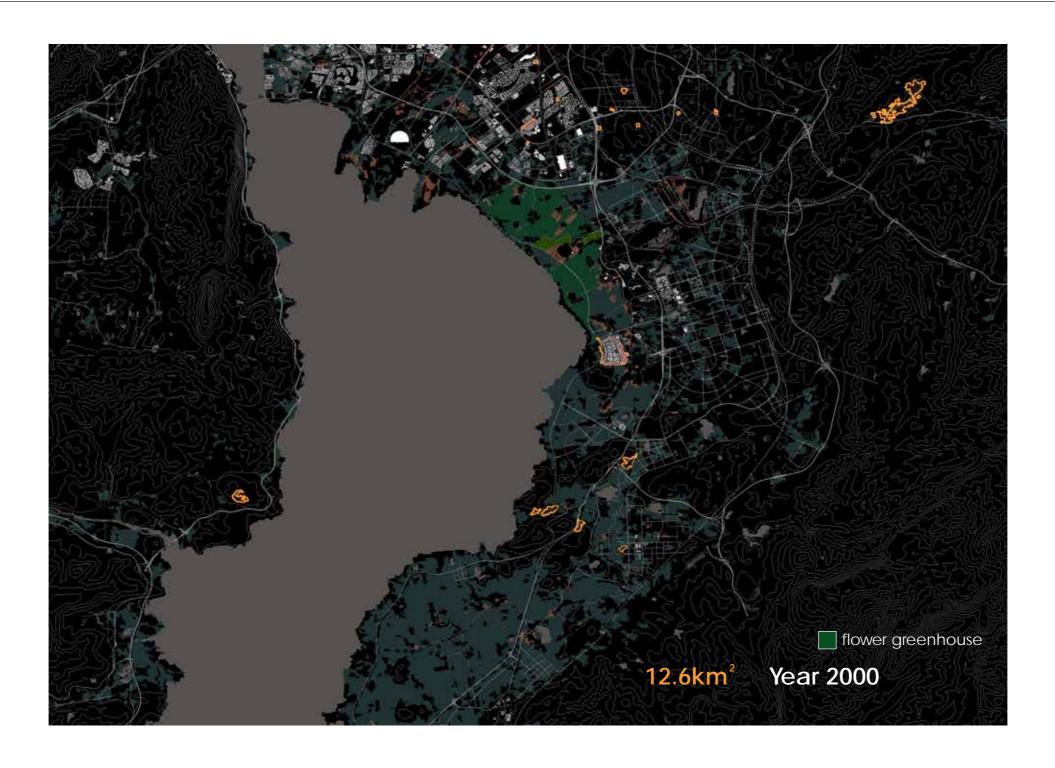
**3.08km²** of flower planting area in Dian basin (2019)


Data source: Yunnan Flower Technical Training and Promotion Center


**20000** job positions of flower industry in Dian basin












THE TREND

## BUT

# 1.Family - based planting cannot meet the standards of specialization




80% of the production is still carried out by individual households

**2.The scattered flower producing areas** resulting in high logistics costs.




## Comparison of modern mechanical agriculture and traditional agriculture

# Traditional agriculture Modern mechanized agriculture











common and conflicts between the goal of farmer and goal of mechanized agriculture



INCREASING PRODUCTION



INCREASING MARKET SHARES



COMPETITION MAINTING COMPETITION IN THE MARKET



DIFFERENTIATING PRODUCTS



INVESTMENT MINIMIZATION

OPPORTUNITY

INCREASE EMPLOYMENT

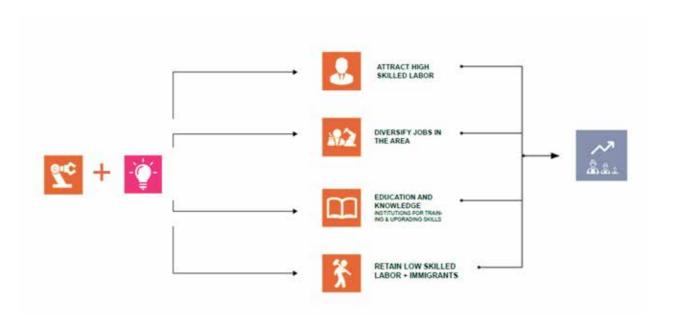


ACCESSIBILITY
ENHANCING ACCESSIBILITY,
FLOW AND CONNECTIVITY

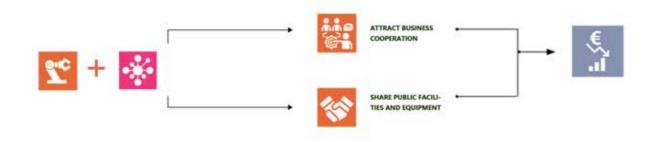


PRODUCT DIVERSITY DIVERSITY AND VARIETY OF PRODUCTS

## KNOWLEDGE



## AGGLOMORARTION AND CONVERGENCY



How to reinvent peri-urban region in Dianchi Basin by promoting industrial upgrading and knowledge economy in order to achieve the coordinating urban-rural development?

ANALYSIS CHAPTER ••

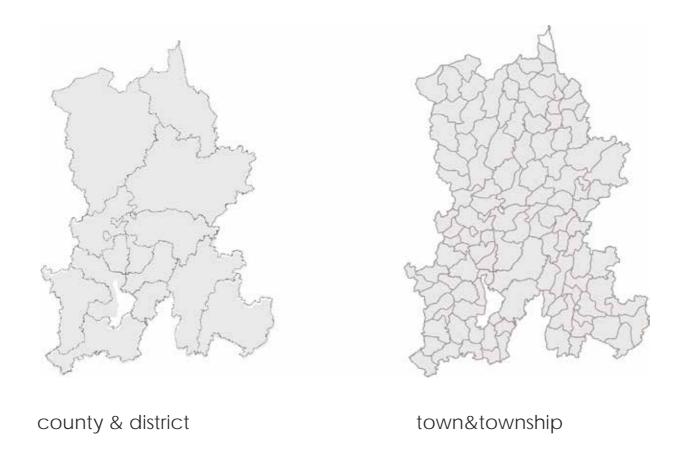
## **Location of clusters**

Locating the changes

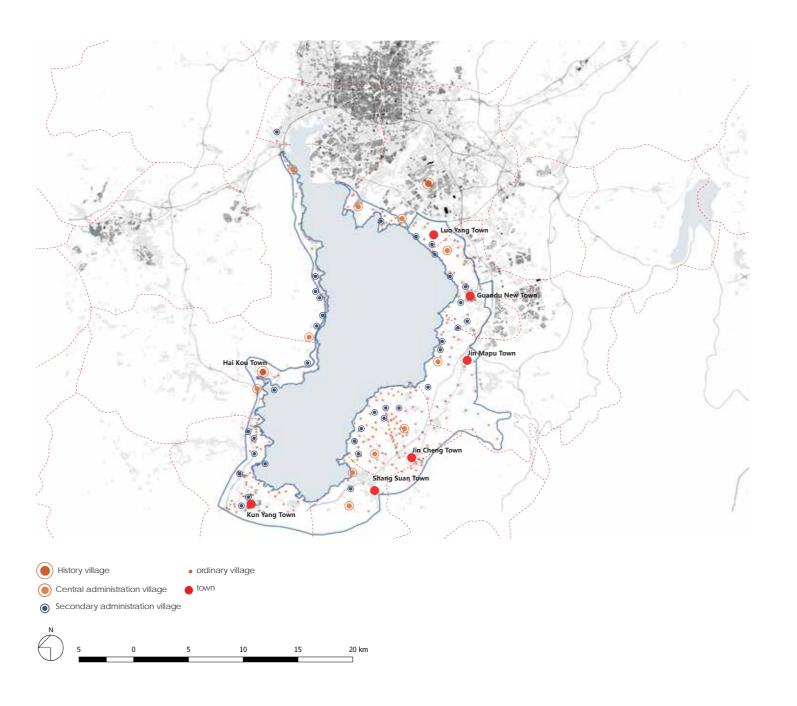
ANALYSIS CHAPTER

## Township as the research scale of industry cluster

Develop industrial clusters around central towns/villages



## Develop industrial clusters around central towns/villages



• •

#### FIVE ANALYSIS AND EVALUATION INDICATORS

## **Knowledge base -Quality of life -Accessibility - Agriculture base**

This will help to determine the potential of the peri-urban region of Kunming has a knowledge agriculture development base and will show its strengths and weaknesses in relation to knowledge-based development.







KNOWLEDGE & IN-NOVATION VITALITY

QUALITY OF LIFE

#### TWO MAIN RESEARCH SCALES

















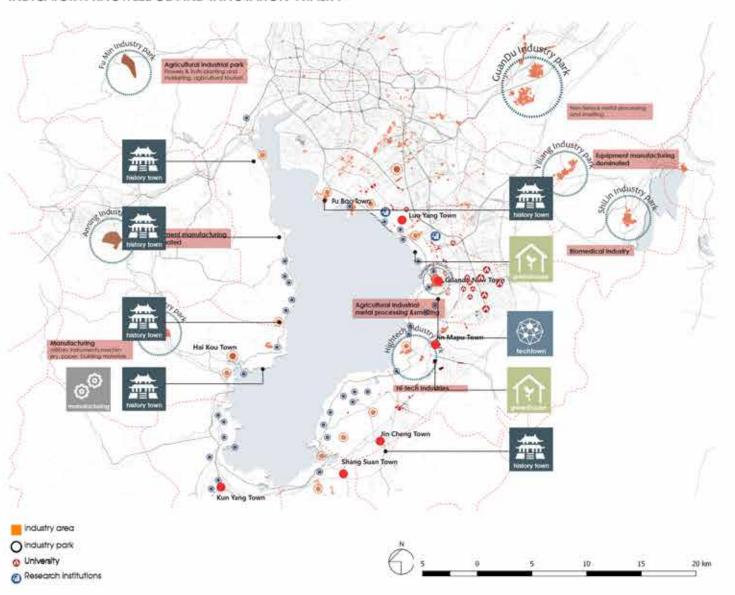


Dounan cluster

34

### PERI-URBAN REGION

#### INDICATOR1: KNOWLEDGE AND INNOVATION VITALITY



#### WEEKNESS AND POTENTIAL



Near to the university town

Multipleknowledge institutions Innovative enterprises with R&D

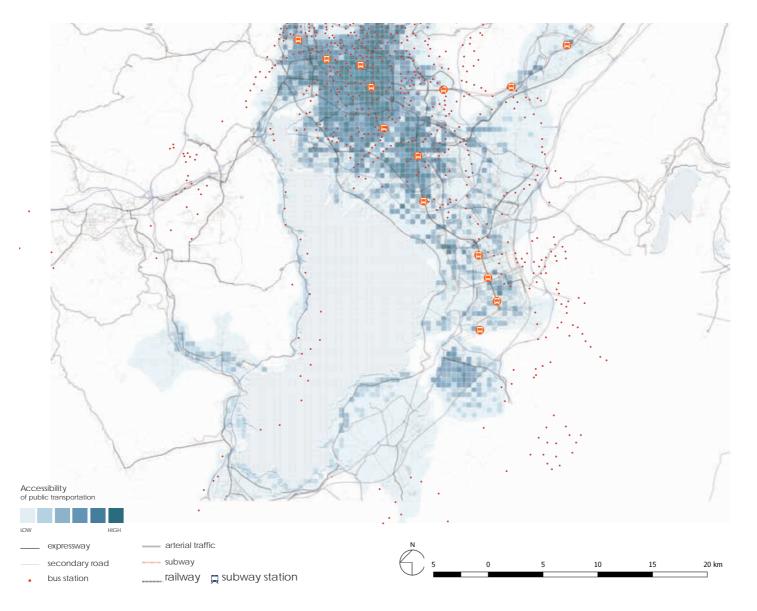
Diversified town functions



Less benefits of clustering because of scattered facilities and functions

### PERI-URBAN REGION

### INDICATOR2: ACCESSIBILITY — TRANSPORTATION SYATEM ANALYSIS



#### WEEKNESS AND POTENTIAL



The accessibility of northern villages and towns is relatively high, and the public transport coverage is relatively complete

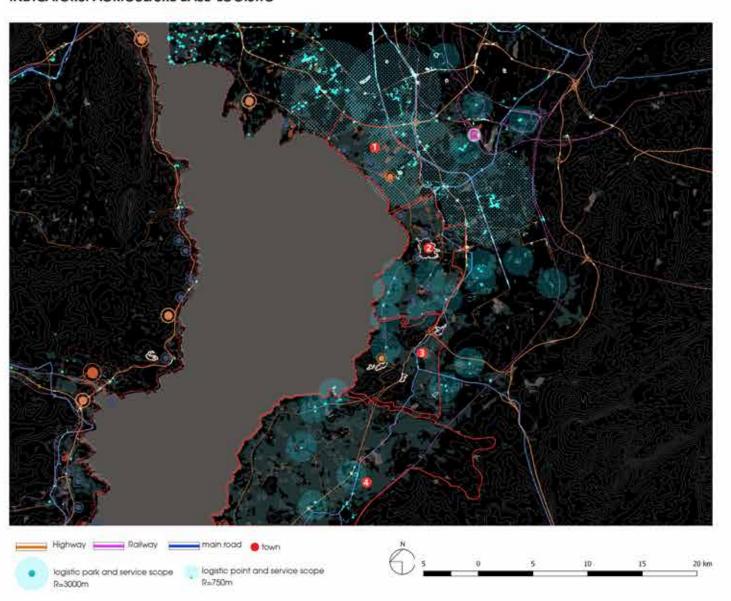


The rural areas in the south have low accessibility

### ..

## PERI-URBAN REGION

### INDICATOR3: AGRICULTURE BASE-LOGISTIC



### WEEKNESS AND POTENTIAL



In the north, there are sufficient logistics service stations around the two clusters



the two clusters in the south are seriously lacking in logistics facilities

ANALYSIS CHAPTER

• •


Take Dounan cluster as example

Dounan cluster —leading role of flower industry in Dianchi basin region

## ..

# DOUNAN CLUSTER

# INDICATOR1: AGRICULTURE BASE

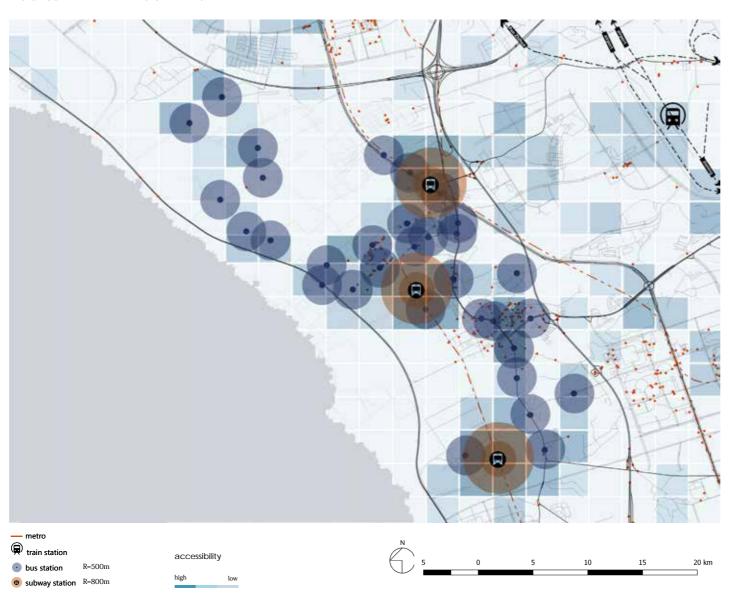


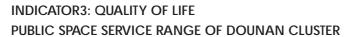
Biggest flower auction center in Asia

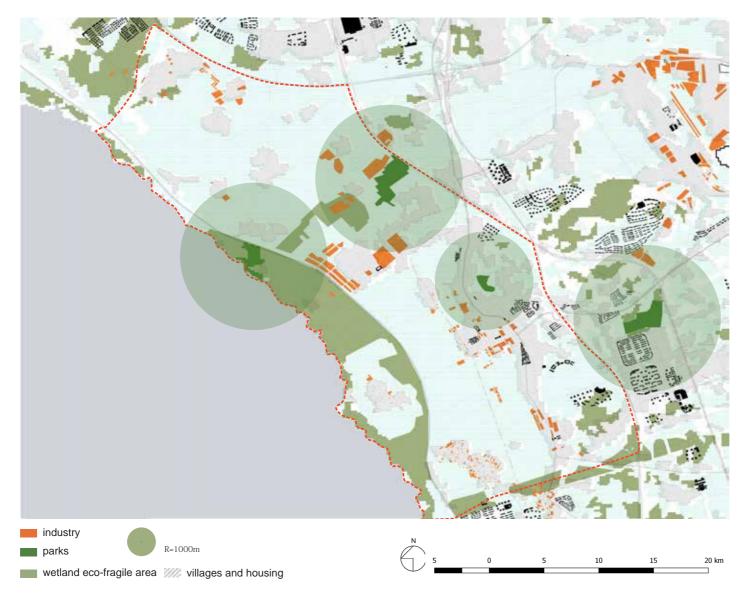




### ACCESSIBILITY ANALYSIS IN BASIN AREA







# EDUCATION SERVICE RANGE OF DOUNAN CLUSTER



### **CONCLUSION- WEAKNESS**

# 1.Family - based planting cannot meet the standards of specialization



80% of the production is still carried out by individual households

# **2.The scattered flower producing areas** resulting in high logistics costs.



# 3. No professional cold chain logistics center in Yunnan province

# 4. Weak research ability and awareness

At least 20%~30% of the profit of the flower industry needs to be paid to the owner of new patent of flowers as a variety royalty, and most of the licensed



6. low public transportation accessibility

7.There is no infrastructure for mechanized agriculture





# CONCLUSION- OPPORTUNITY



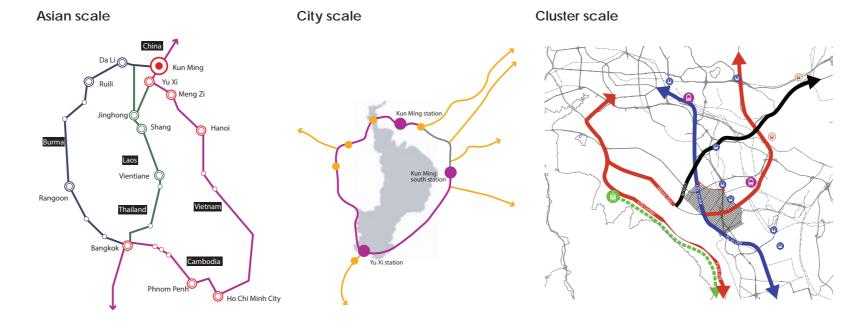
Cooperate with countries with high level of flower planting

# CONCLUSION- OPPORTUNITY



• •

# CONCLUSION- OPPORTUNITY



A gateway region of China to southeast Asia

VISION

• •

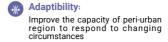
# Towards a knowledge ecosystem





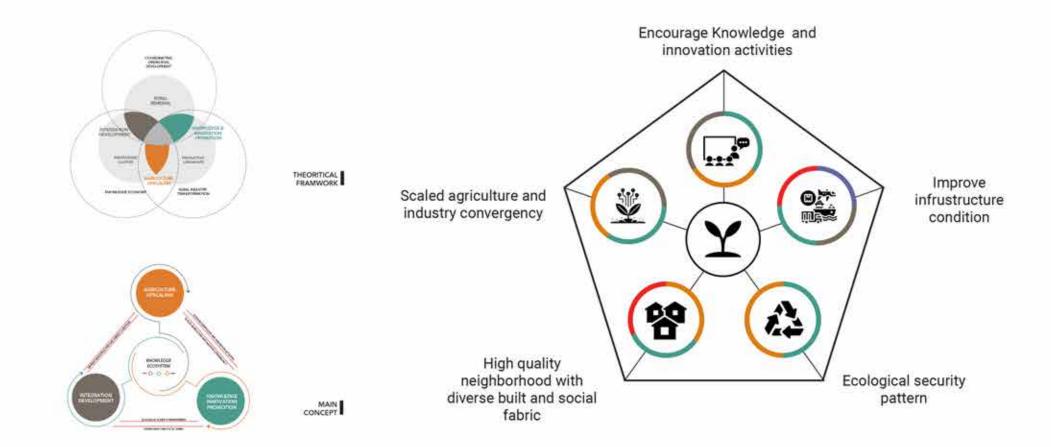






The peri-urban region in Dianchi basin will be a environment sustainable region with high competitivness and diversity, consolidating itselft as a new growth pole of Kun Ming and promoting the coordinating rural-urban development.





# STRATEGY1: Improve infrustructure and amenity condition

#### 1a Transportation system construction

land consolidation

Network with diverse means of transport

Improve logistic condition

### 1b Supplement of education facility

### 1c Supplement of agriculture facility

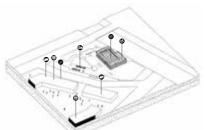
## Implementations of strategy 1

### 1a Land consolidation



Scale of implementation: Peri-urban region Time:Medium Term Starting: in 2 years

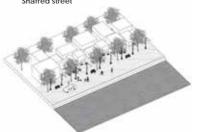
Actor: Government, developer, villager



Scale of implementation: Town Time:Medium Term Starting: in 4 years Actor: Government, developer

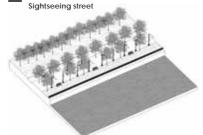
1a Improve logistic condition

1a Network with diverse means of transport



Scale of implementation: village Time: Short Term Starting: 2-4 years Actor: villager, developer

1a Network with diverse means of transport




Scale of implementation: village Time: Short Term Starting: 2-4 years Actor: villager, developer

# 1a Network with diverse means of transport



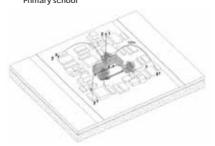
Scale of implementation: Town Time: Short Term Starting: in 2 years Actor: Government, developer

# Network with diverse means of transport



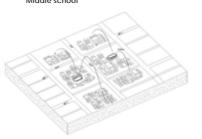
Scale of implementation: Town Time:n Short Term Starting: in 2 years Actor: Government, developer

### Supplement of education facility Primary school




Scale of implementation: Village Time: Short Term Starting: in 4 years Actor: Government, village commission

# Supplement of education facility



Scale of implementation: Town Time: Short Term Starting: 2-4 years Actor: Government

### Supplement of agriculture facility

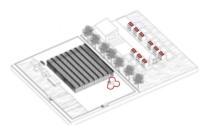


Scale of implementation: Town Time: Short Term Starting: 2-4 years Actor: Government

# STRATEGY2: Ecological security pattern

Energy landscape
 Waste reuse
 Emissions control
 Habitat preservation
 Water managment





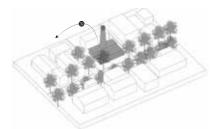
Scale of implementation: Town Time:Medium Term Starting: 4-8 years Actor: developer, villager

### 2a Energy landscape



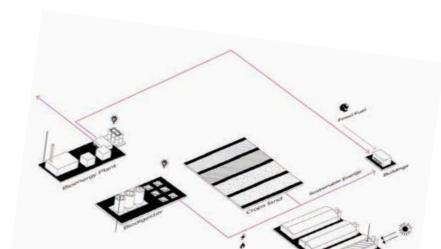
Scale of implementation: village Time:Medium Term Starting: 4-8 years Actor: villager

### 2c Emissions control

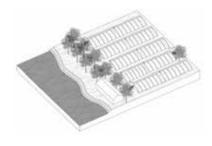


Scale of implementation: village Time: Short Term Starting: 2-4 years Actor: villager, developer, government

### 2b Waste reuse Energy circular

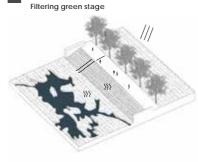


### 2d Habitat preservation



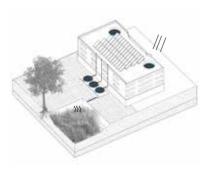
Scale of implementation: Peri-urban Time: Long Term Starting: in 2 years Actor: Government, developer, villager

## e Flooding control



Scale of implementation: Town Time:n Short Term Starting: in 2 years Actor: villager

### 2e Water managment

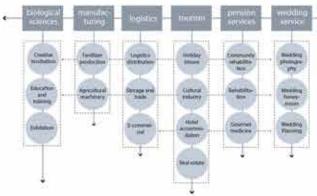


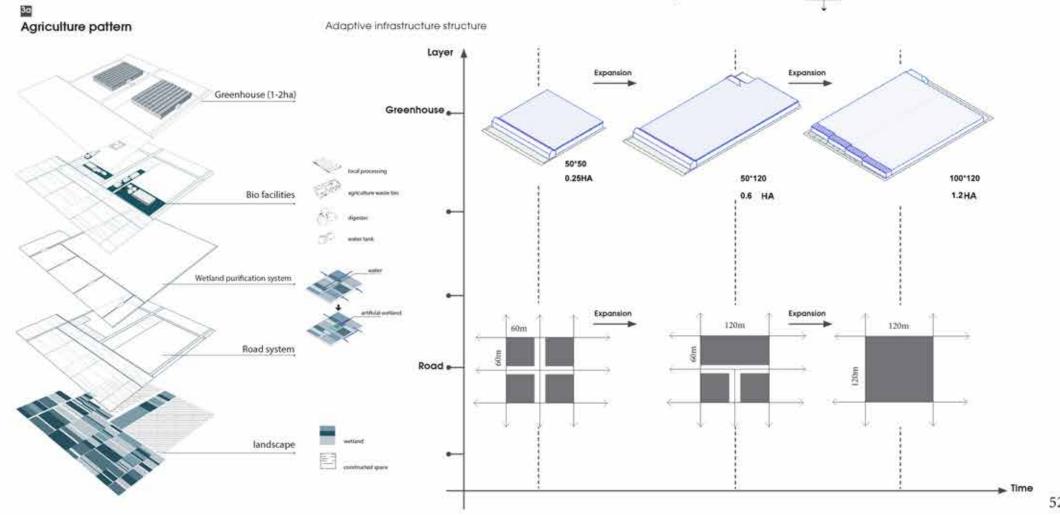
Scale of implementation: Village Time: Short Term Starting: 2-4 years Actor: villager Scale of implementation: Village Time: Short Term Starting: In 5 years Actor: Government, village commission

# STRATEGY3: Scaled agriculture and industry convergency

# land consolidation Land circulation model industry convergency Industrial chain extension branding training

# Industry convergency





### $\bullet \bullet \bullet$

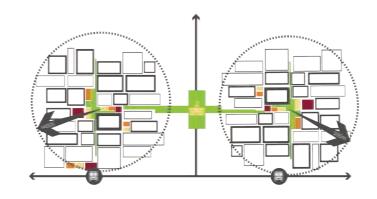
# High quality neighborhood with diverse built and social fabric Encourage Knowledge and innovation activities

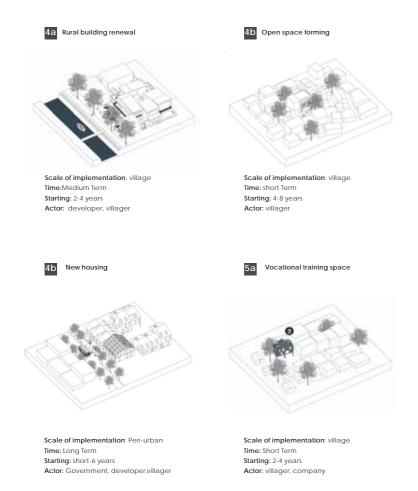
Rural industry renewal
Rural self-orgnised renewal
rural self-orgnised renewal
new block construction

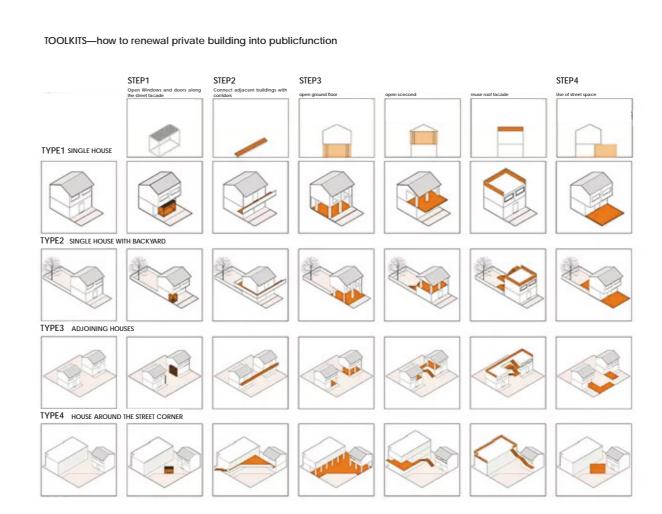
Stimulate innovation activities provide education facilities public event

sb policies

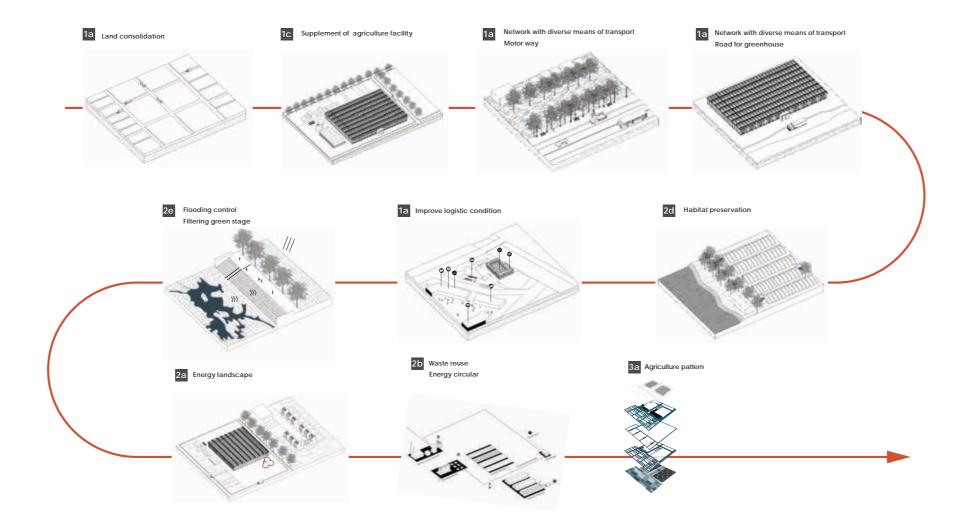
tax burden shift cooperation & eliminating barriers startsup company incubator







# ON CLUSTER SCALE





# **Dounan cluster**

### ••••

# Tansportation system of Dounan cluster



1a Land consolidation



Scale of implementation: Peri-urban region

Time:Medium Term

Starting: in 2 years

Actor: Government, developer, villager

Network with diverse means of transport

Motor way



Scale of implementation: Town

Time: Short Term Starting: in 2 years

Actor: Government, developer

### **EDUCATION FACILITIES OF DOUNAN CLUSTER**



1b Supplement of education facility Middle school



Scale of implementation: Town Time: Short Term Starting: 2-4 years Actor: Government

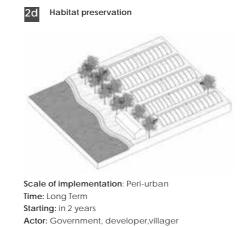
primary school R=500mmiddle school R=800m

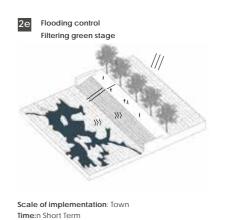


### •••


### ECOLOGY SYSTEM OF DOUNAN CLUSTER





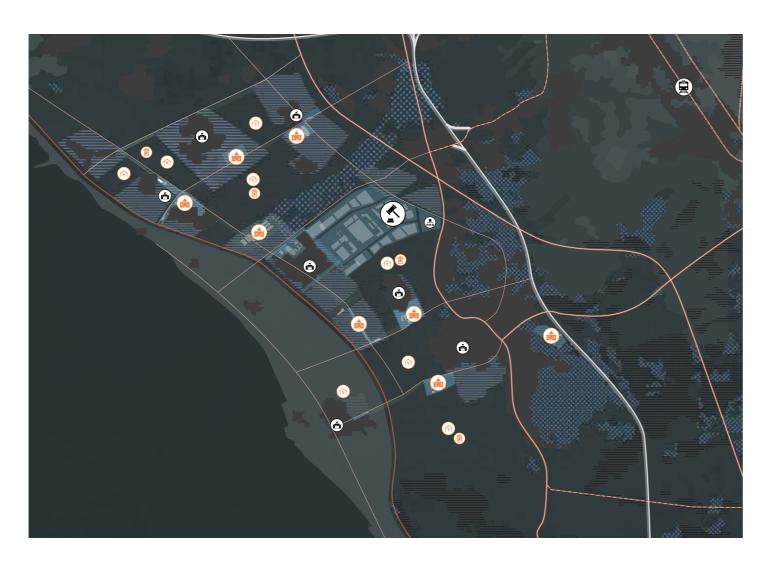


Starting: in 2 years Actor: villager

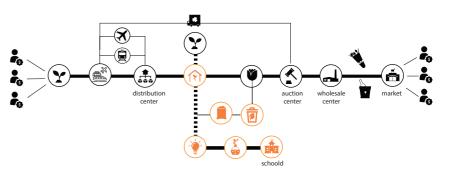


### ••••

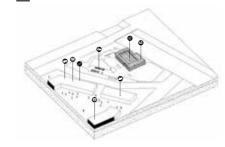
# Industry convergency in Dounan cluster



# Industry convergency



## 1a Improve logistic condition



Scale of implementation: Town Time:Medium Term Starting: in 4 years Actor: Government, developer



### NEIGHBORHOOD AREA OF DOUNAN CLUSTER



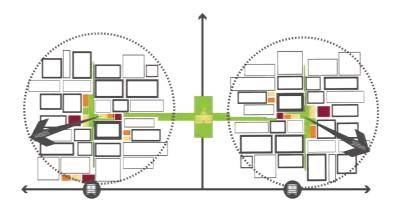
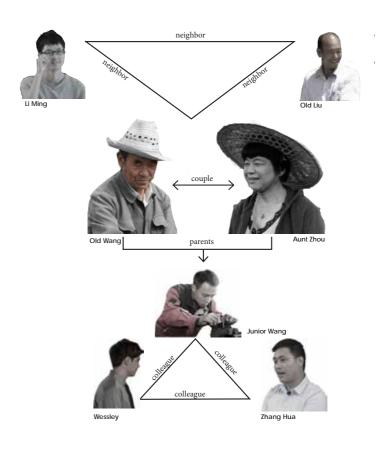


Figure 7.5 Neighborhood layout of Dounan cluster



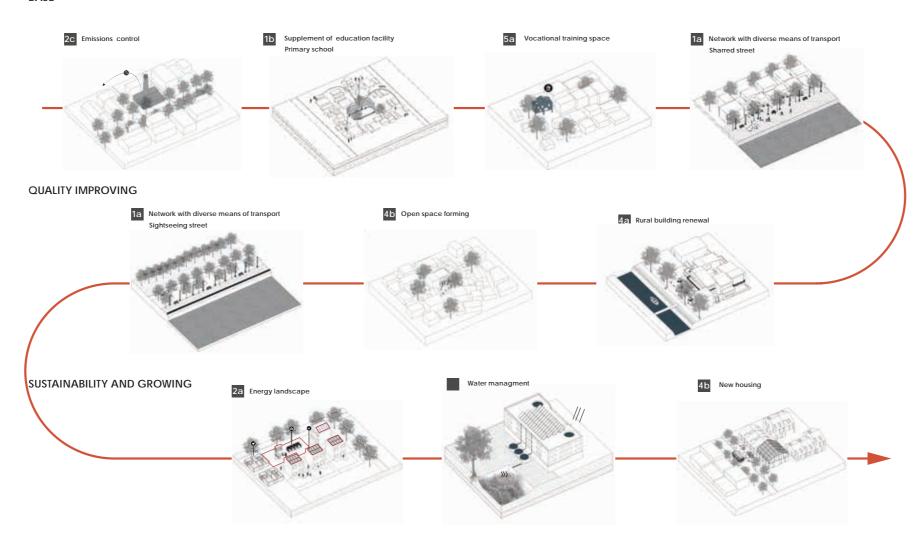


# Jiangwei village

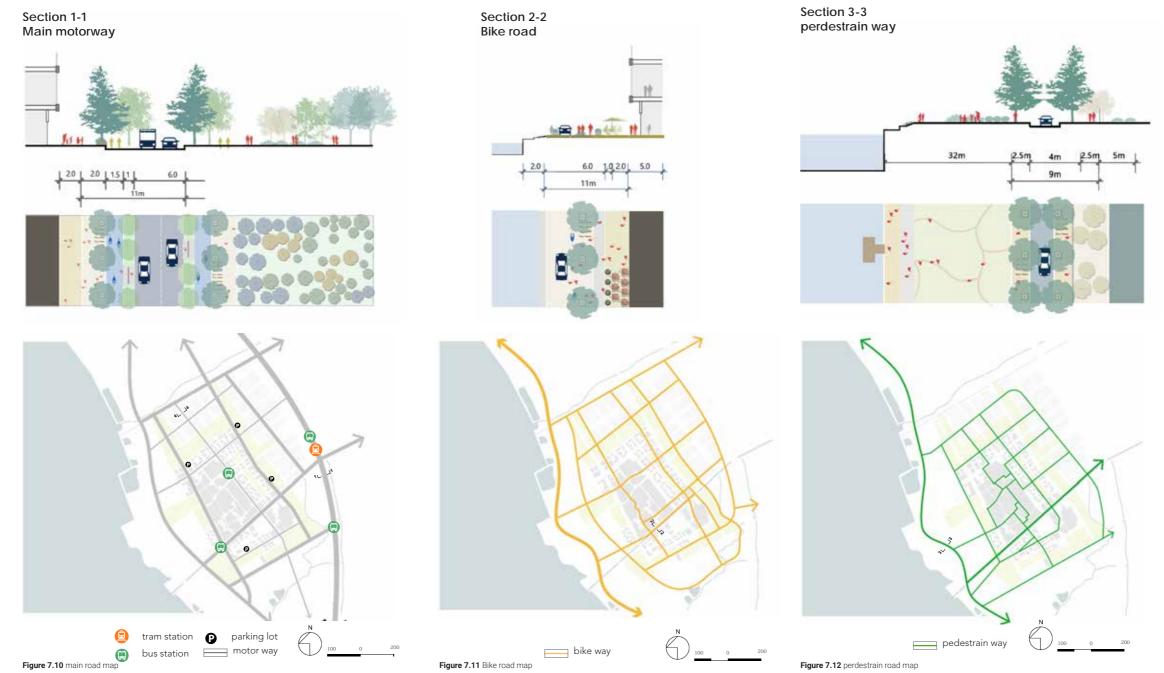


# ON VILLAGE SCALE

### BASE



# IMPLEMENTATION: Improve infrustructure and amenity condition



### IMPLEMENTATION: water managment and flooding control

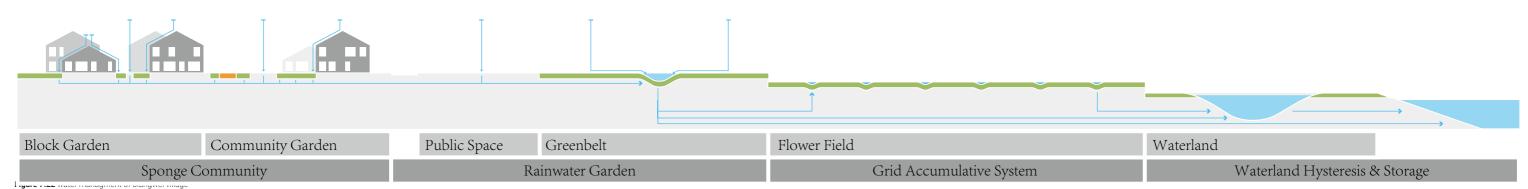


a level I rainwater collection and management system, collect and transport rainwater through underground pipes to level II Cannal.

To block, and the community as the carrier, using Porous Paving and Green space design, The green space between the production area (greenhouse) and the living area is used as the Large areas of Grid drainage systems combine with flower fields to form accumulative avoid excessive accumulation of rainwater in block garden and Community Garden. Form carrier to construct the natural drainage system combined with the rainwater garden. The natural surface is used to collect surface rainwater into the continuous ecological cannal surrounding the village. Cannal will also receive rainwater from pipes in the community. Undertake regulation and storage function.

zones, and receive some of the rain from Cannal. The grid channel is used to increase the distance of stormwater runoff and reduce the runoff speed to alleviate the rapid rise of water level caused by huge precipitation. The rainwater is also used to irrigate farmland.

Using the wetland topography of the lakeshore to construct a large area of ponds to store most of the rain water, avoid the burden of heavy rainfall on lakes caused by heavy rainfall over short periods of time or prolonged periods of continuous rainfall.



# Year of 2022



Old Wang Farmer 46 Years old



Aunt Zhou (Old Wang's wife)
Farmer
44 Years old

# Year of 2022



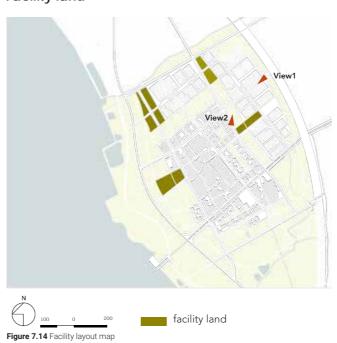
Zhang Hua Yong entrepreneur

Old Liu
Village Committee representative

# Road for greenhouse



Facility land



Year of 2022



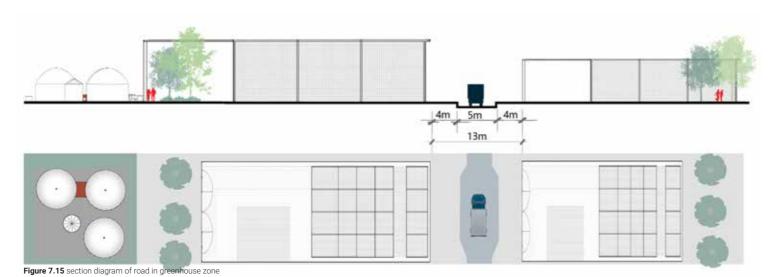
Zhang Hua Entrepreneur



Old Wang Farmer 46 Years old

## section4-4 agriculture road

Figure 7.13 road in greenhouse zone



# workshops & school



# Year of 2022



Old Wang Farmer 46 Years old

# Process of productive zones

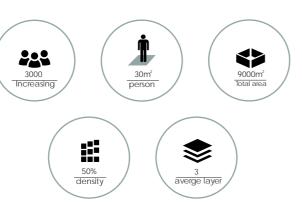




### ••••

# New housing

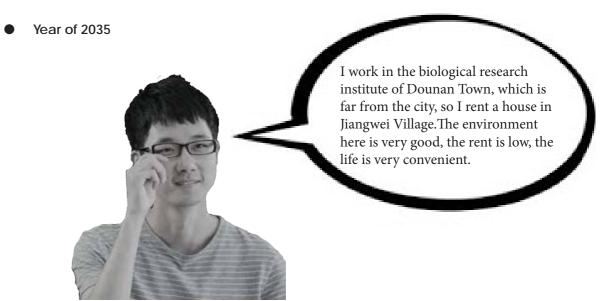
# What is the size of new community?



### Who will live here?

Unpredictable popullation change

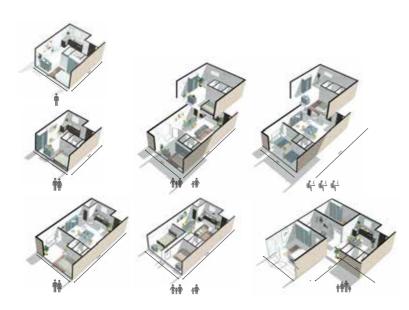




Biotechnology Researcher Li Ming 28 Years old

# Prefabricated modules housing

What will your home look like? apartment with flexibility to increase or decrease space





Biotechnology Researcher Lee 28 Years old

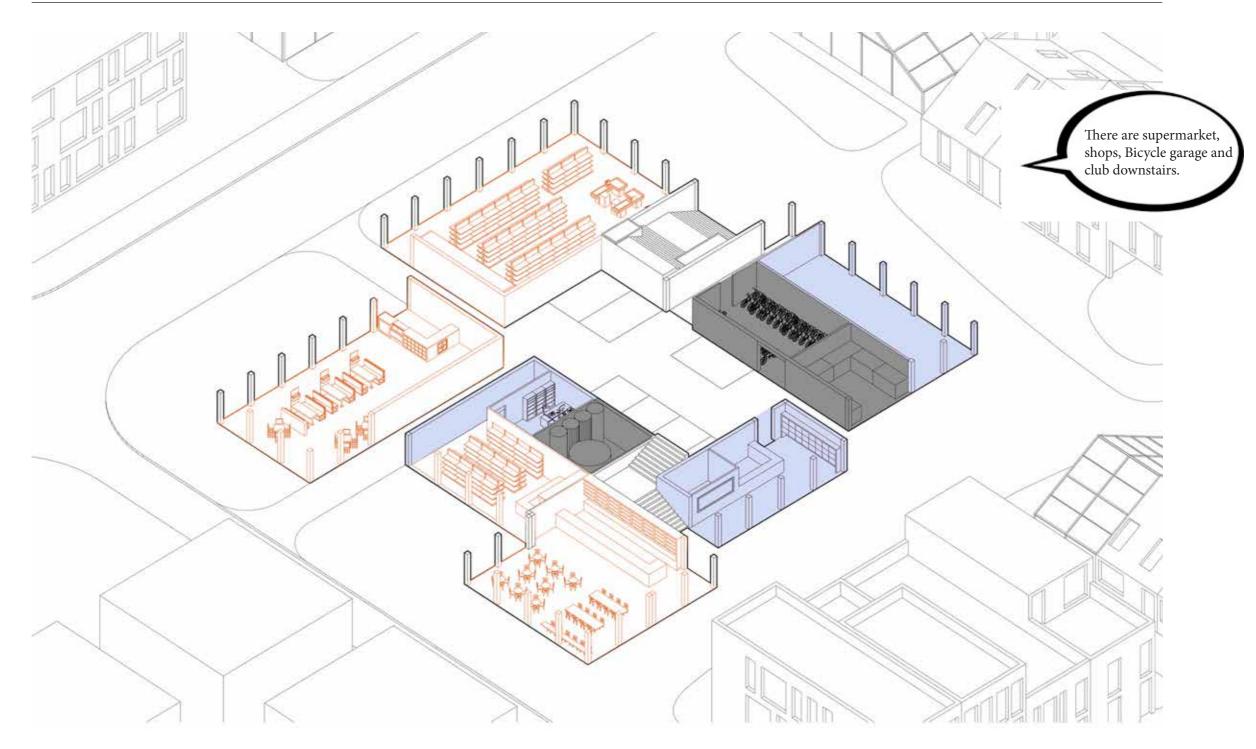


### Where are the new blocks?

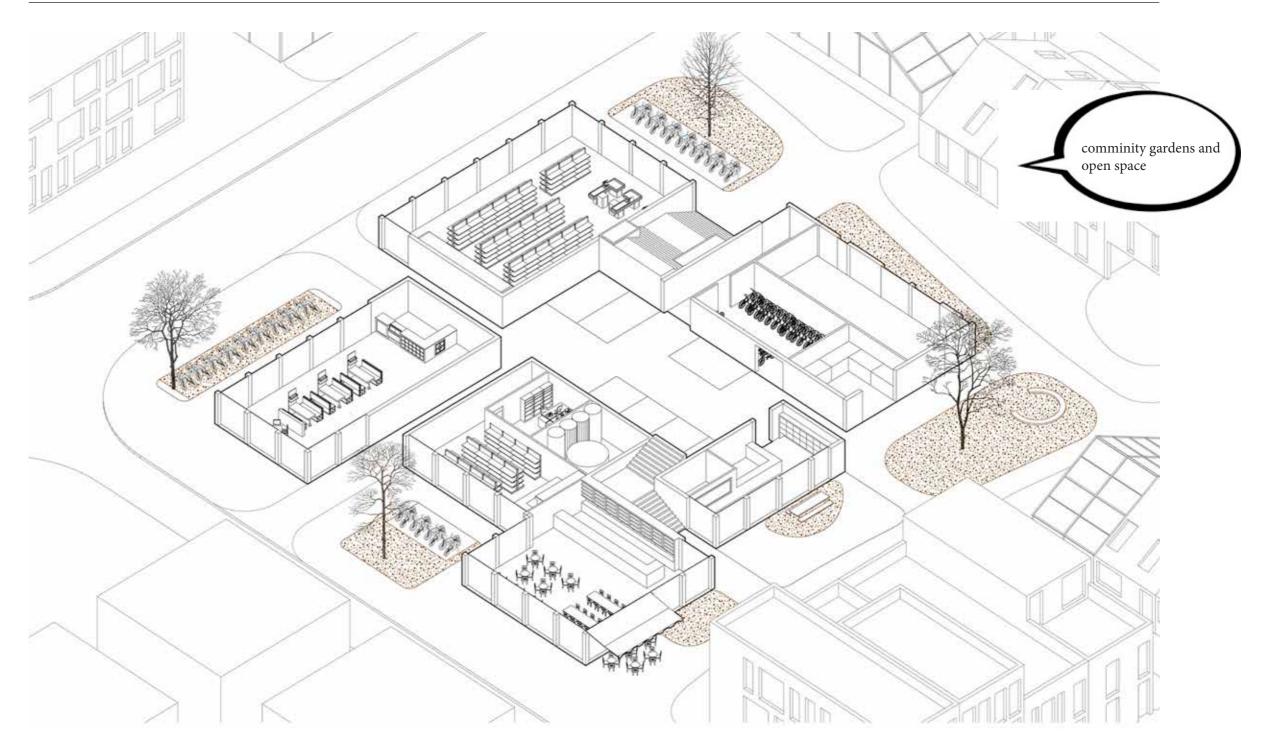




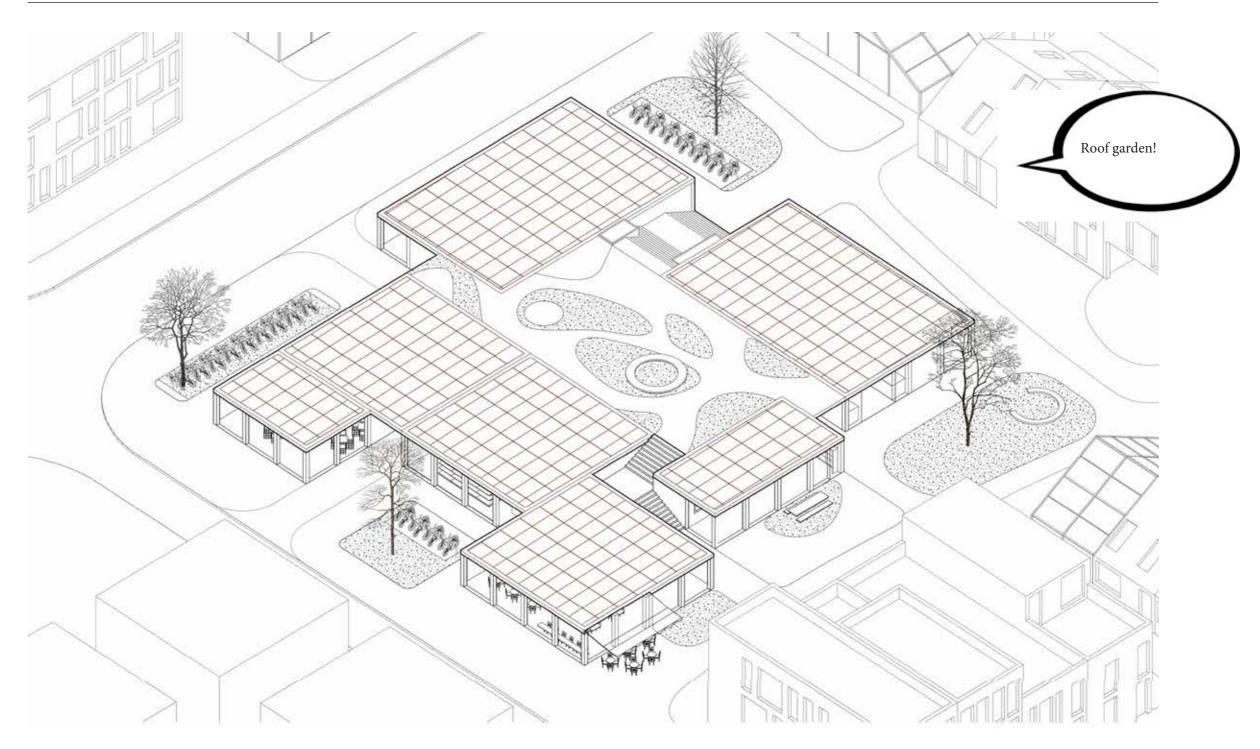




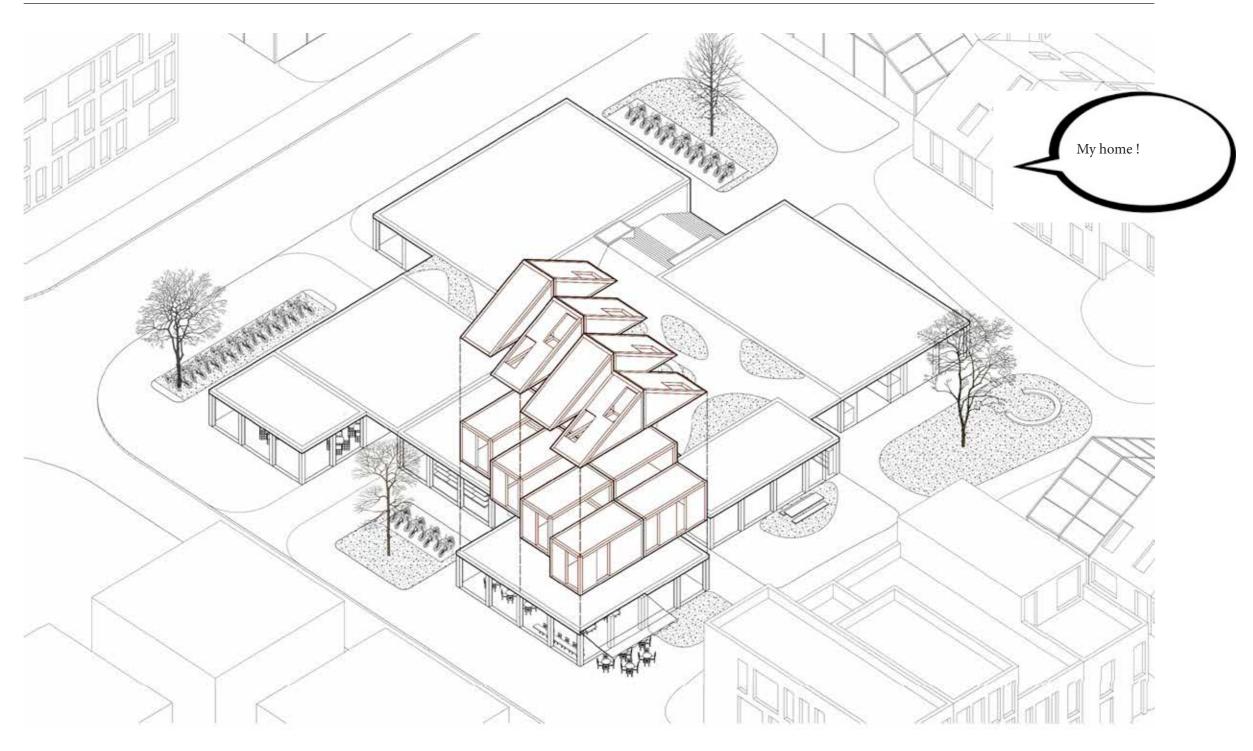































## factoory & company





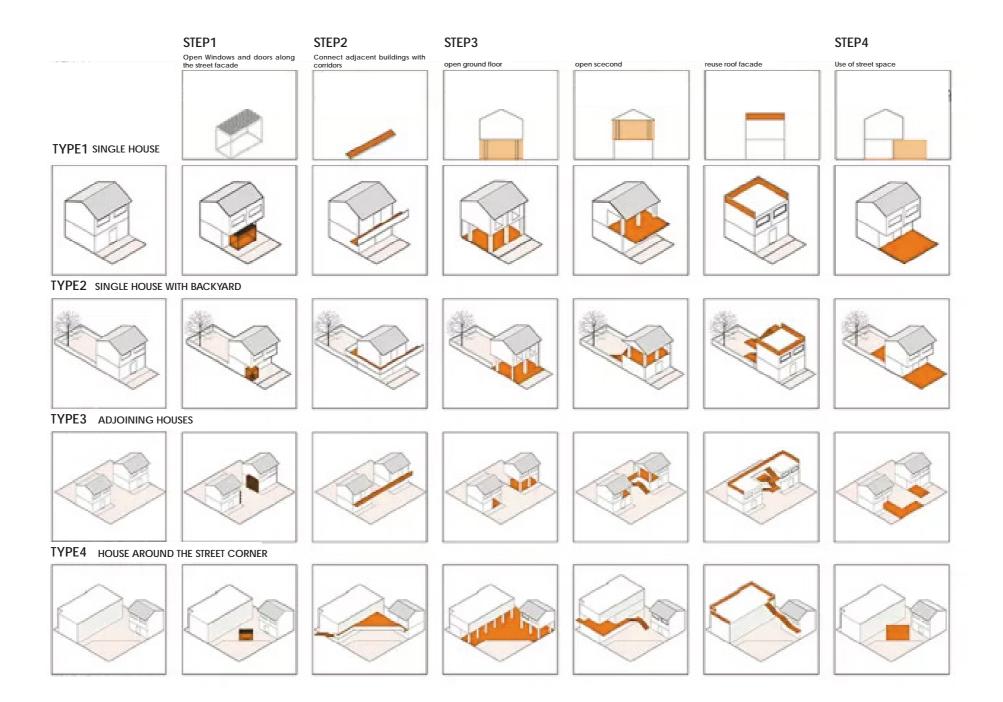








### TOOLKITS—how to renewal private building into publicfunction



DEIGN & PLANNING TEST





## factoory & company



### Year of 2028




Junior Wang skillered worker & machinist 25 Years old





### Year of 2042







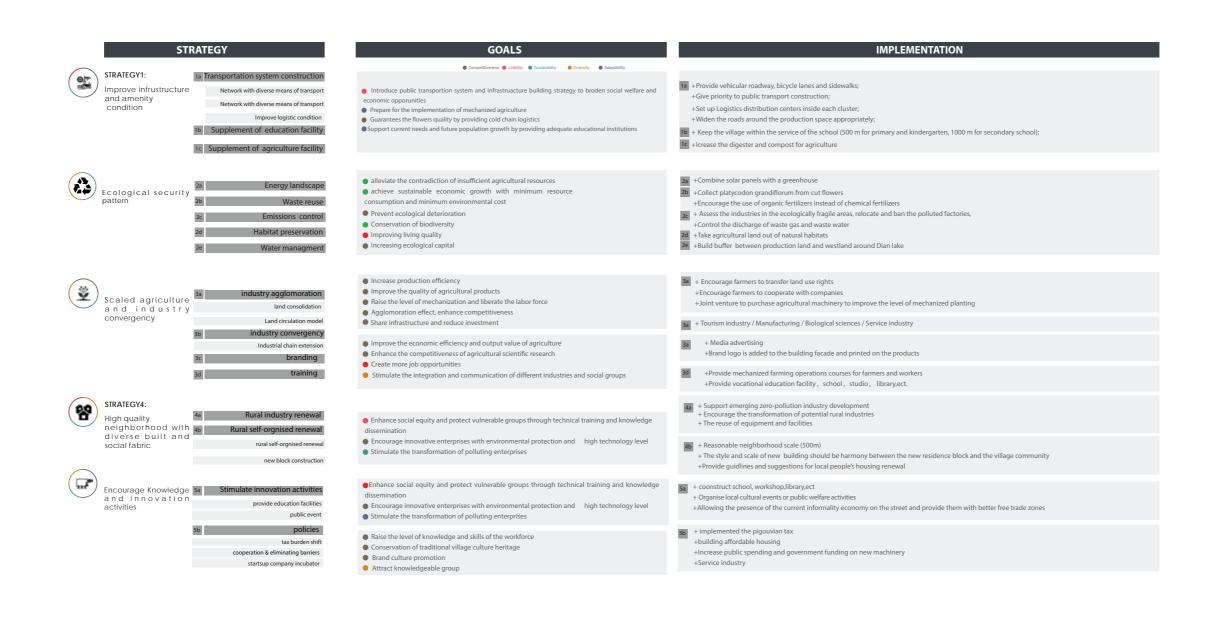




#### Indacator

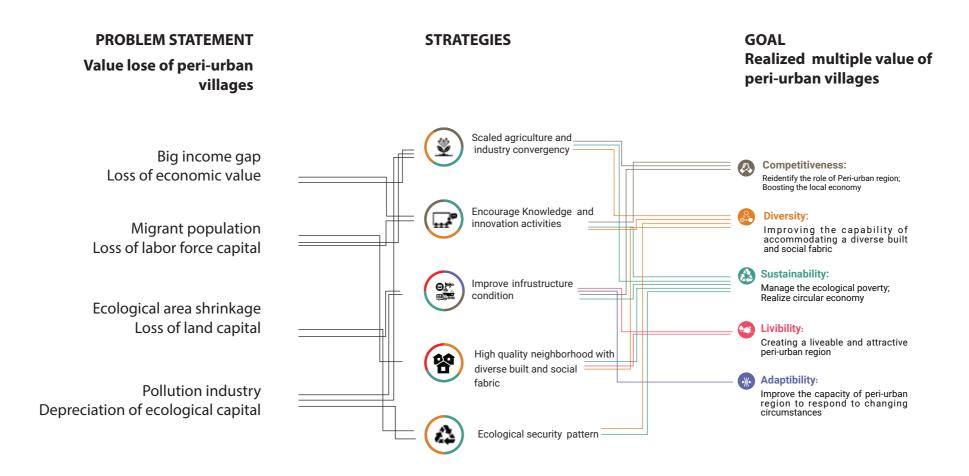




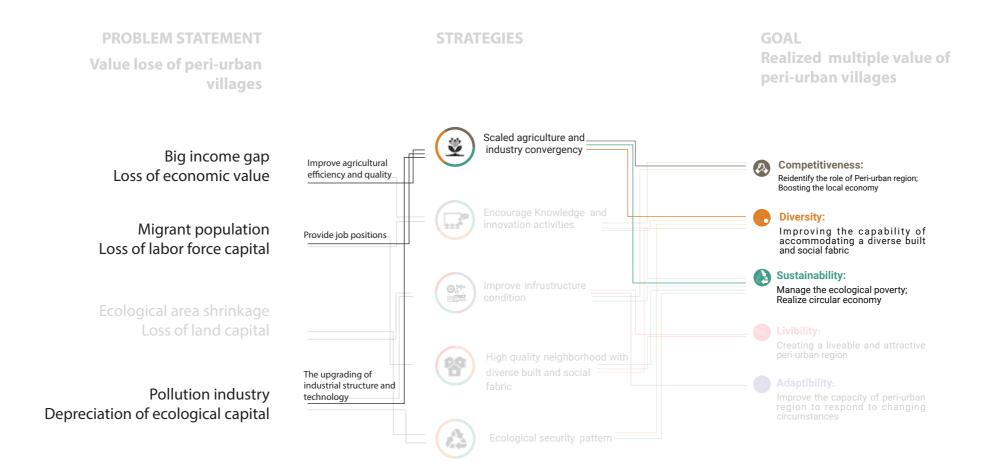


#### **RESEARCH QUESTION:**

How to reinvent peri-urban region in Dianchi Basin by promoting industrial upgrading and knowledge economy in order to achieve the coordinating urban-rural development?







Reflection

# scenario planning

### 1.The key issues

Industry clusters promotion

## 2.Driving force

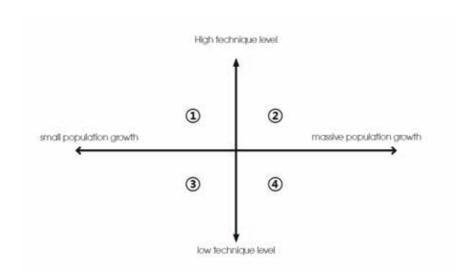
- 1.funding
- 2.policy
- 3.behaviour and willing of the citizens
- 4. change of population
- 5. Technique upgrading
- 6. Homogeneous competition
- 7. Construction of railway
- 8. Construction of Cheng Gong new town

#### Importance and uncertainty level of factors

importance	level of uncertainty		
	high	middle	low
high	645	① ⑦	2
middle	8 3		
low			

CONCLUSION & REFLECTION

## Four scenarios



# **Dou Nan cluster**

as an example

**SCENARIO I:** low tech level / small population growing

**SCENARIO 2**: high tech level / large population

**SCENARIO 3**: low tech level / large population growing

SCENARIO 4: high tech level /small population growing

CONCLUSION & REFLECTION

# Dou Nan cluster- Jiangwei village

as an example

SCENARIO I: low tech level / small population growing

SCENARIO 2: high tech level /small population growing

**SCENARIO 3**: high tech level / large population

**NOT PROMISING** 

**SCENARIO 4:** low tech level / large population growing

### **SCENARIO3**



STAGE 1: The company settled in and the first phase of the greenhouse was gradually established.

community was established, while new public Spaces were created and a second batch of greenhouses were created.



STAGE 2: Population growth brought new hou and the first community was built in the south.



STAGE 4: The greenhouse and living area of the village are basically formed to improve the public act





# Dou Nan cluster- Jiangwei village

as an example

SCENARIO I: low tech level / small population growing NOW

SCENARIO 2: high tech level /small population growing

WISHFUL FUTURE | SCENARIO 3: high tech level / large population **AUCTION & AGRI-TECH HUB** 

CONCLUSION & REFLECTION



SCENARIO I: low tech level / small population growing

SCENARIO 2: high tech level /small population growing PRODUCTIVE AGRICULTURE CENTER


SCENARIO 3: high tech level / large population AUCTION CENTER & AGRI-TECH HUB TOWN



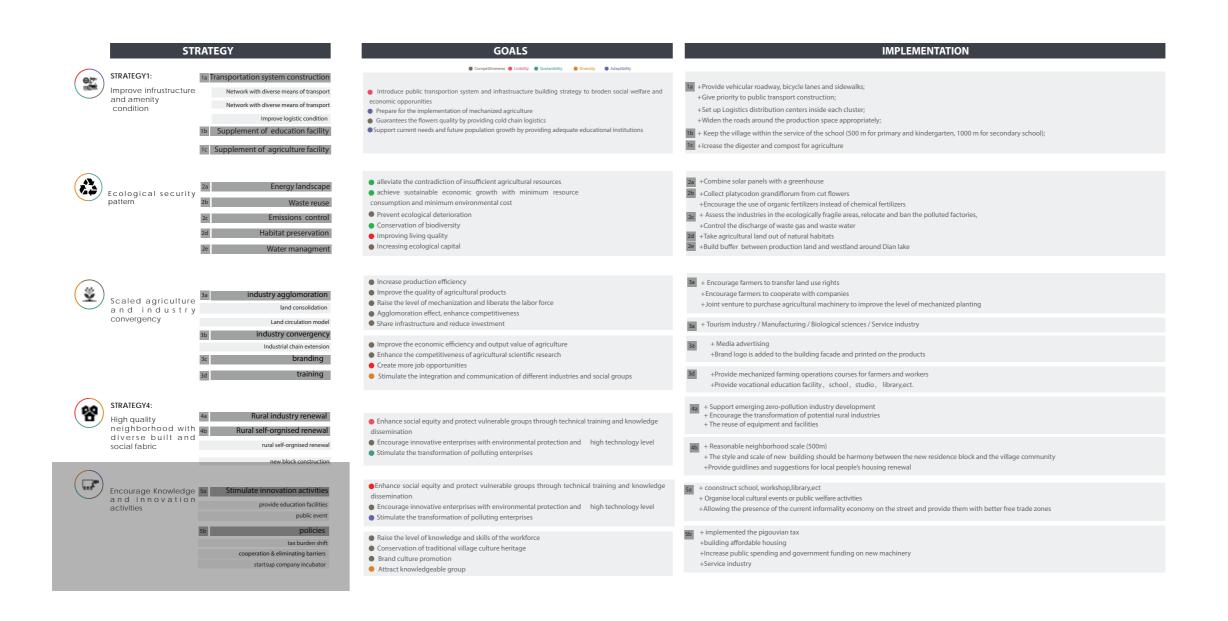
#### Transferability











# transformability

