

Context

Location Why? What?

Research

Main focus Research Inspiration Level up

Concept and design

Urban development Stroke development Structure

Impact

Other locations Quality of life

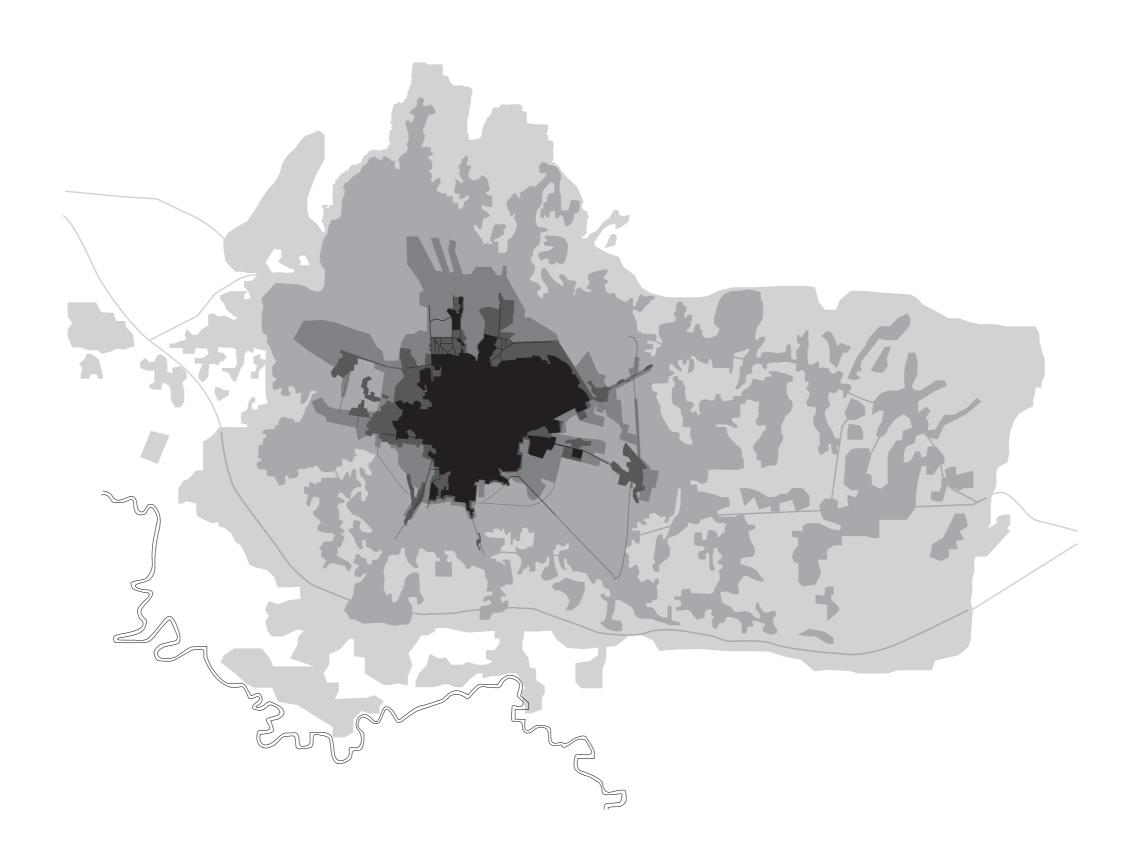
Indonesia



Bandung




Urbanisation



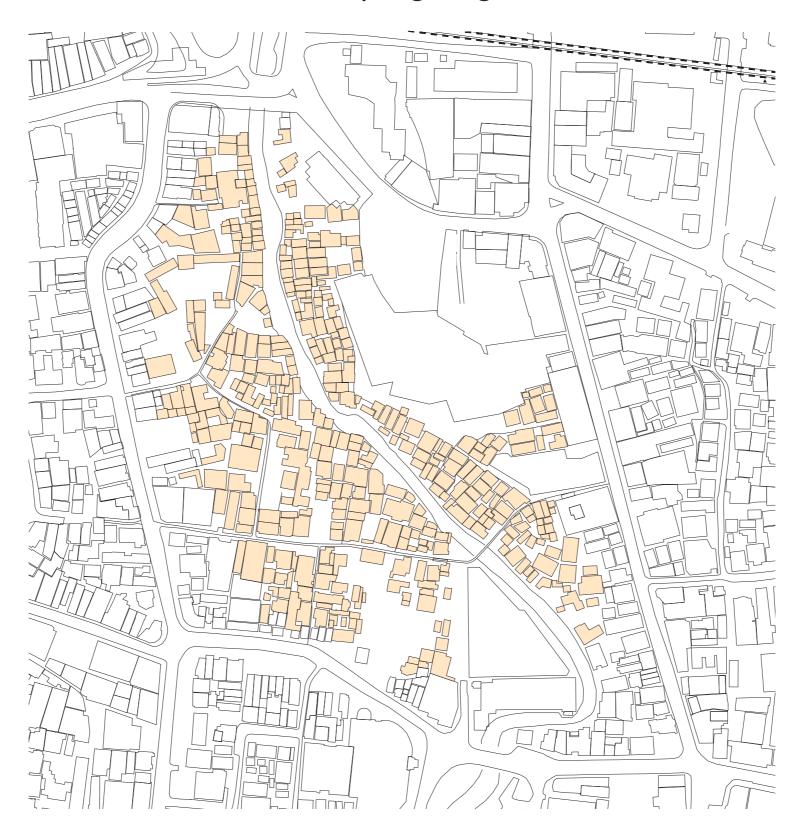
Colonial city centre







Kampong Braga



Kampong: a collection of houses that visibly belong together surrounded by a fence.



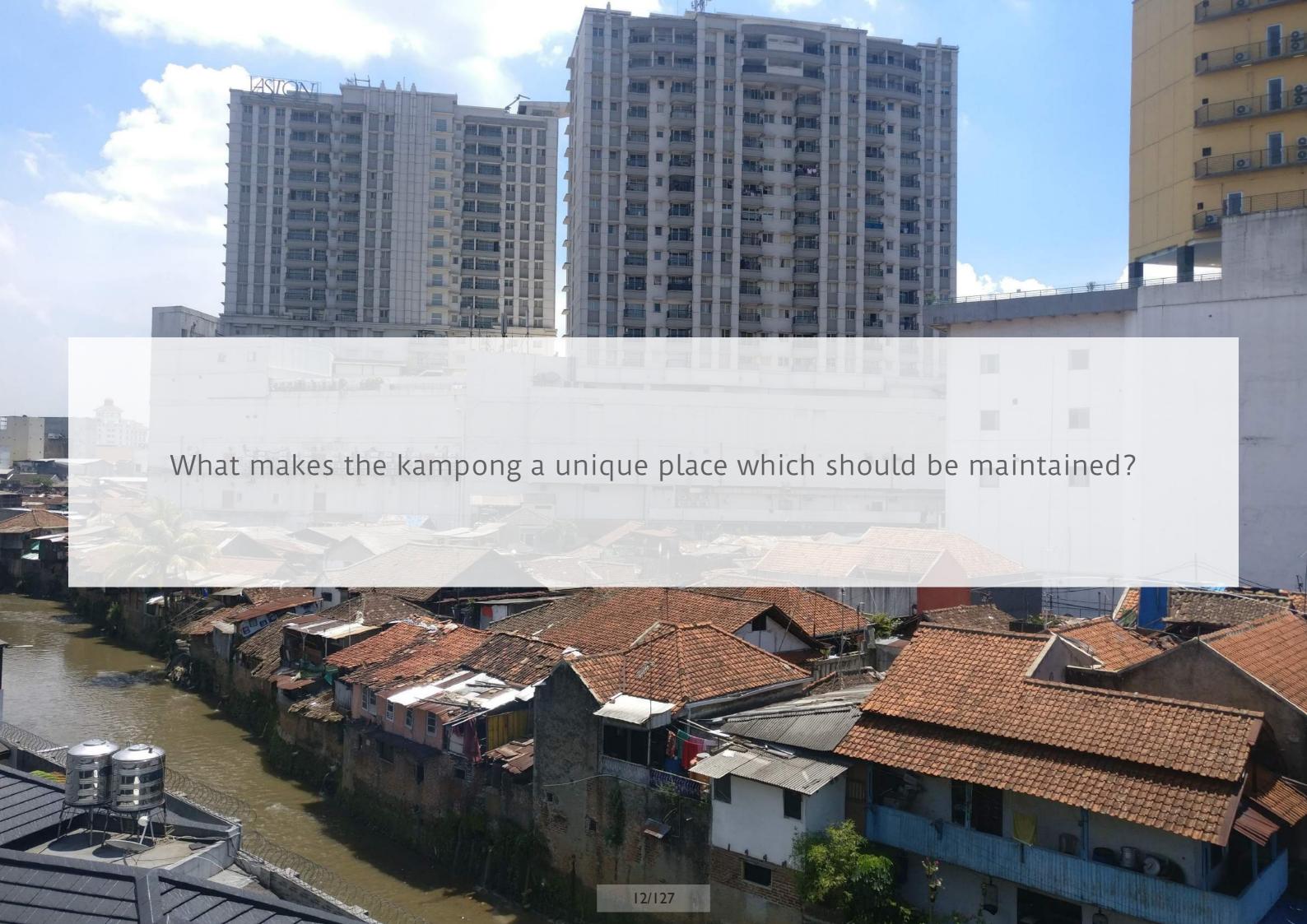
SHARED HERITAGE

Consequence of colonial time

Materials


Urbanization



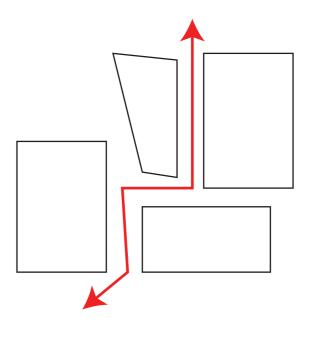




Strong community

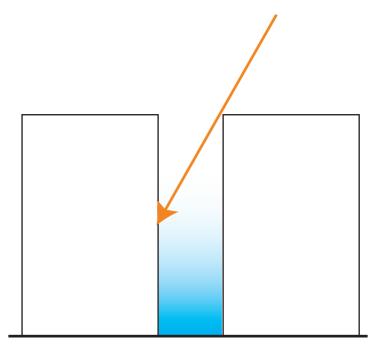



Unique atmosphere



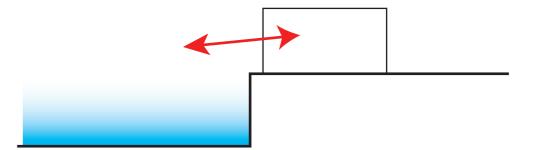


Pleasant climate



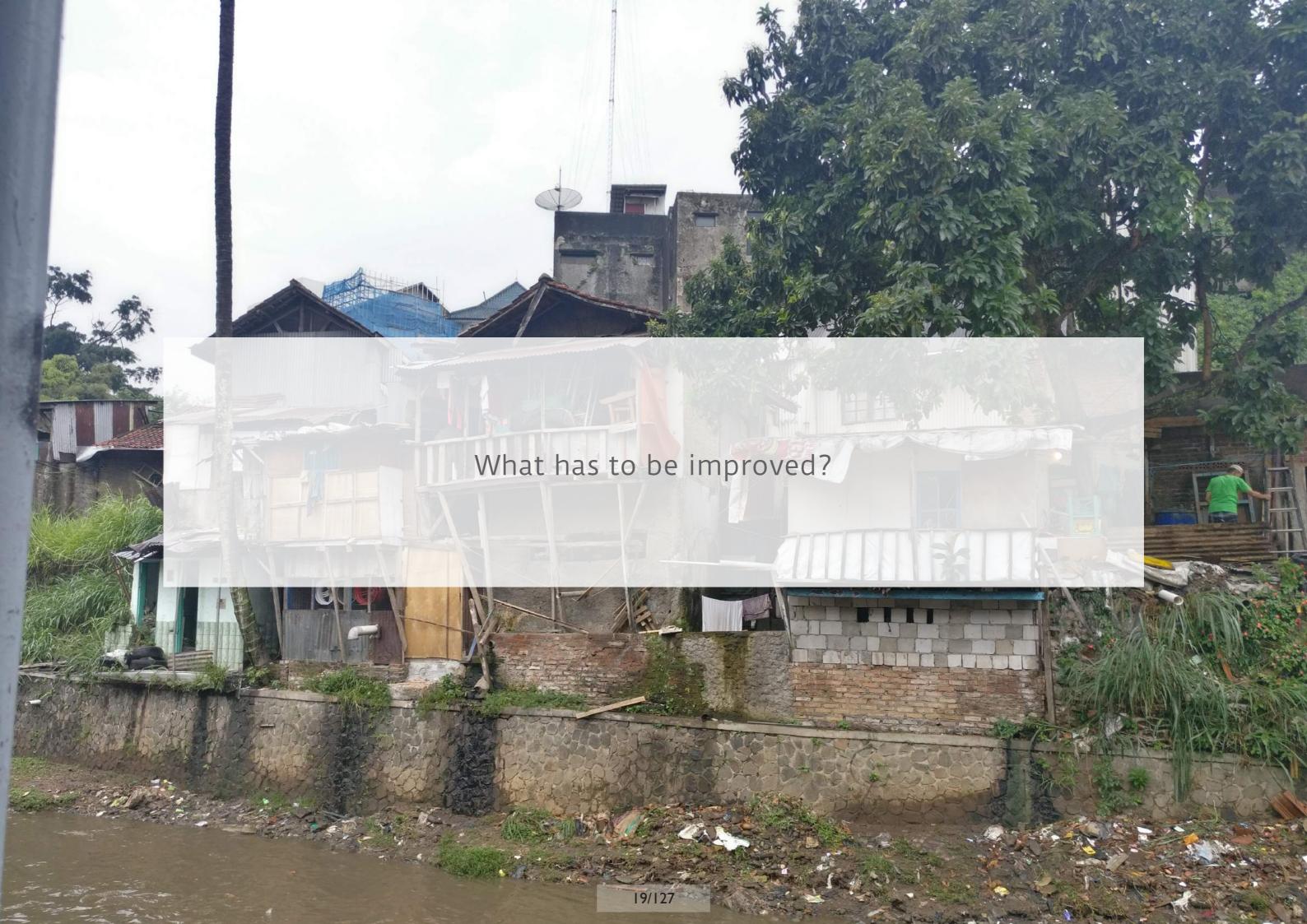


Near the river









Urban

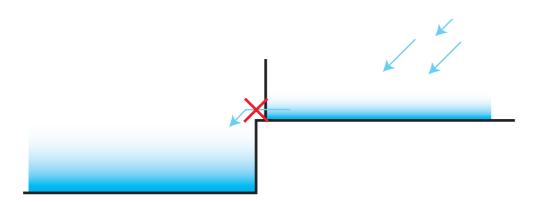
Few public spaces





Urban

Danger of floodings



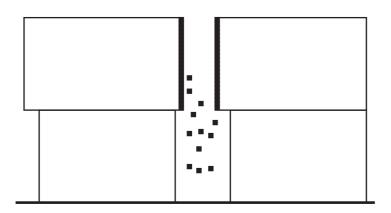


Poorly made houses





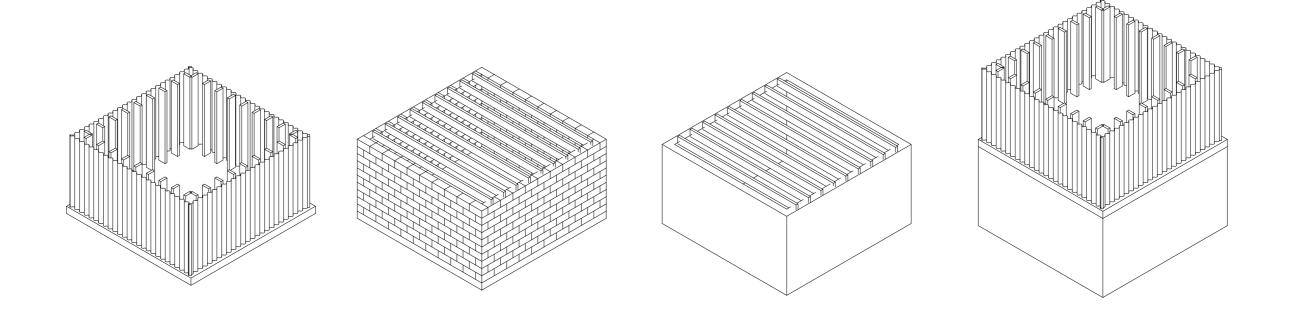
Unsafe enviroment



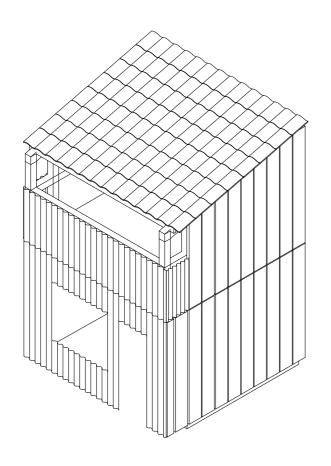




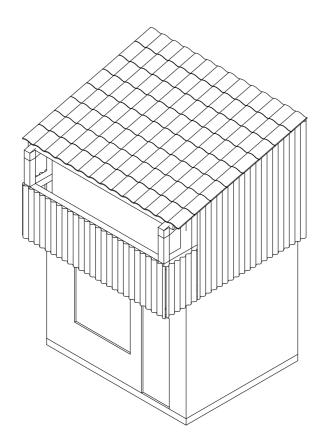
Construction



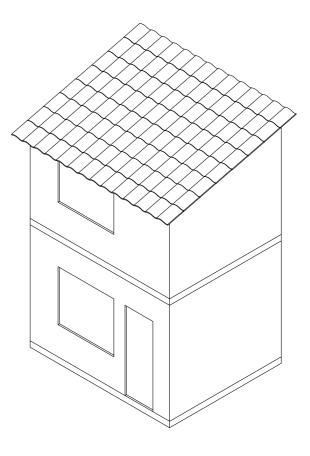
Typologies



Temporary
Timber and sheet metal





Semi-permanent Brick/conrete base and temporary top



Permanent Fully build of brick or concrete

Shop and hierarhy



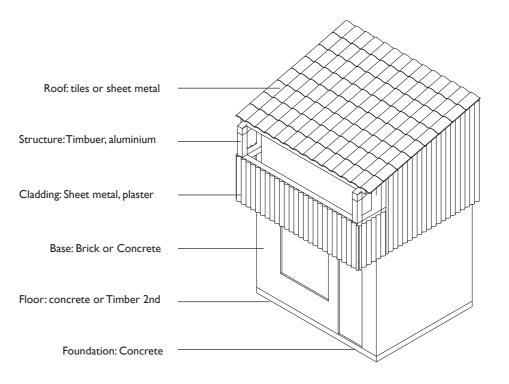








Materials used




Semi-permanent

Most common type

Creativity of the kampong





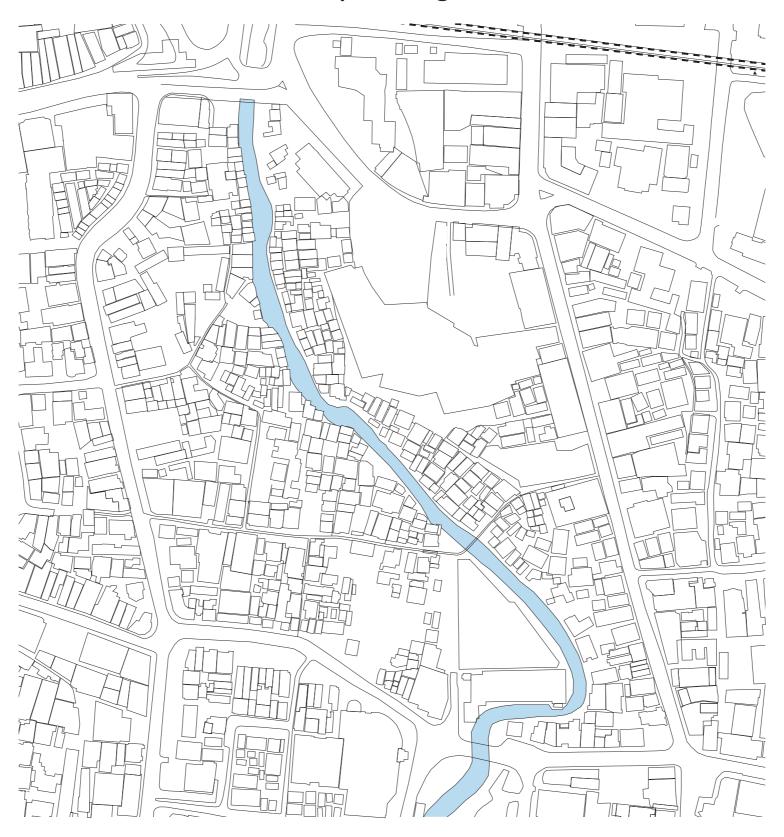






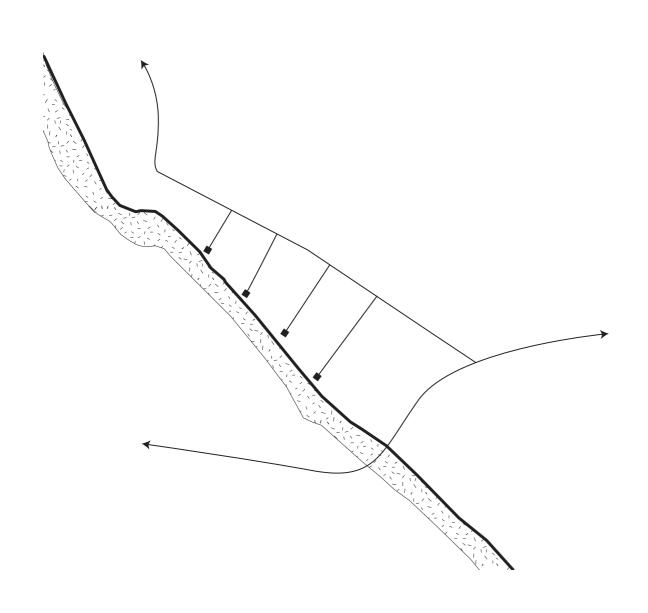


Chikapundung river



Closed to the river







Context

Location Why? What?

Research

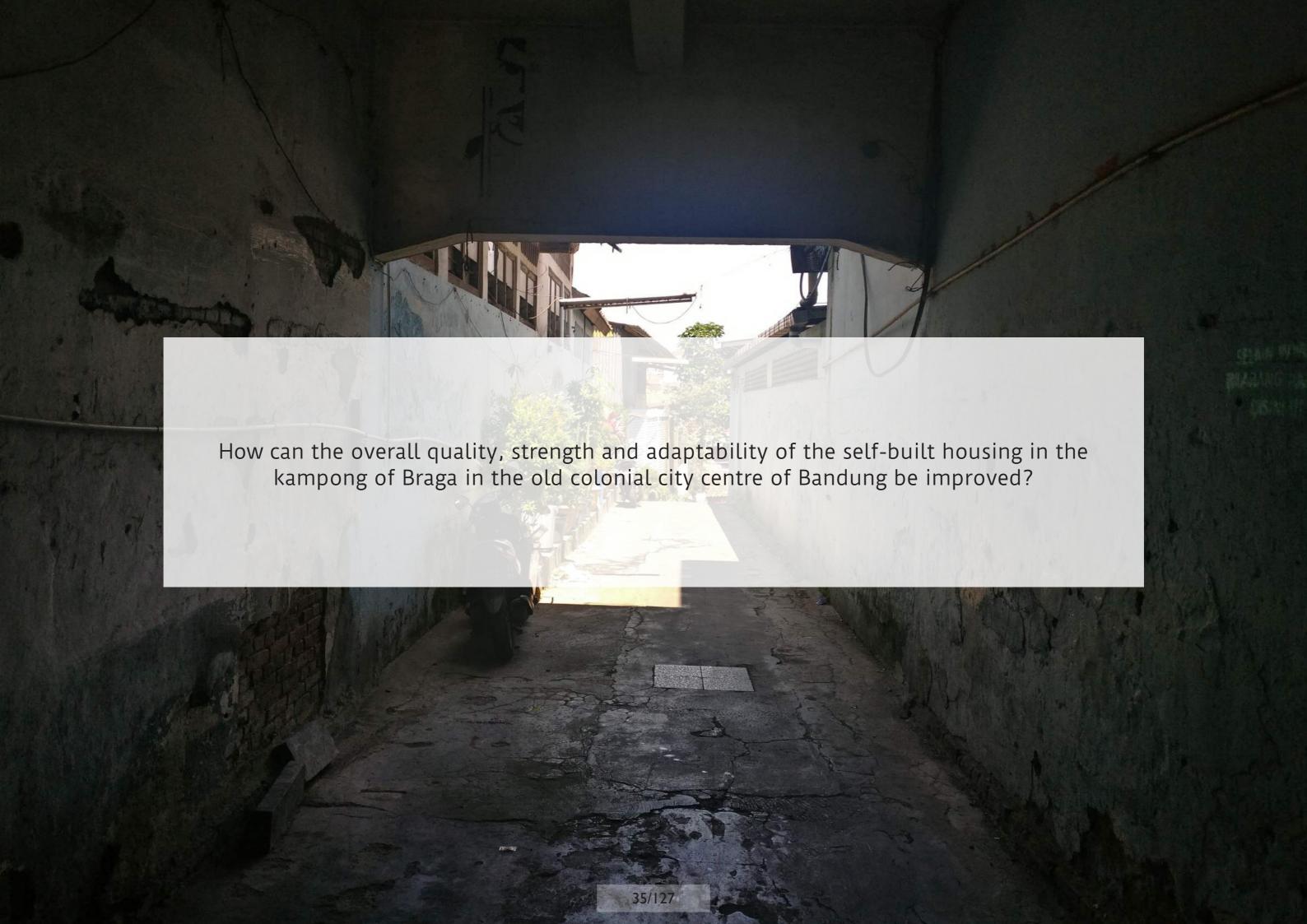
Main focus Research Inspiration Level up

Concept and design

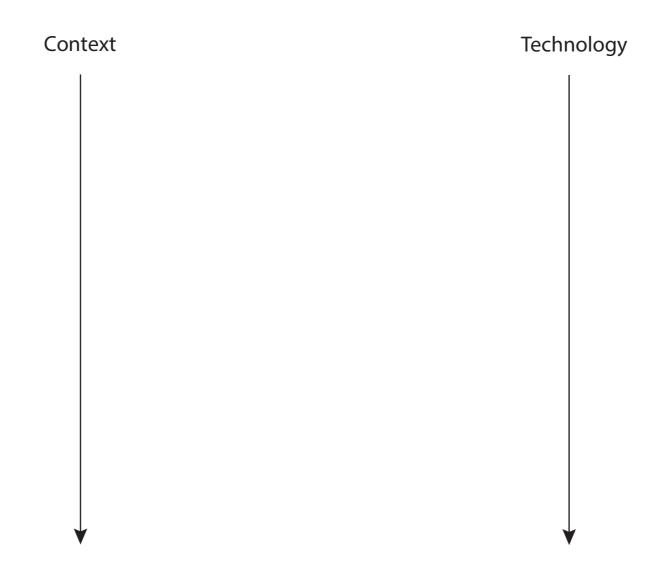
Urban development Stroke development Structure

Impact

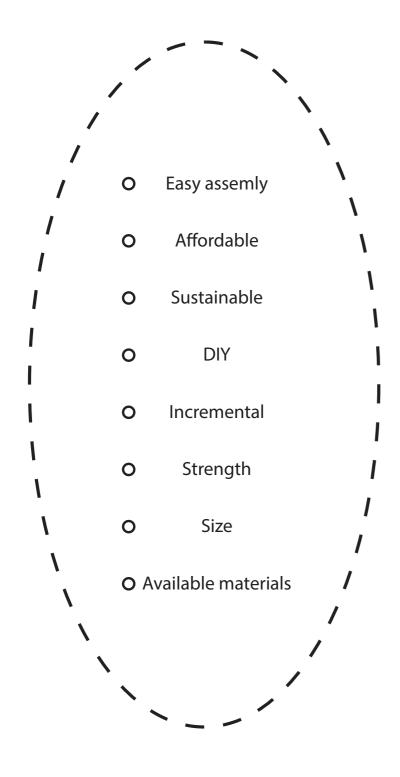
Other locations Quality of life

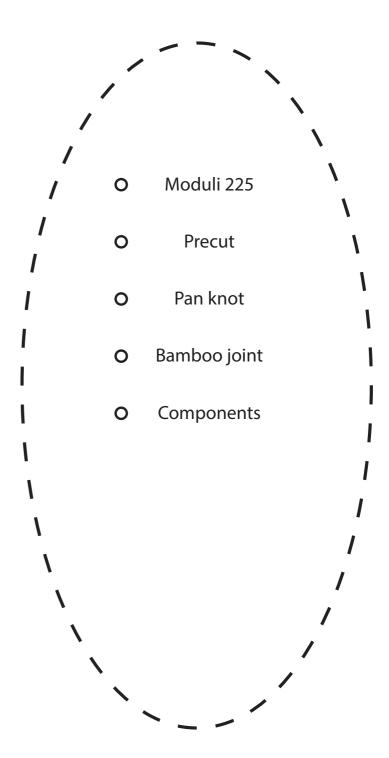


Research methodology

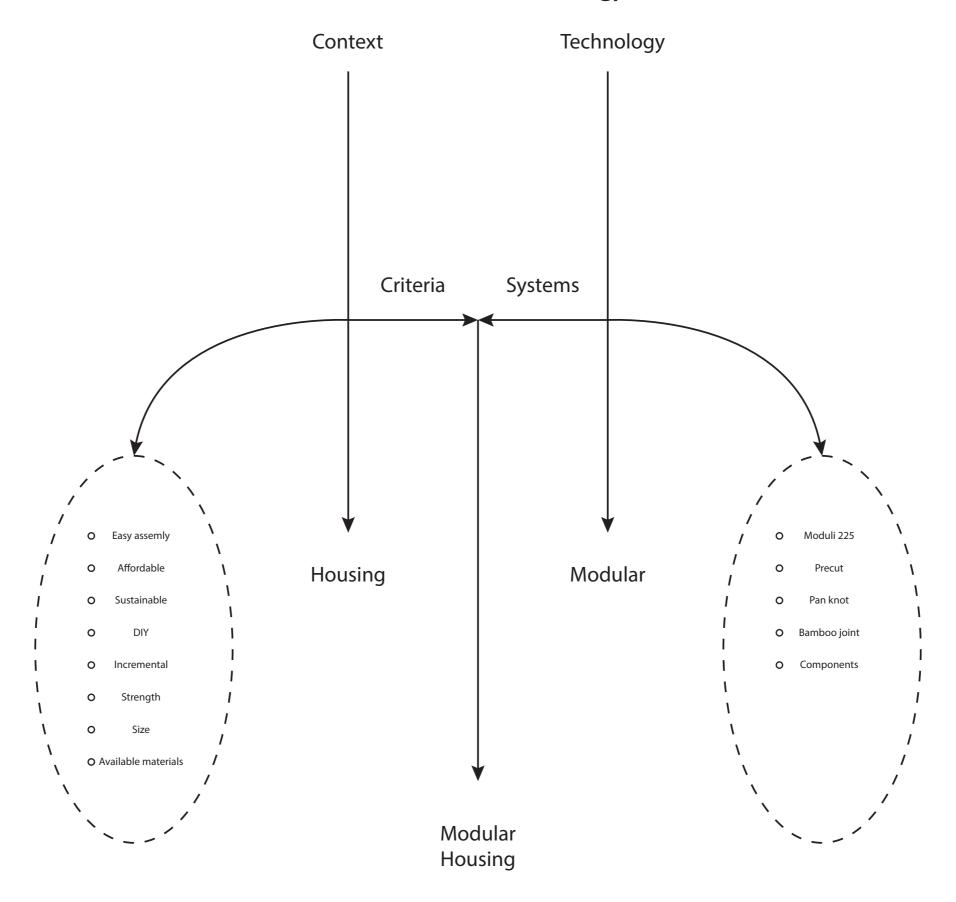


Criteria and systems





Research methodology

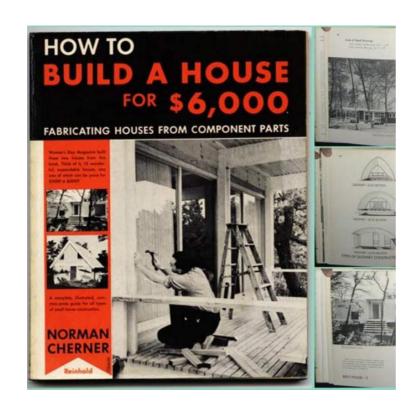


Modular systems











Design matrix

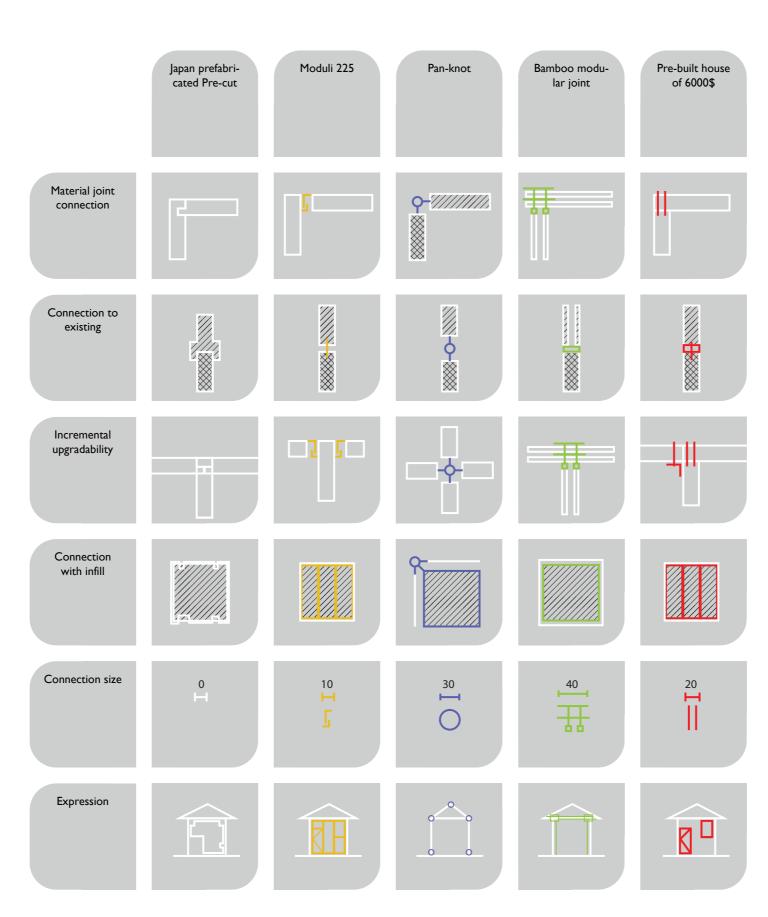




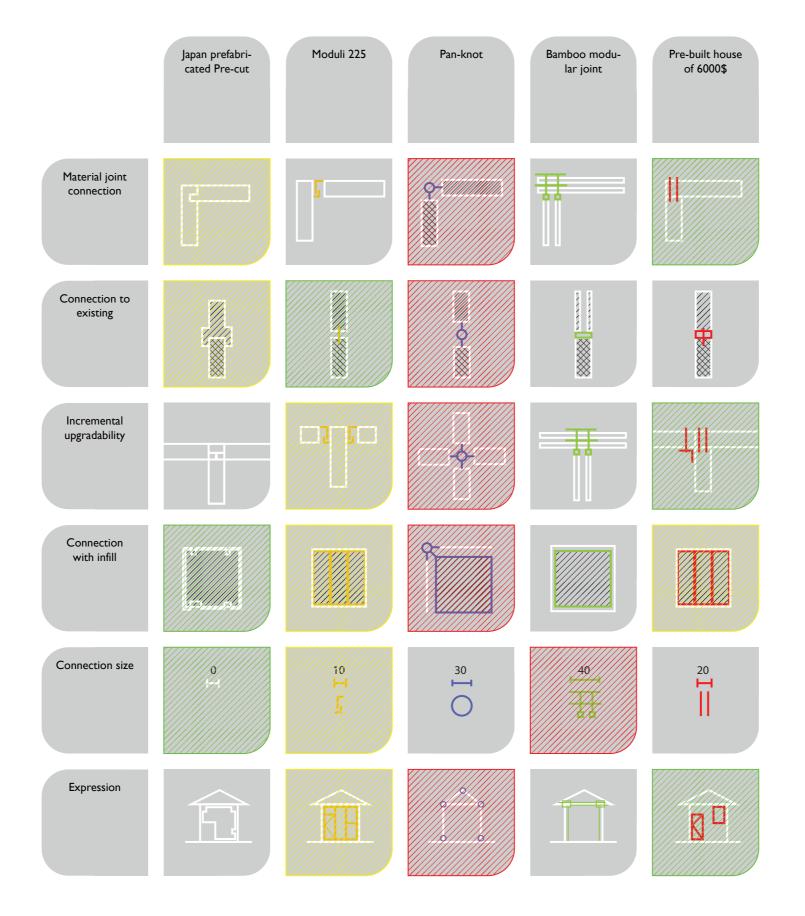




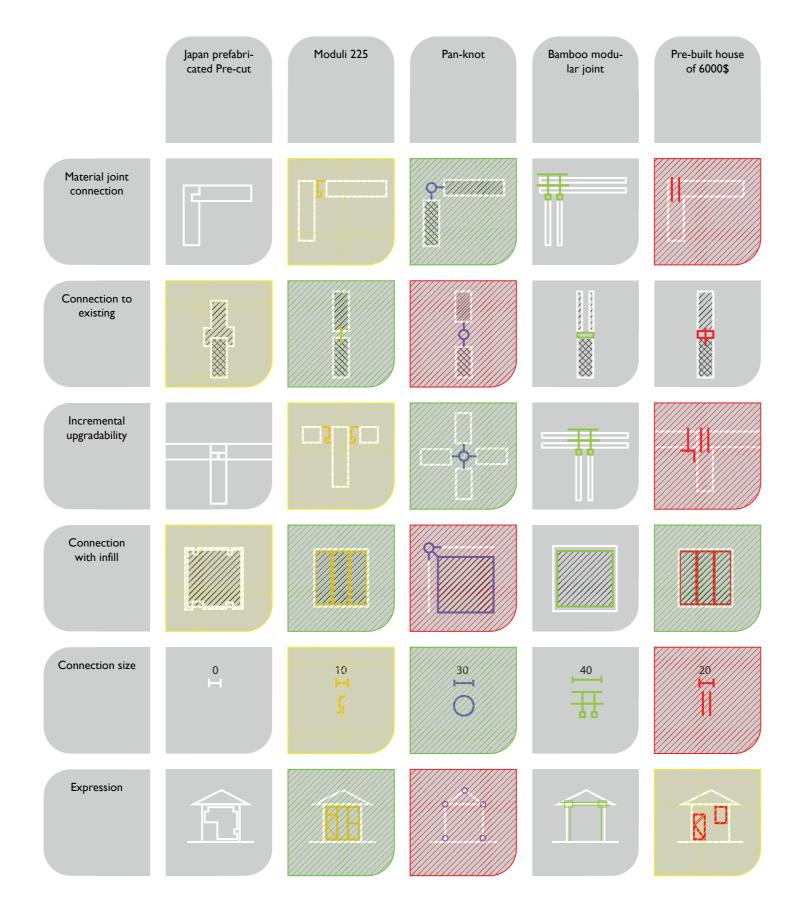




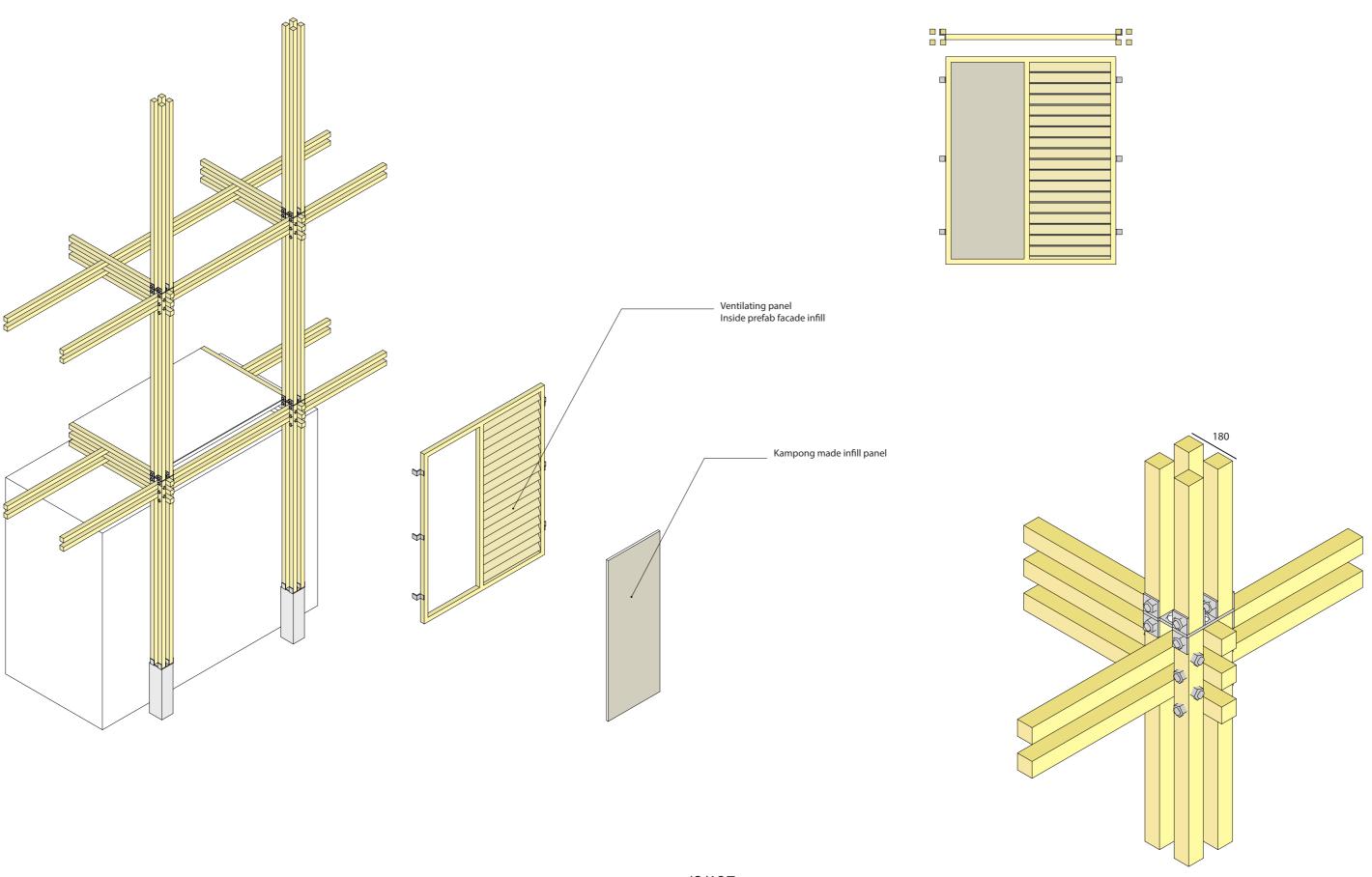
Example: adaptability



Example: affordability



Result modular joint



Why lightweight structure?

Movable through alleys


No heavy tools needed

Economical

Efficient with materials

Better for seismic tremors

Re-useable

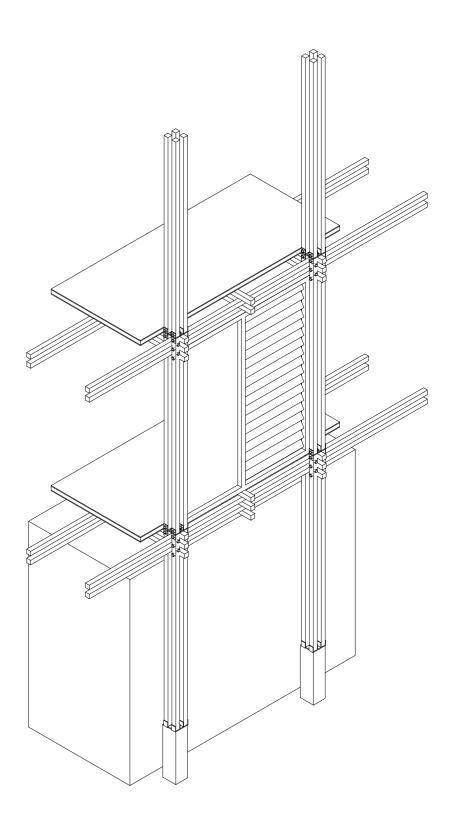


Already building lightweight in the kampong



Room for improvement

Modular lightweight structure





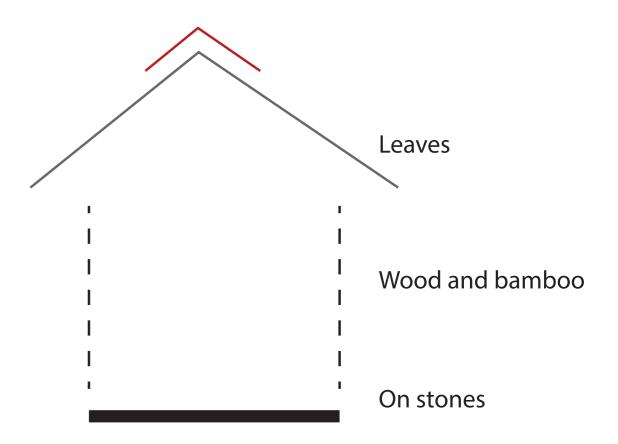




Vernacular architecture



Vernacular architecture



1 level: 2,5m Porous walls Hollow attic Ventilation through roof


Natural ventilation



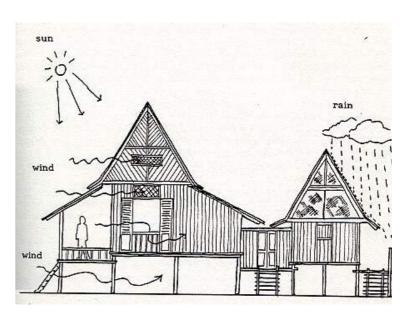
Climate material use













Riverside housing



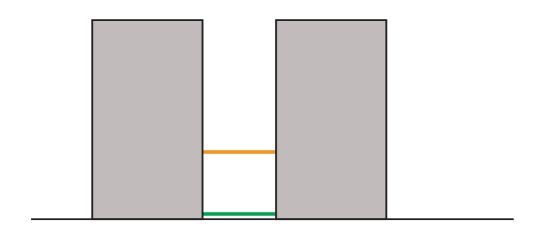
View

Protection

Ventilation

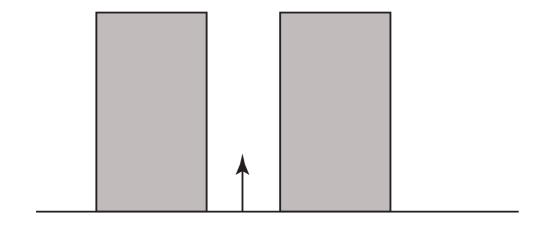


Raised walkway



Create space for the water

New layer of infrastructure



Extra space



Co-housing









Seperation wet rooms

Sharing facilties reducing space needed

Strengthen the comminty

Context

Location Why? What?

Research

Main focus Research Inspiration Level up

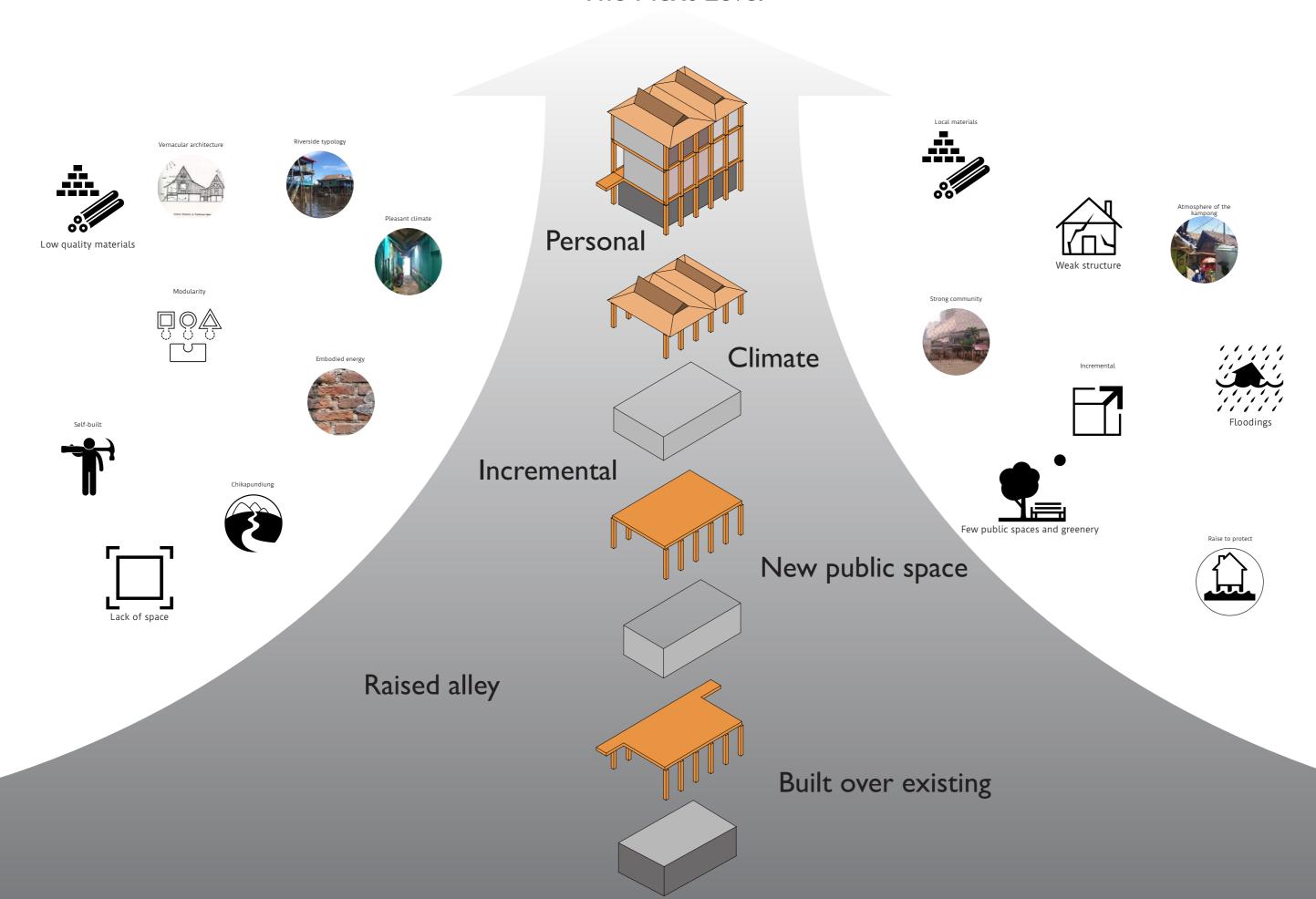
Concept and design

Urban development Stroke development Structure

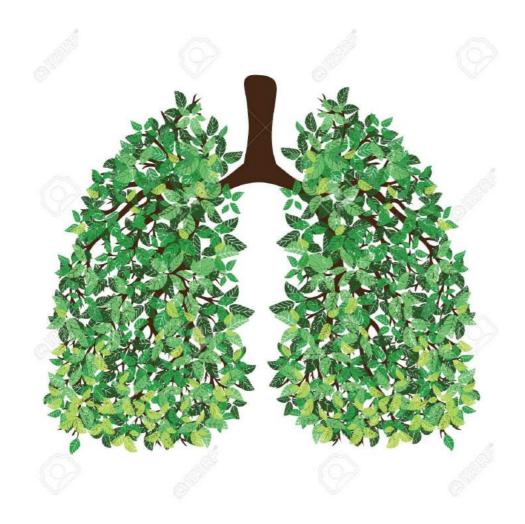
Impact

Other locations Quality of life

The Next Level



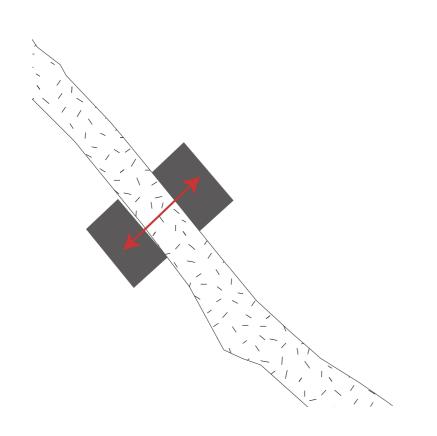
Facilities





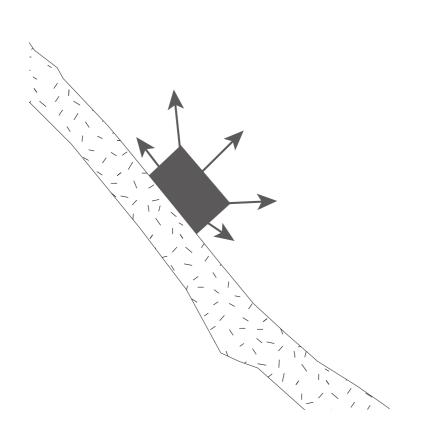
Opening up to the river

Connecting the riverbanks



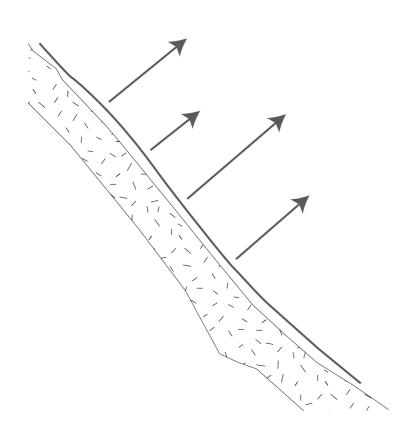


Growing from the river



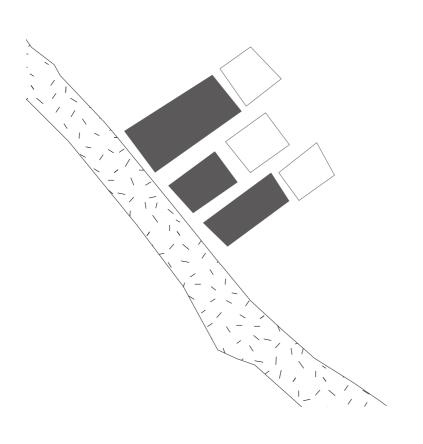


Growing inland



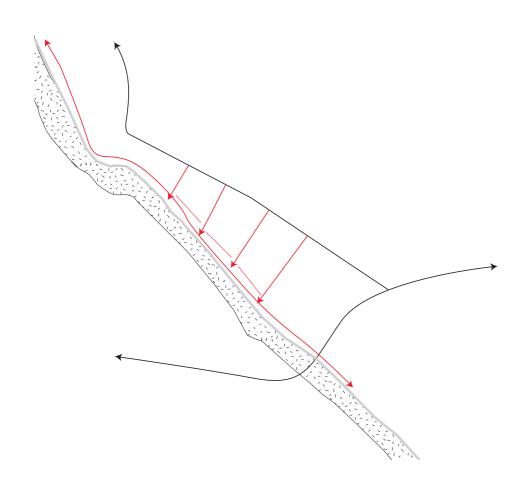


Adapting to the existing






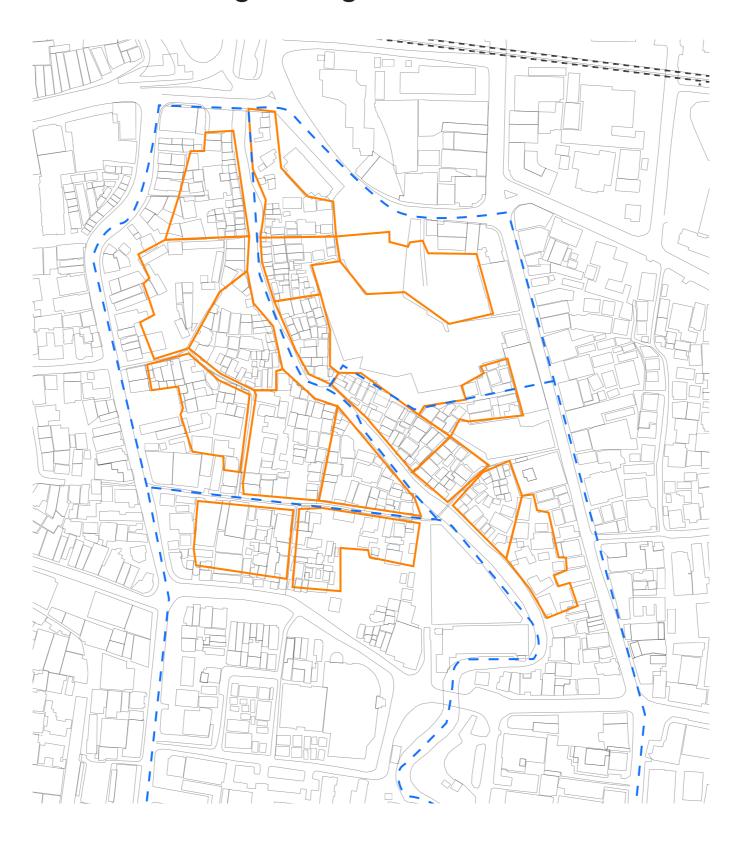
Creating walkway next to the river

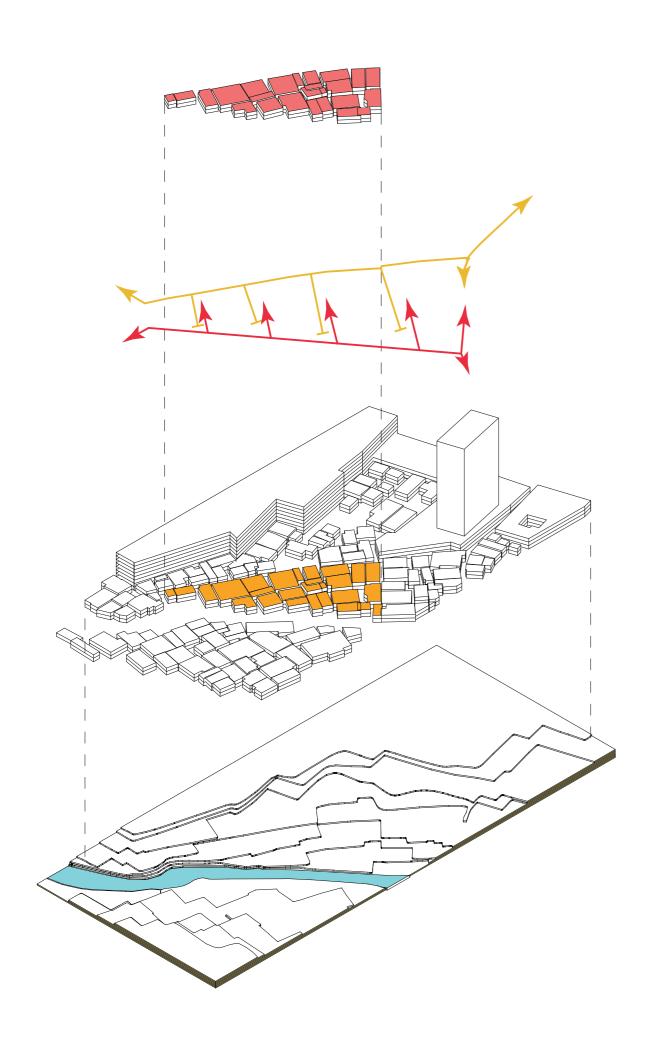






Using existing social structure



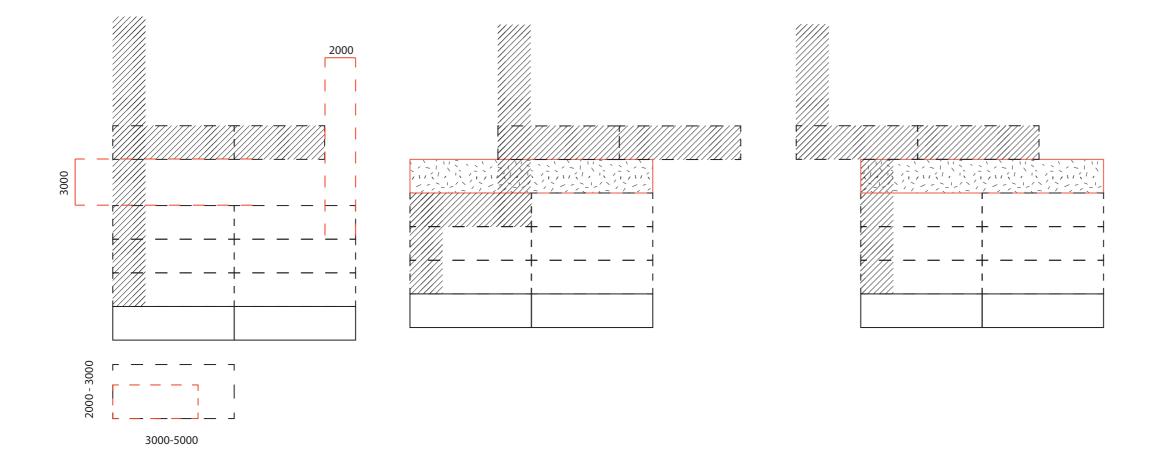


1 RW = 5-7 RT 1 RT = 300 persons 35 houses 1 house = 6-9 familymembers

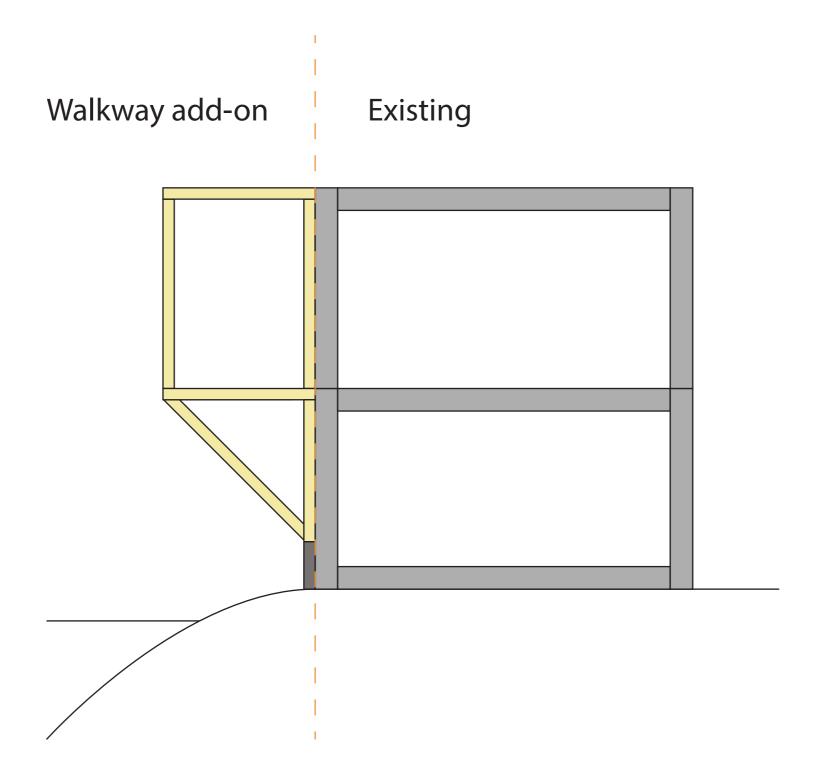
Introducing a grid



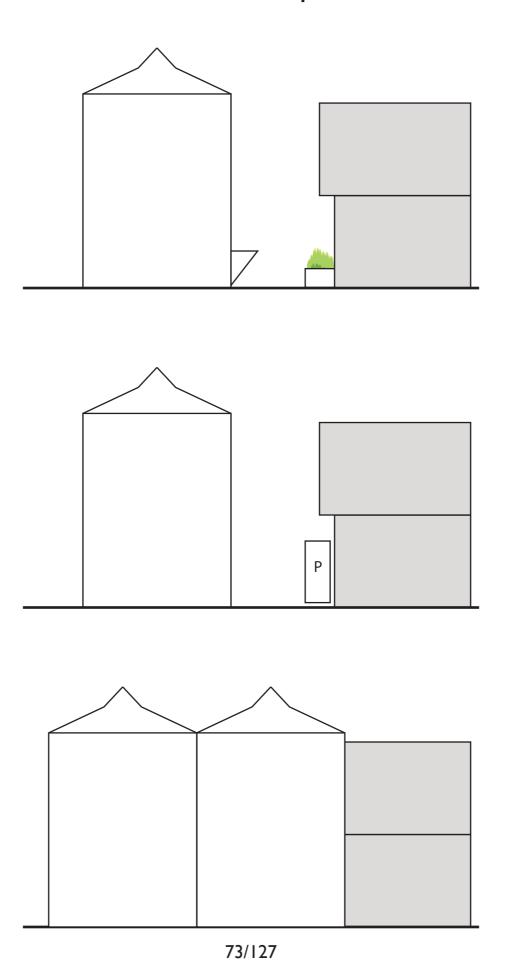
Flexibility



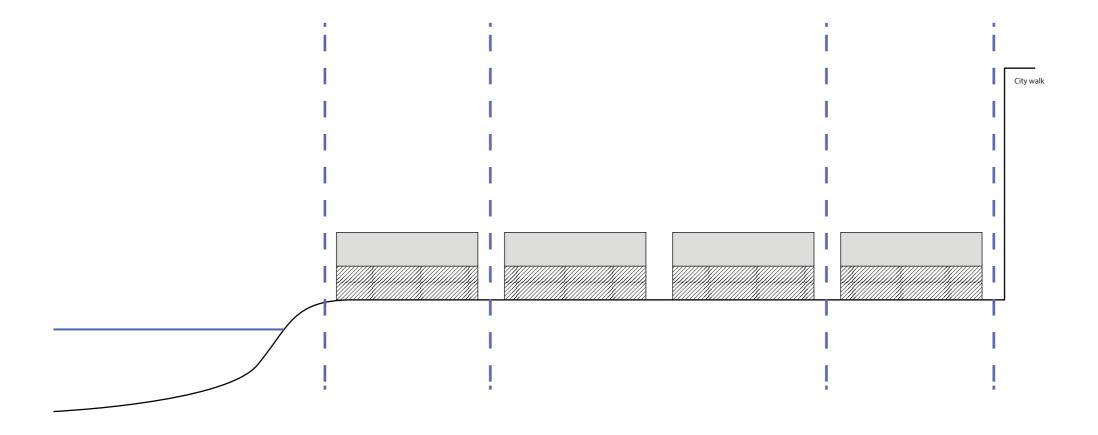
Walkway to existing



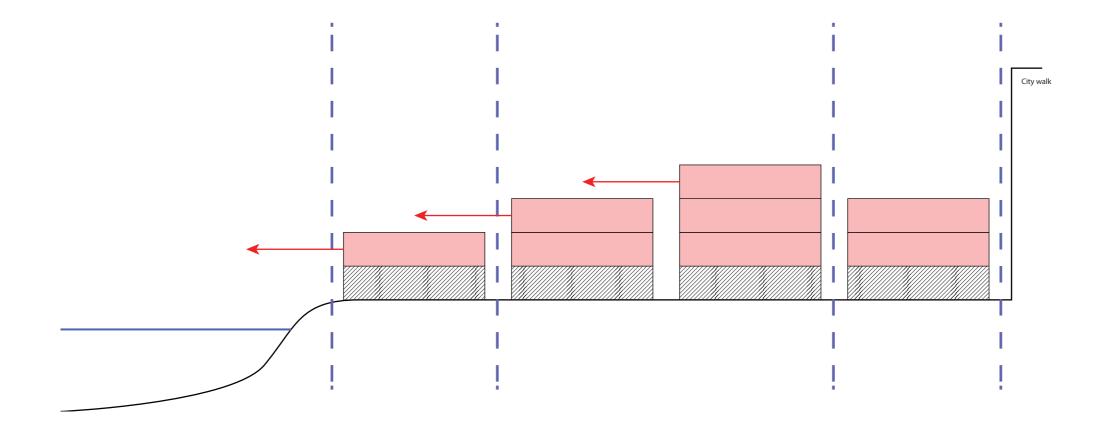
Inbetween space



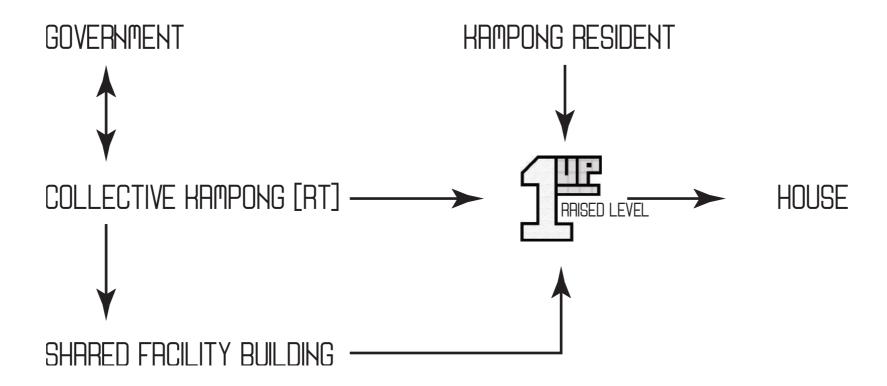
Existing height



Height restrictions



Business model




Role of the government

GOVERNMENT

- Public infrastructure: walkway
- Public facilities









COLLECTIVE HAMPONG (RT)

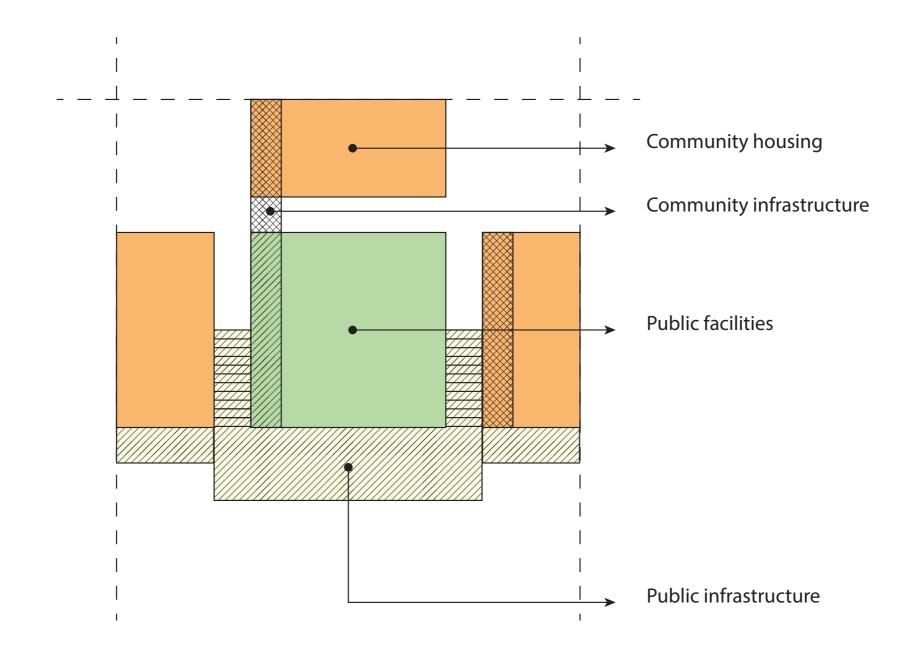
COLLECTIVE HAMPONG (RW)

- Maintenance: public infrastructure

- Maintenance: public facilities

- Community infrastructure: raised alley
- Community housing
- Community maintenance

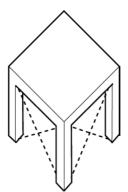
Role of the government

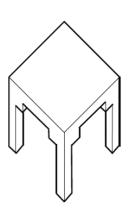


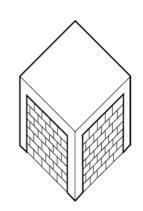
THE 10 RULES FOR LEVELING UP

- 1. Built with elements of 60x60x2600 Borneo wood
- 2. built 900mm from groundlevel for water clearance
- 3. At riverside maximum buildingheight of 2 levels
- 4. Alley size of 1800mm
- 5. Column distance 1800mm
- 6. Beam length between 3000mm and 5000mm
- 7. Next row of housing maximum one layer higher
- 8. Infill has to have one ventialation panel
- 9. Roof has to be ventilating
- 10. Next row of buildings has to connec to raised walkway

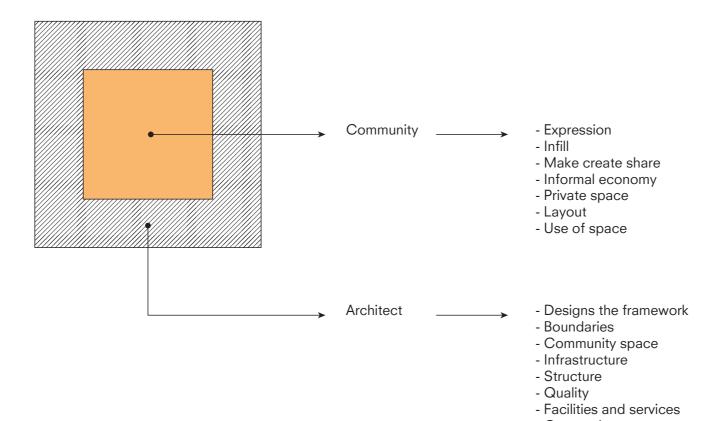
Role of the architect



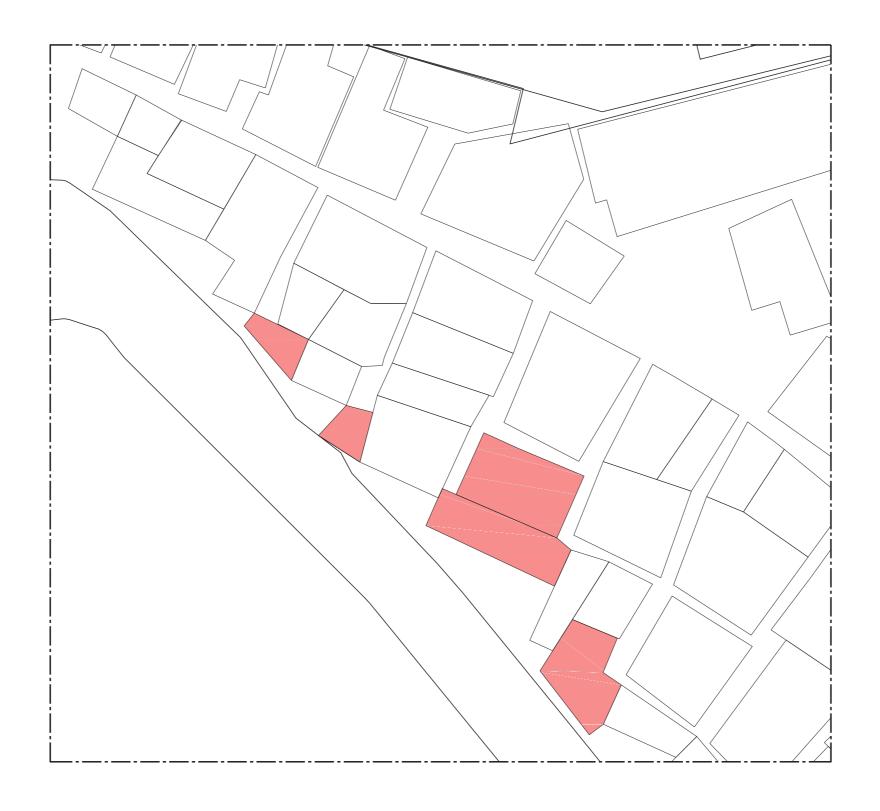




- Connecting



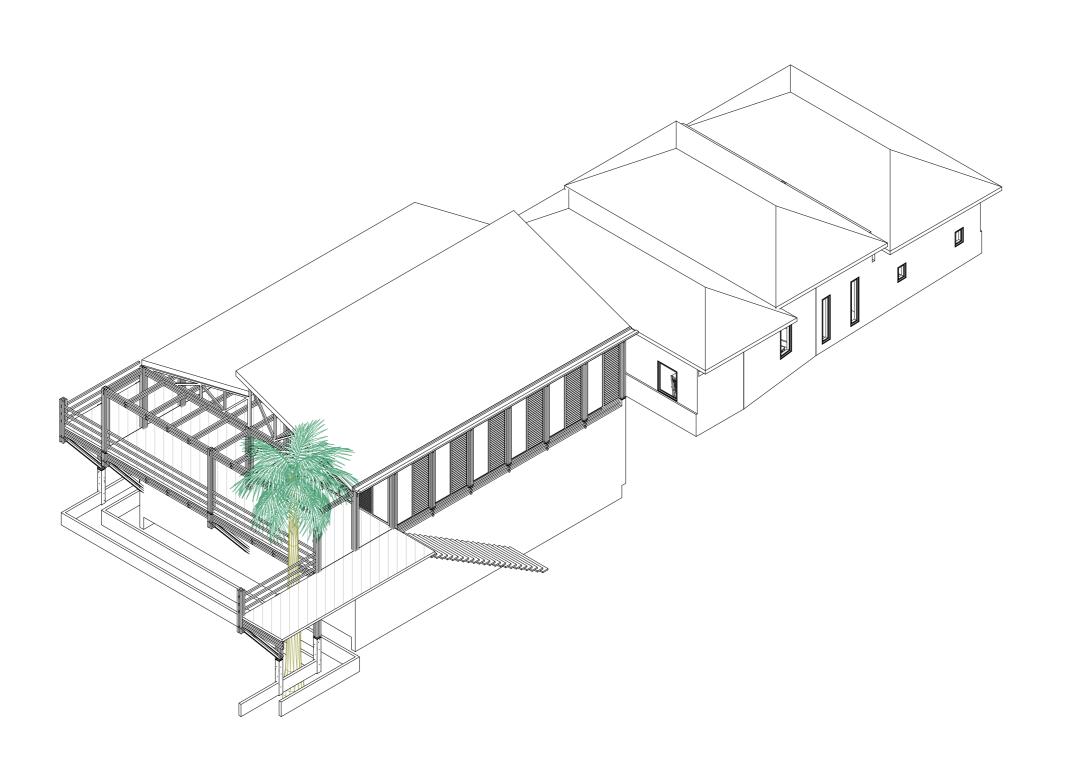
The start



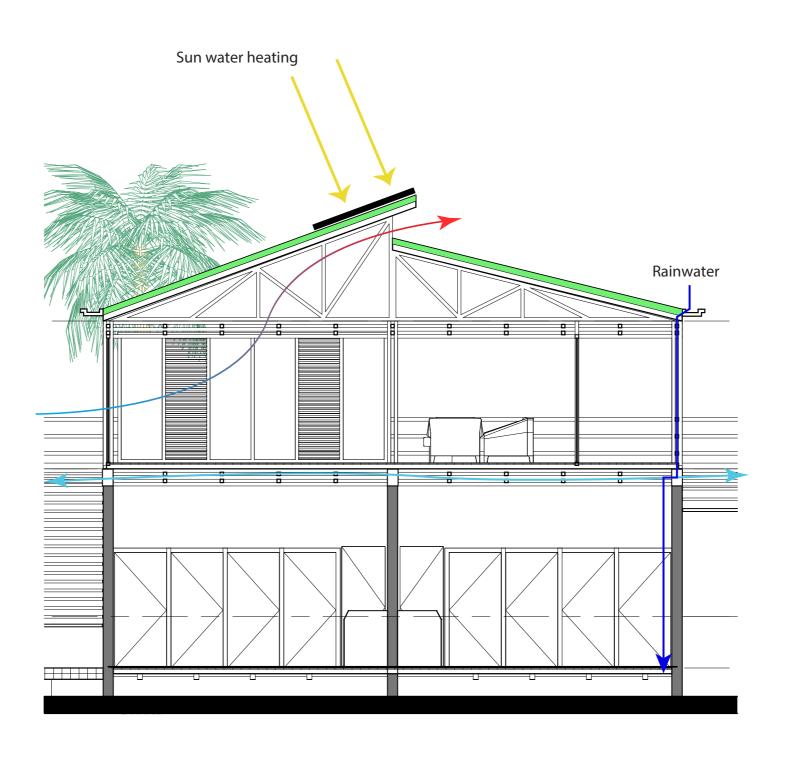
Facility building



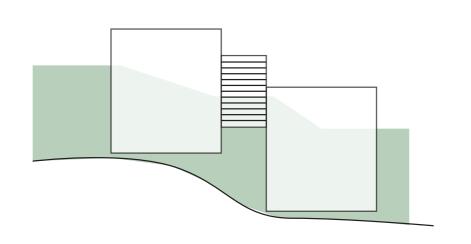
Facility building

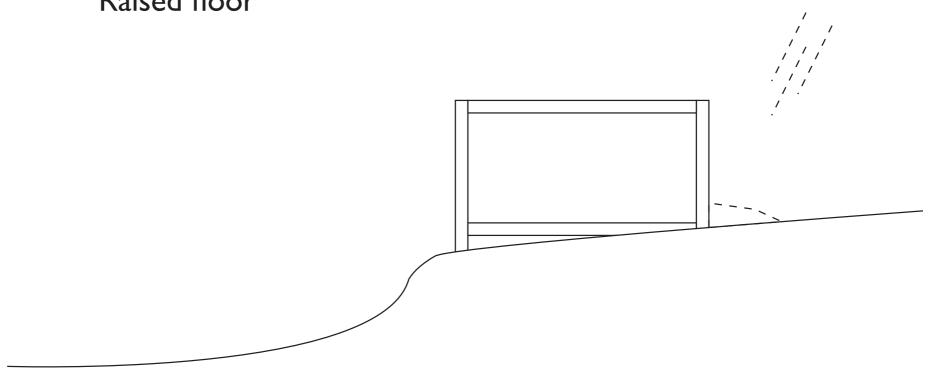


Section facility building

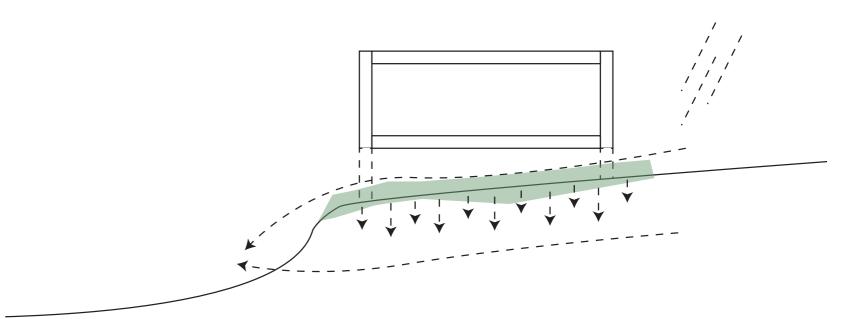


Raised floor

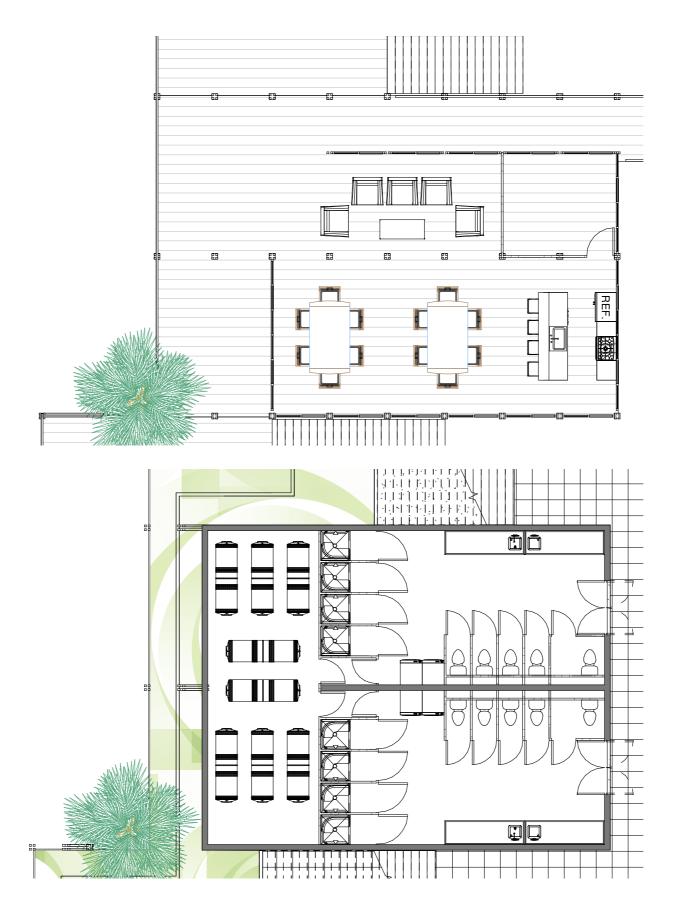






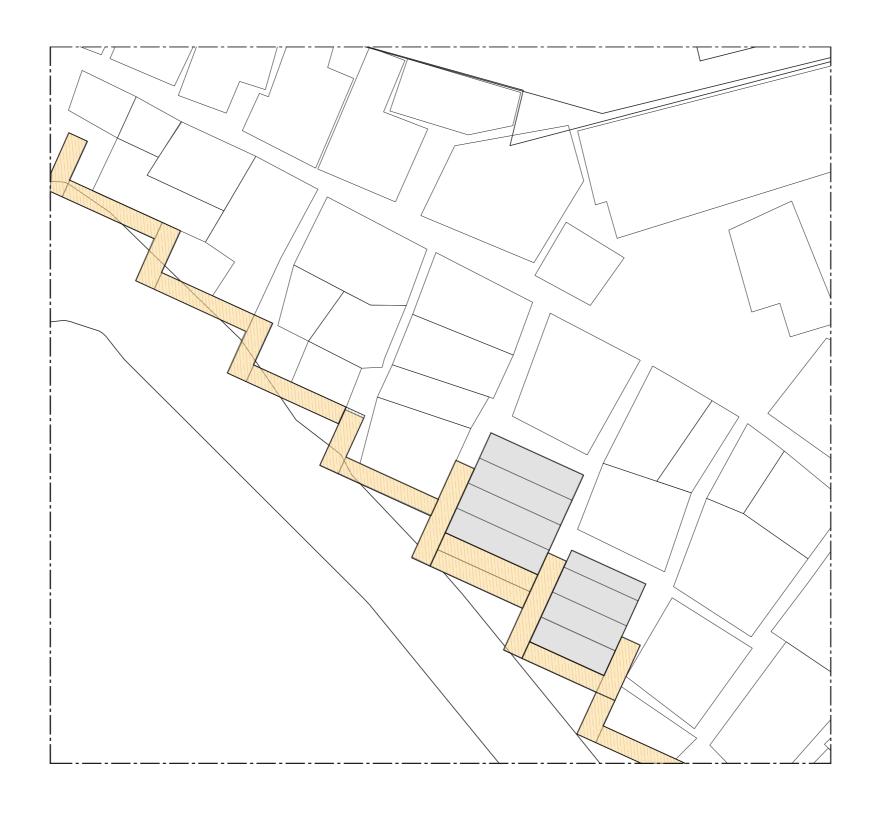


Floorplans facility building

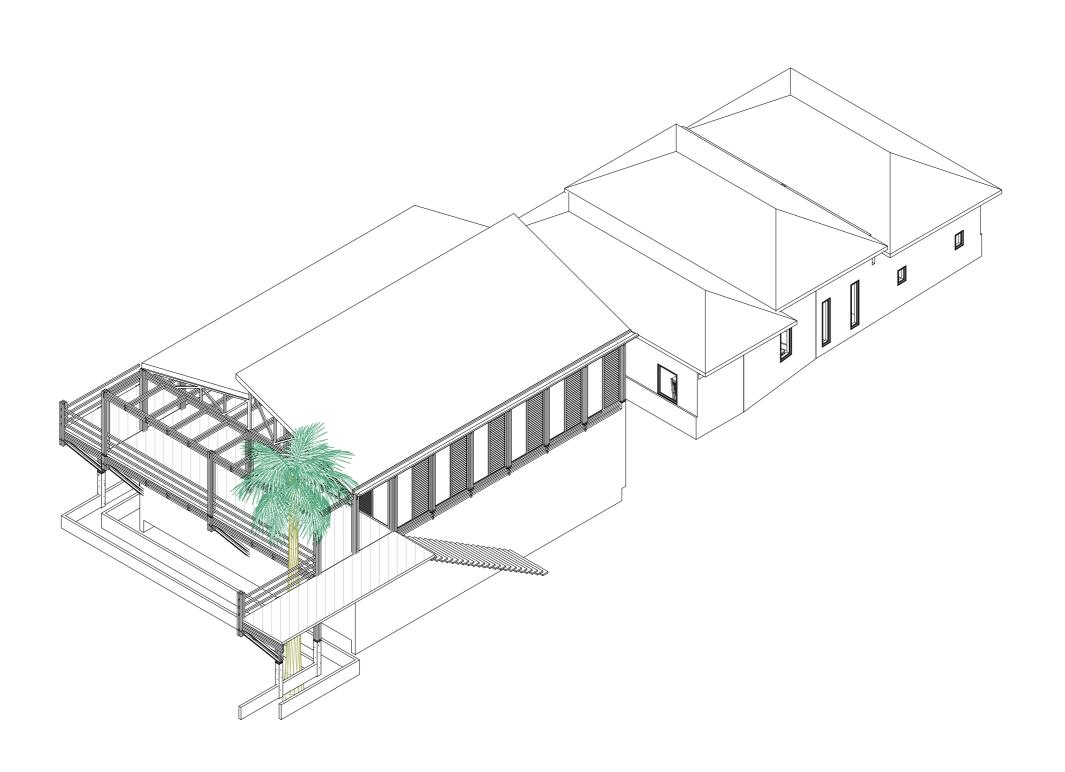


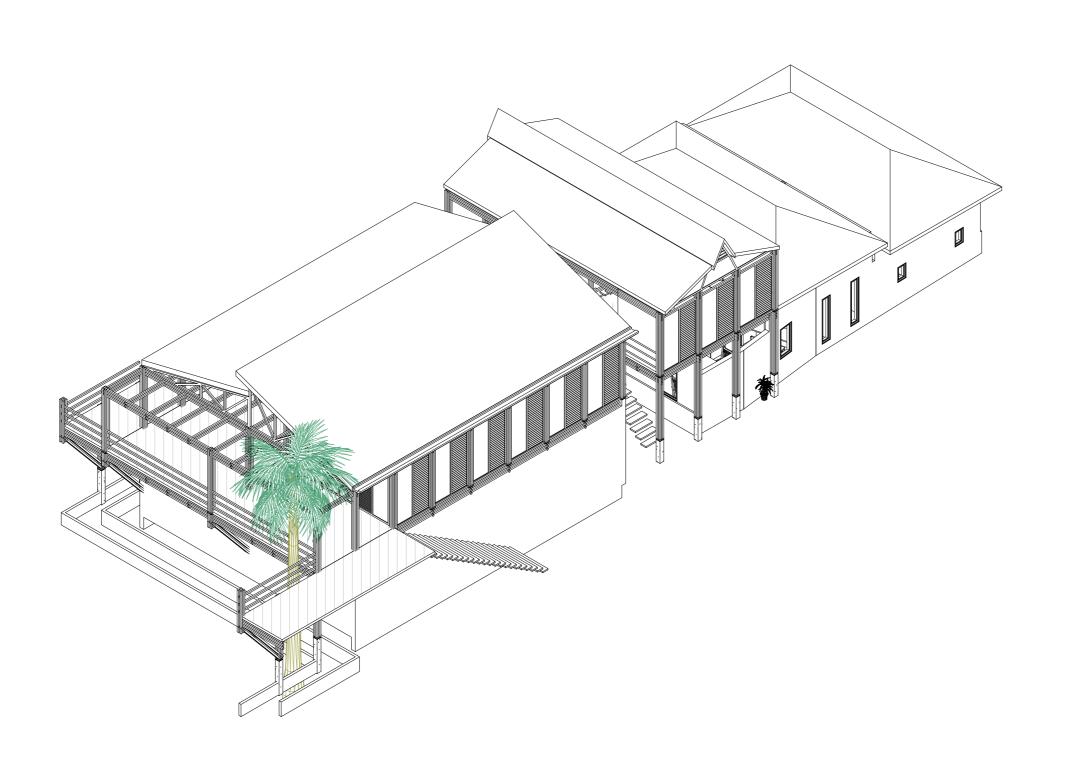


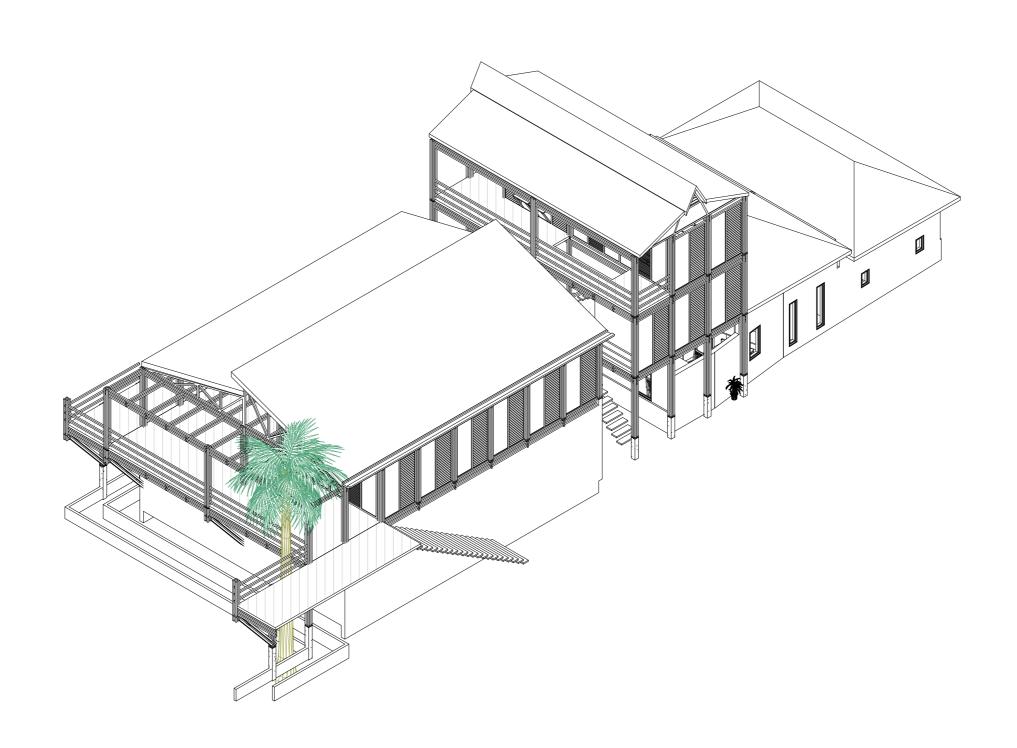


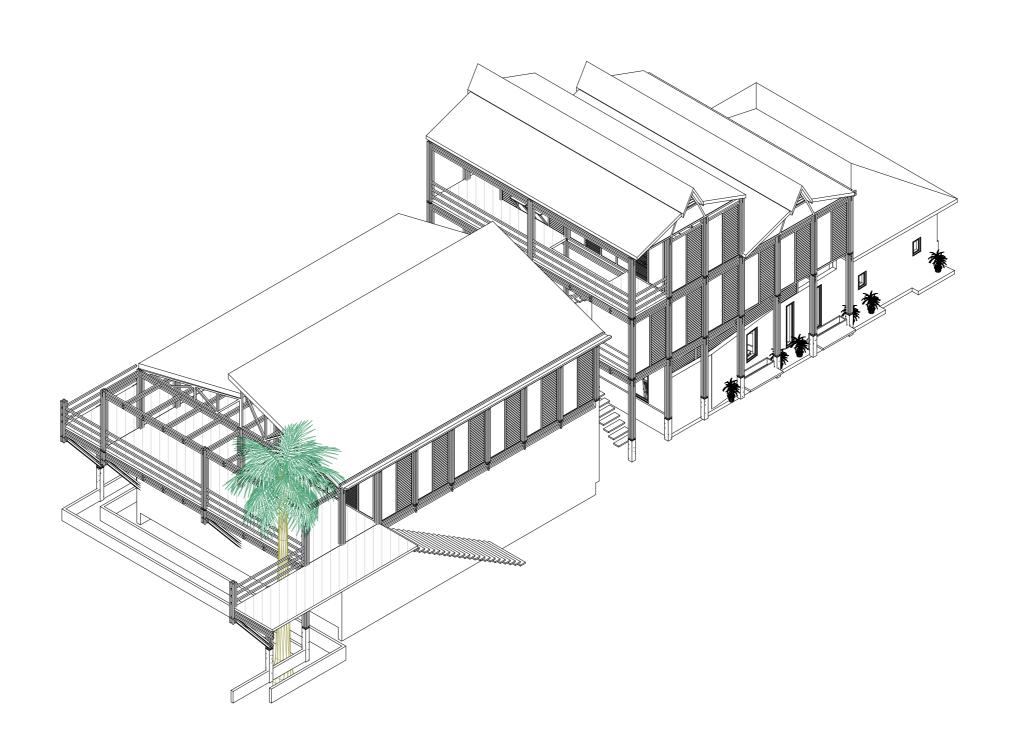


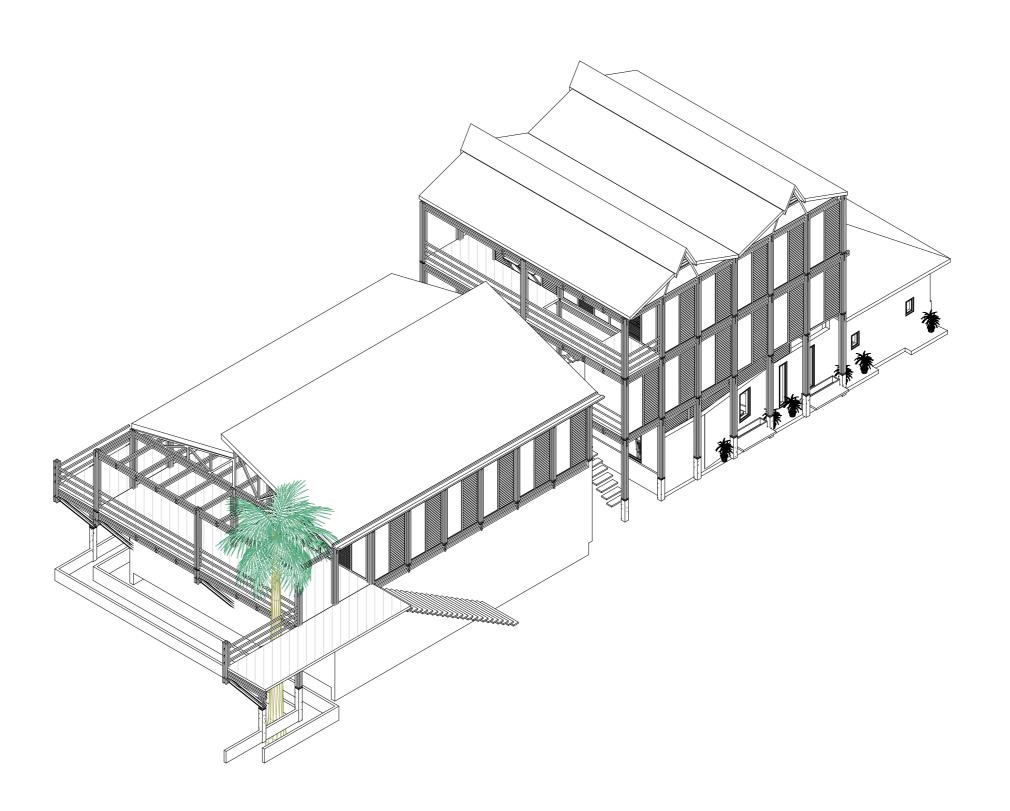


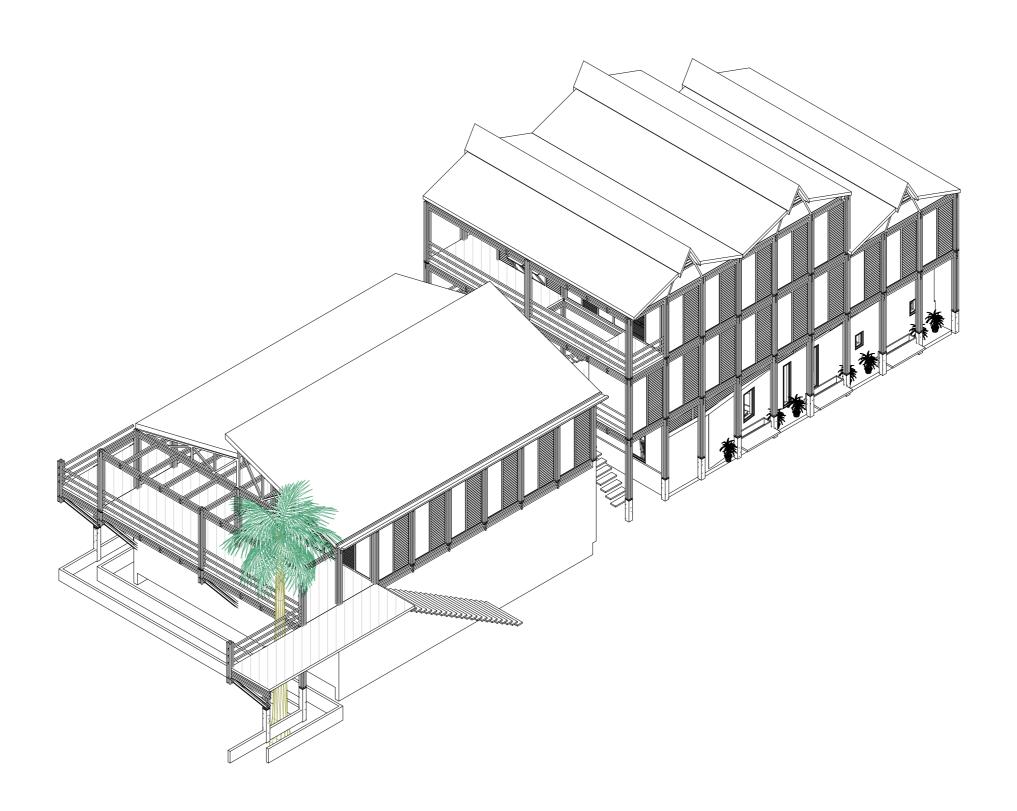


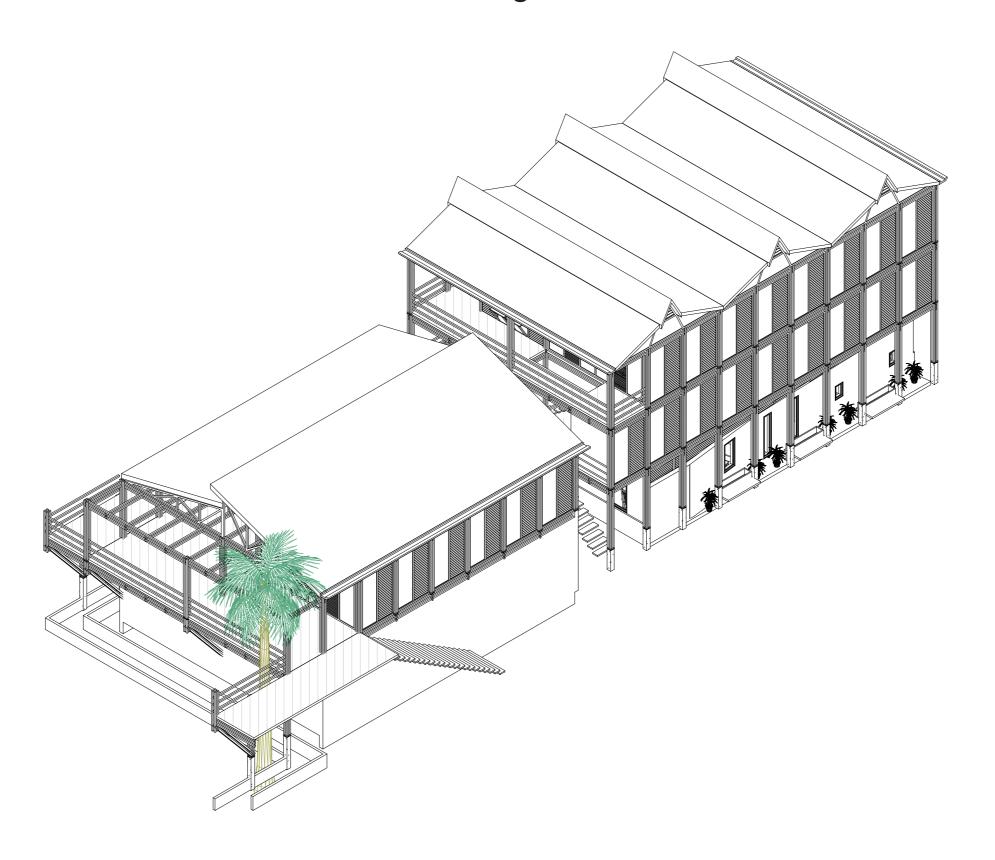




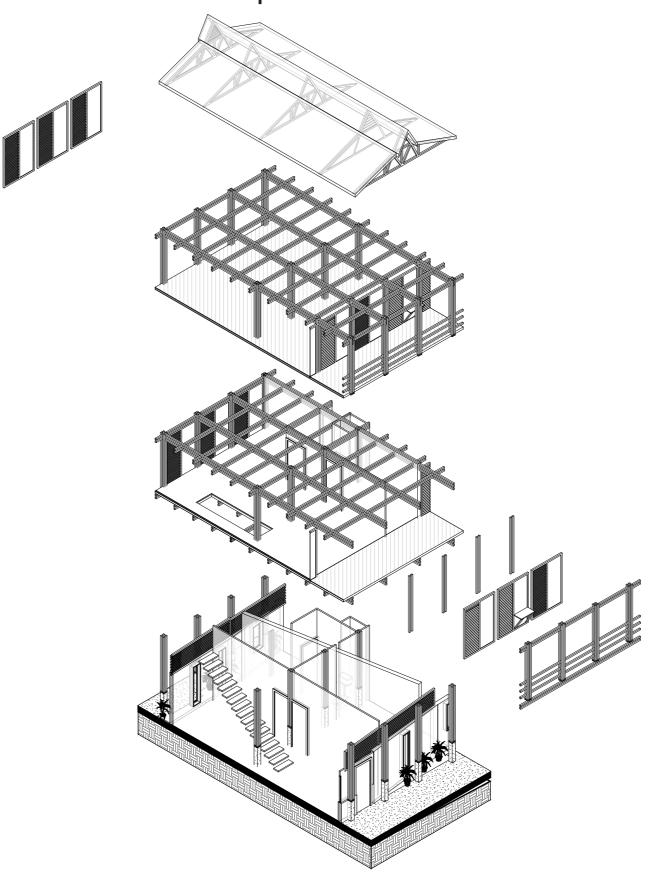




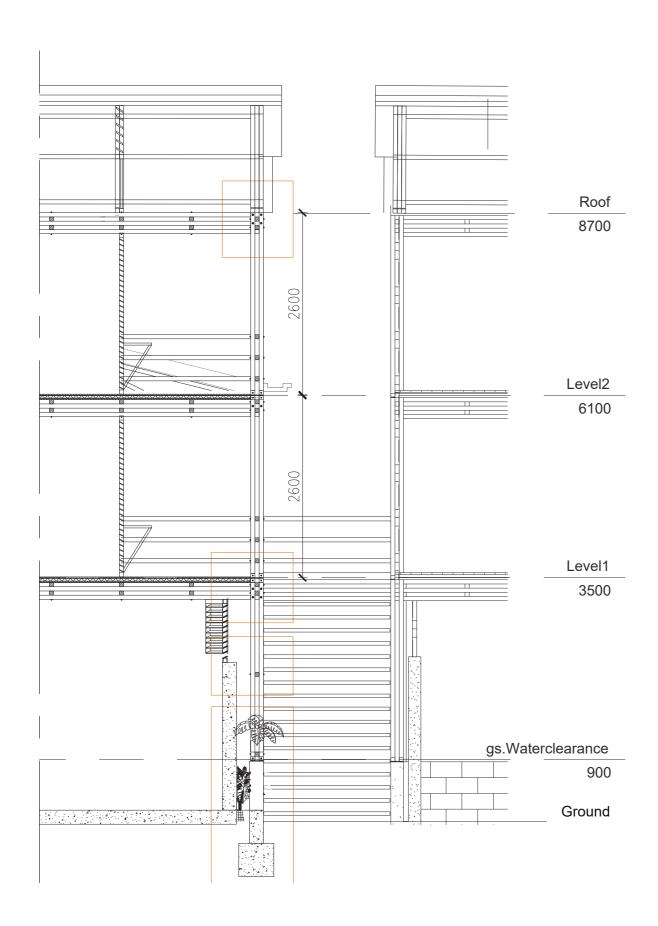


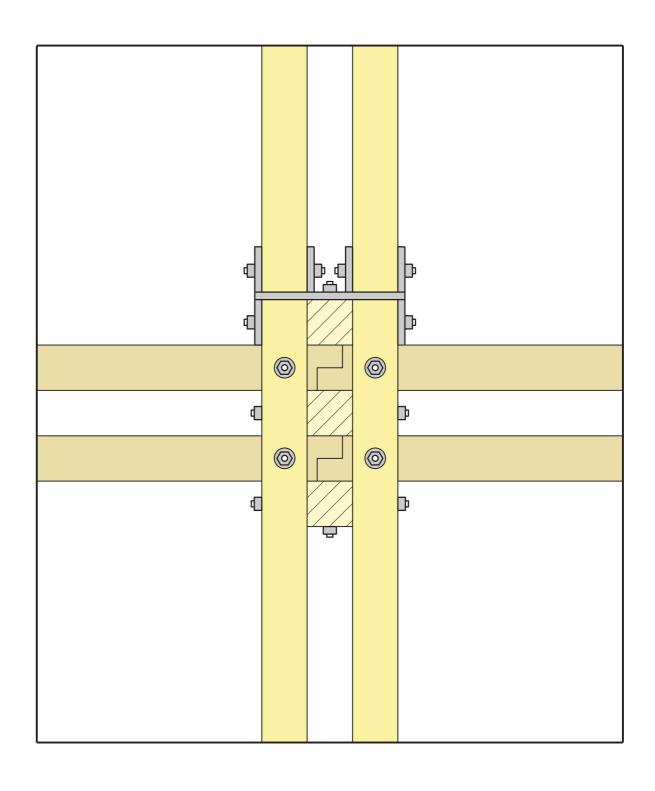


Exploded view



Modular joint

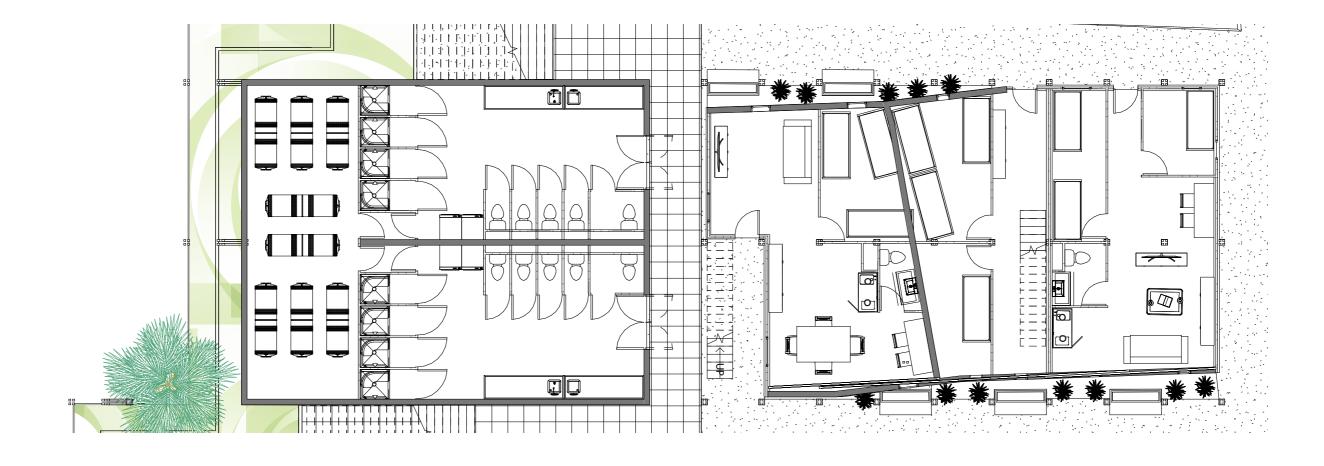




Section



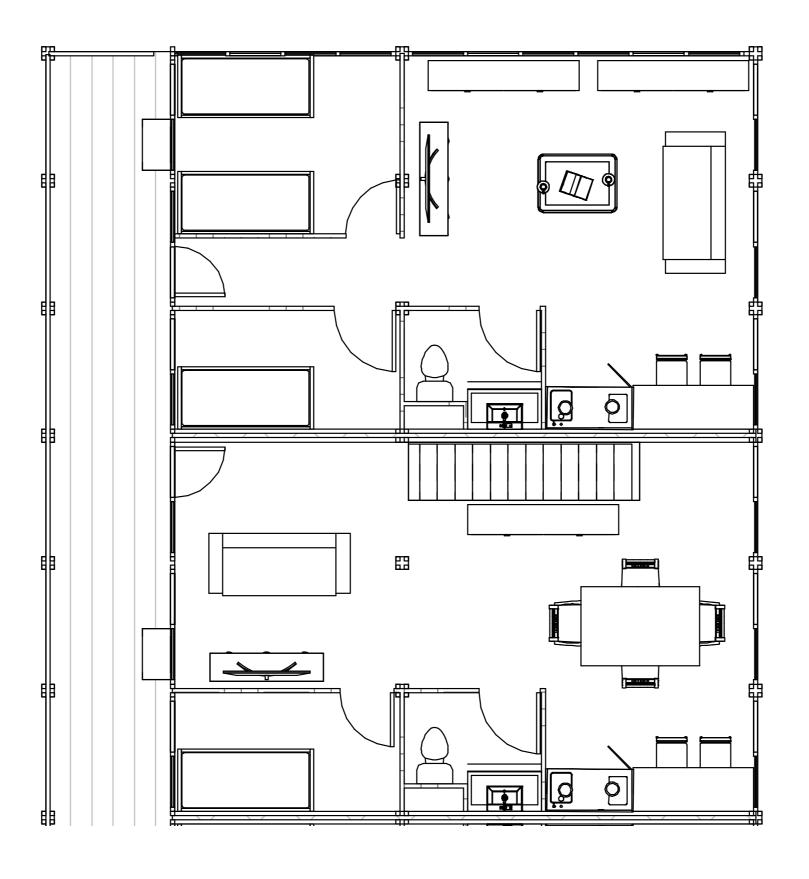
Floorplan ground



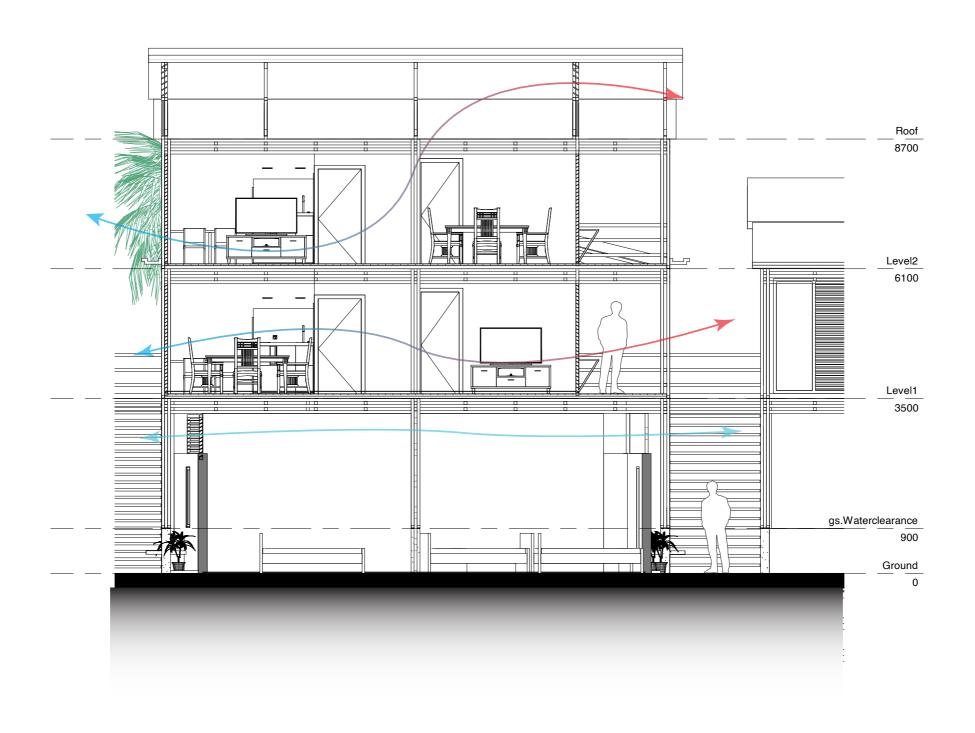
Floorplan first floor




Floorplan dwelling




Section dwelling

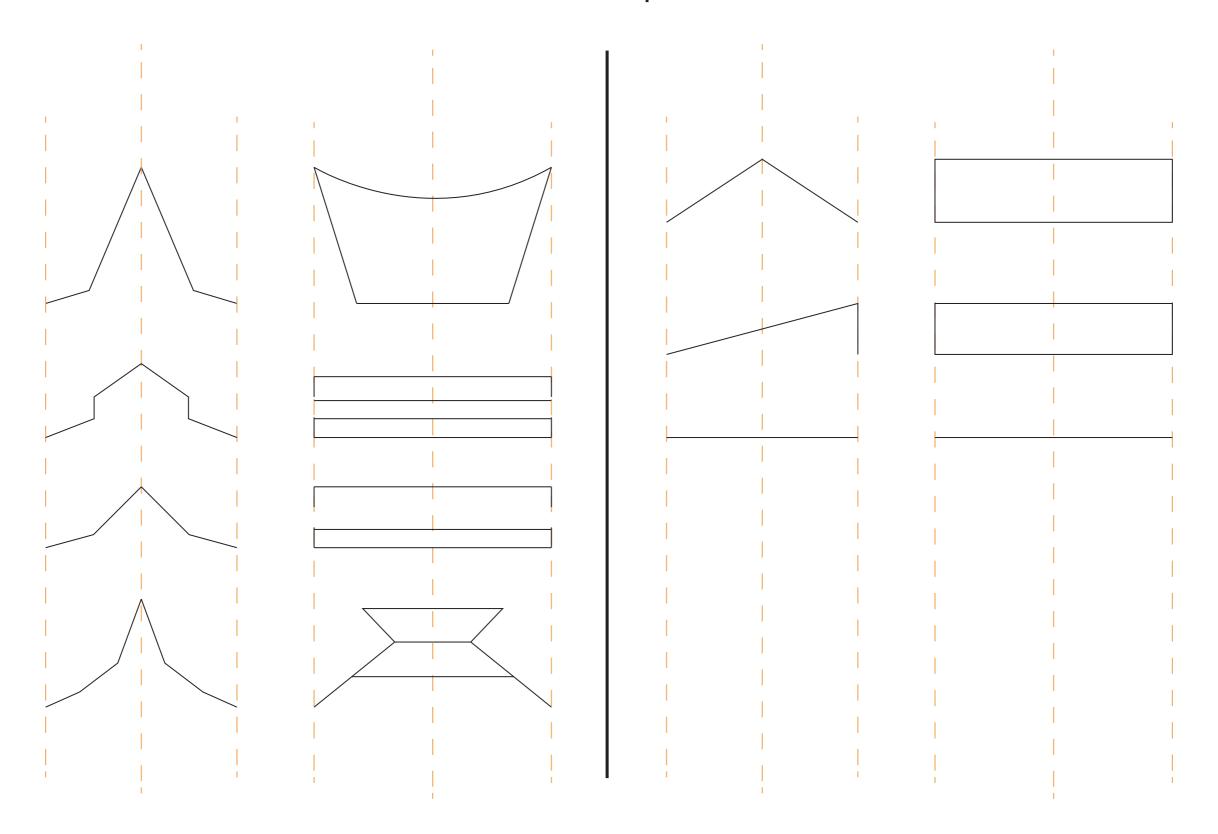




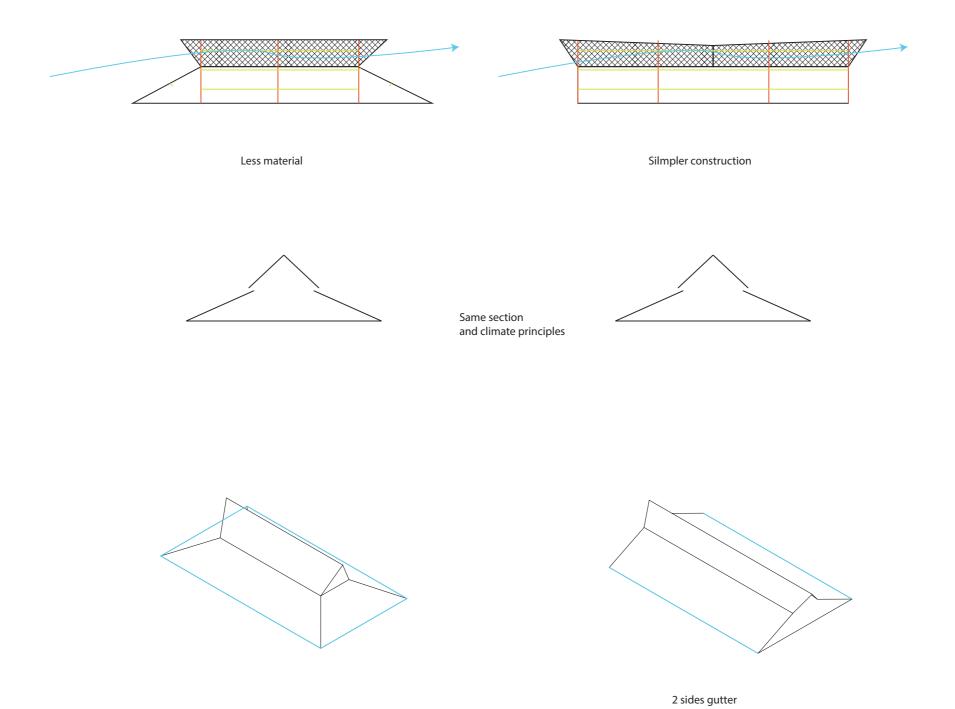




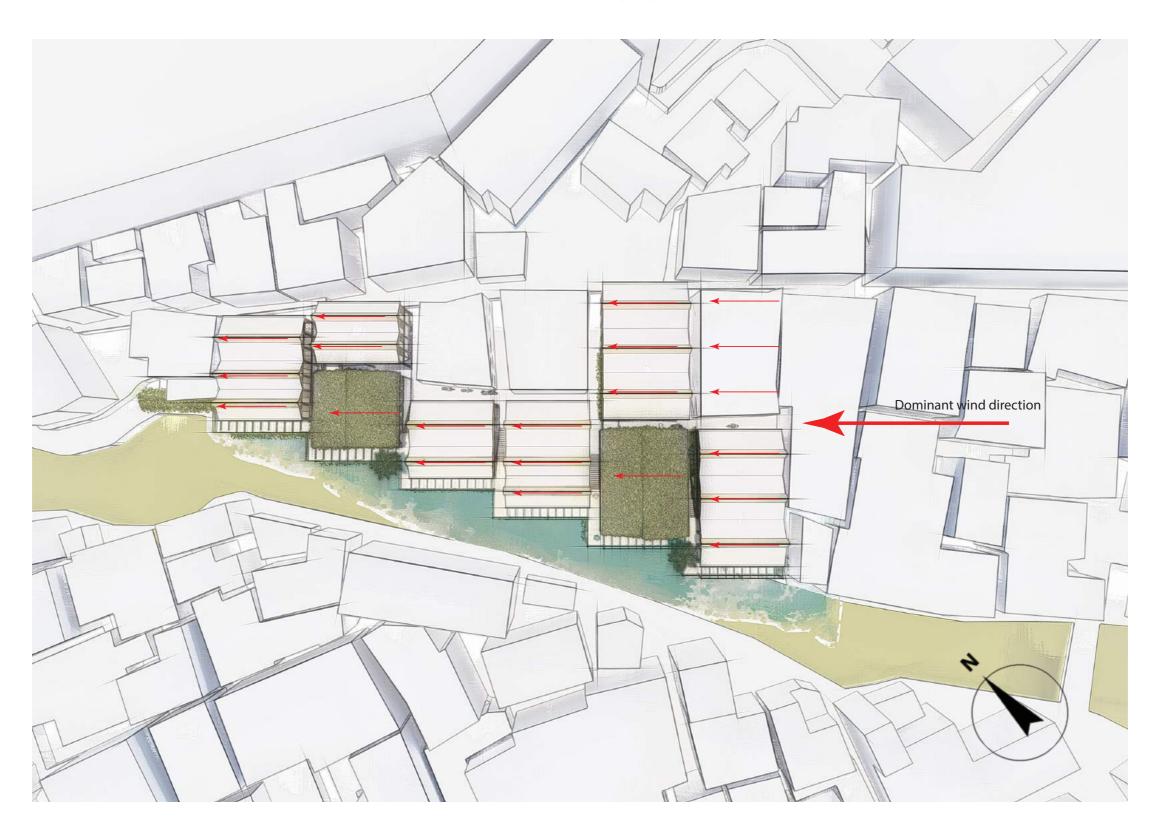
Roof shapes



Roof choice



Wind direction



Alley facade



Facade section












River section



River facade







How it can develop





Context

Location Why? What?

Research

Main focus Research Inspiration Level up

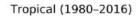
Concept and design

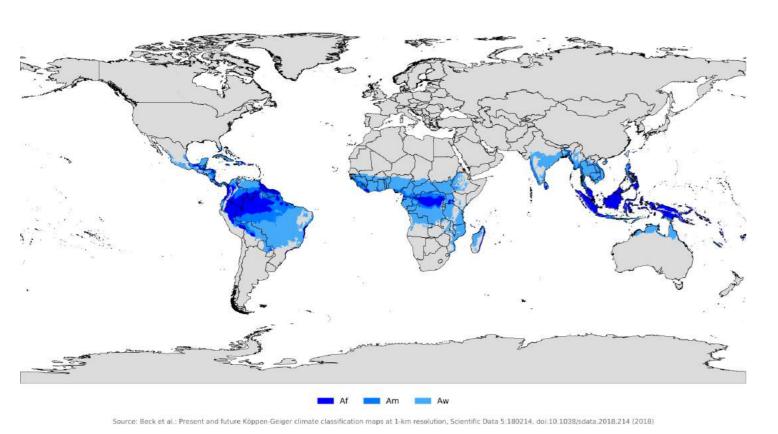
Urban development Stroke development Structure

Impact

Other locations Quality of life

Where else?

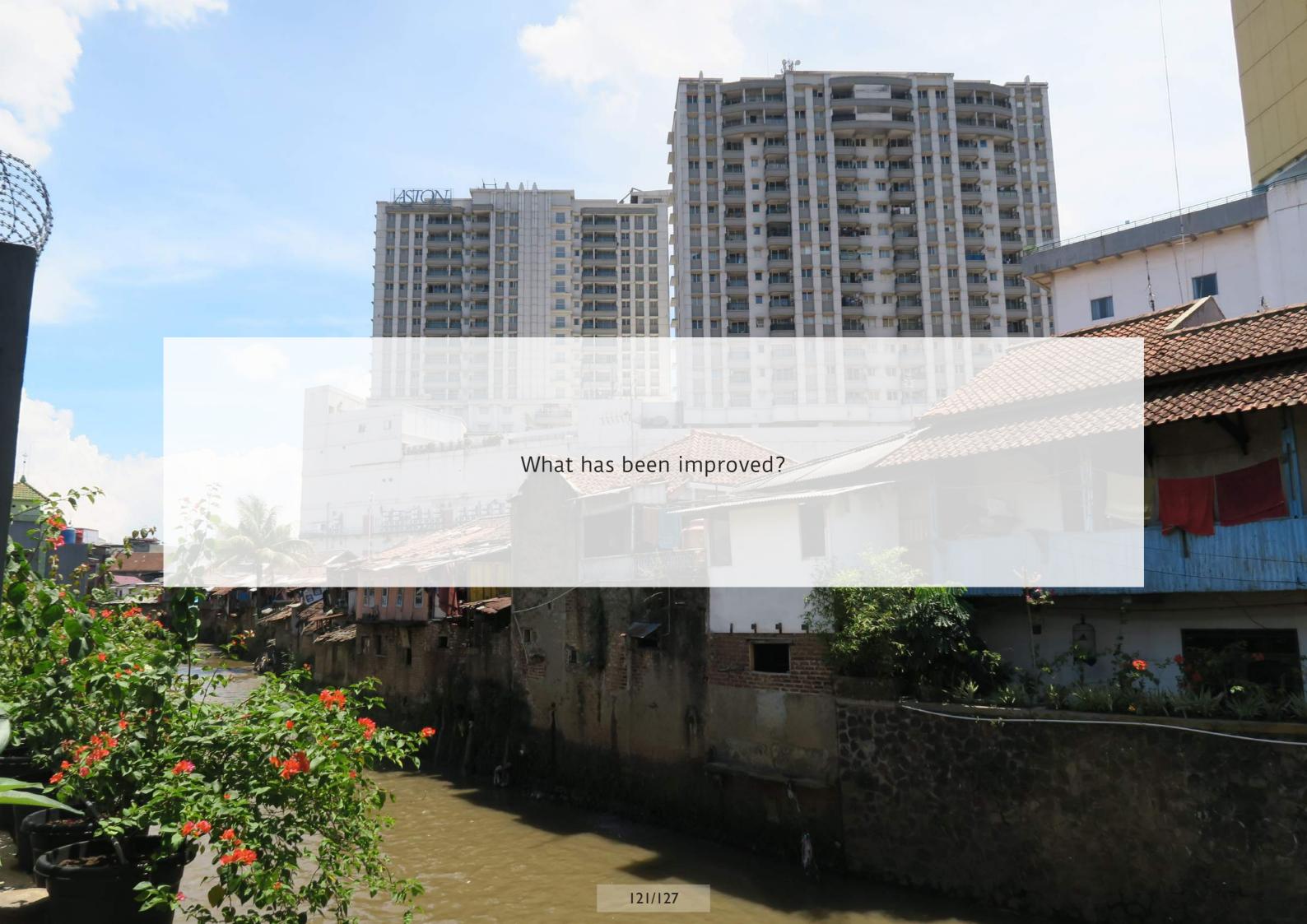





Other riverbanks facing the same problems


Rural or city kampongs

Other tropical countries






More public space and space for water



Connection to the river and otherside



Stronger and safer structures
124/127



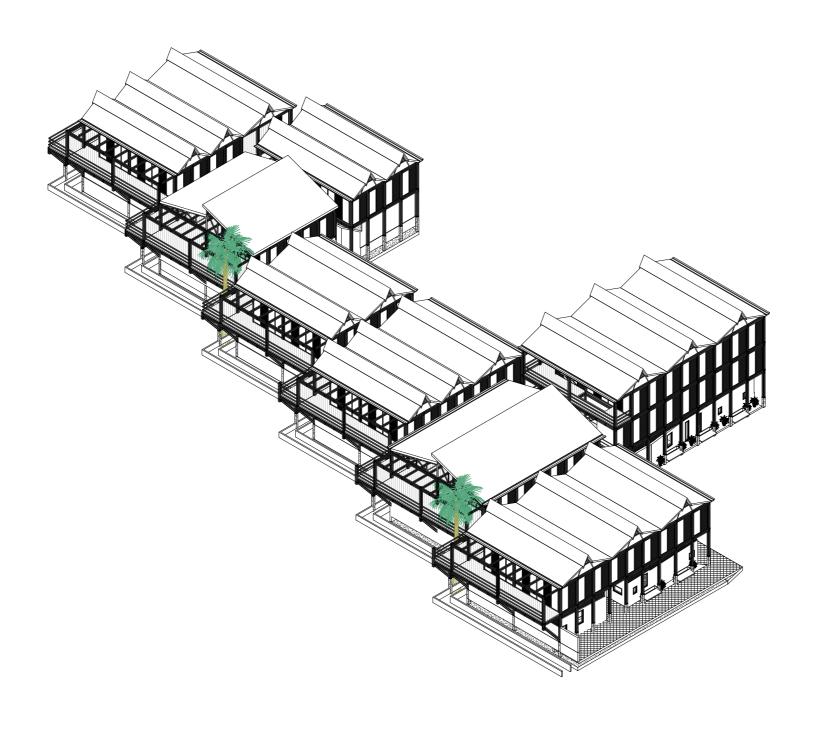
Same kampong feeling




New infrastructure

















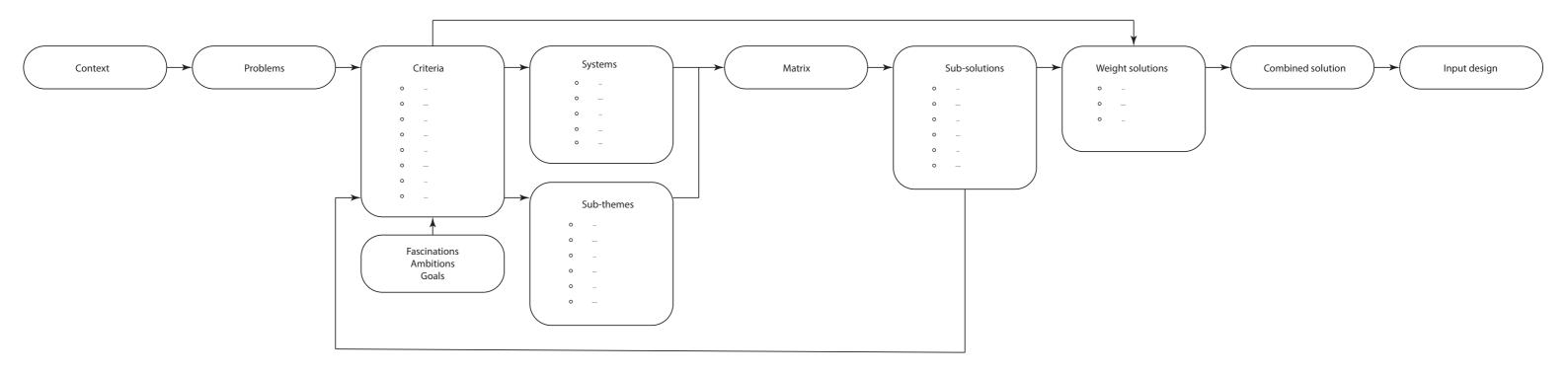








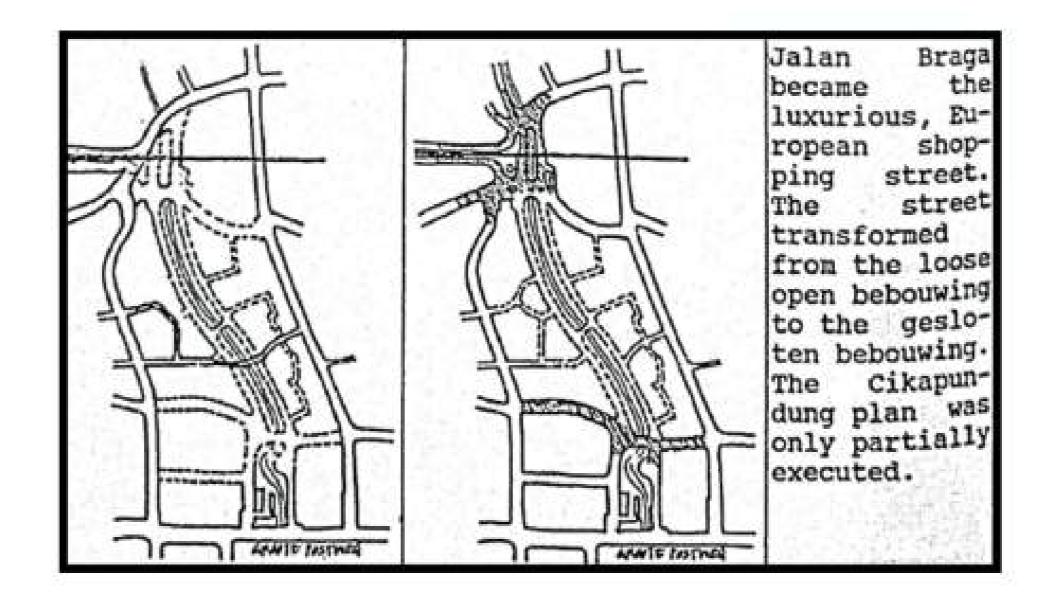
Research methodology



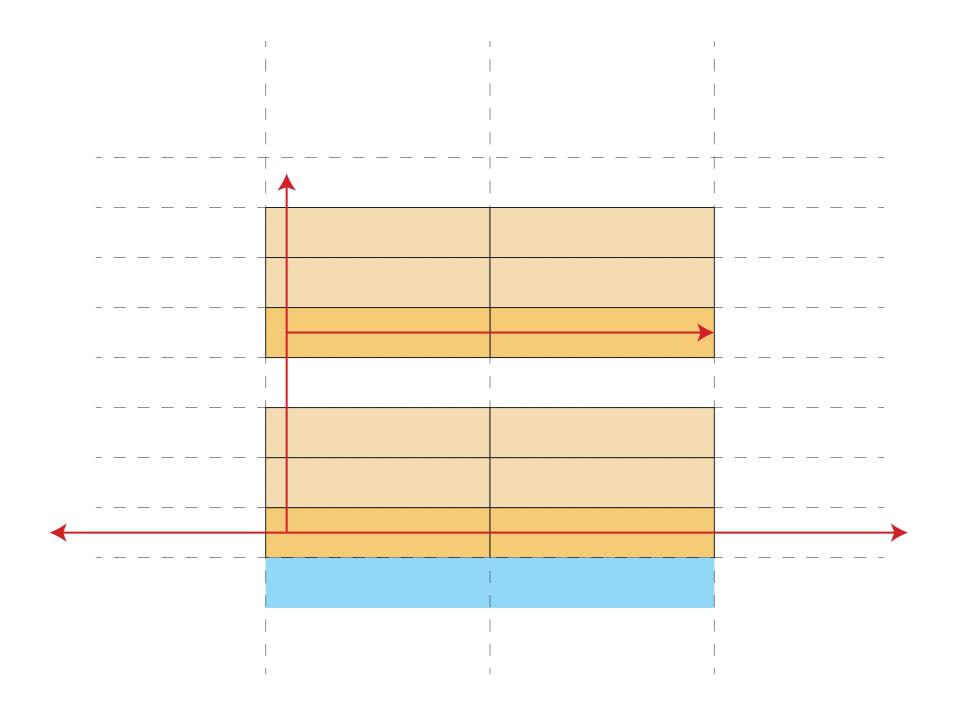
Incremental growth



Riverside plan Karsten



Growth



Dealing with existing

