Guangzhou Metropolitan Park

Design of the landscape-nature network in Guangzhou to increase the adaptive resilience in the urban environment

Chuhan Zhang Student number: 5559227 Flowscape, TUDelft

Mentors: Steffen Nijhuis Lei Qu



tns://www.google.com/search.q=%E5%B9%BF%E5%B7%9E&tbm=isch&ved=2ah Swj949nph-P8AhV9if0HHajFBvMQ2-cCegQIABAA&oq=%E5%B9%BF%E5%B7%9E S-Ign-CPNpbWcQAzJECCMQI2IECAAQgAQyBQAEIAEMeUIABCABDIFCA A-CPUgAEIAEMgUIABCABDIFCAAQgAQyBQAEIAEOgcIABCABBAY UicKWI4QYIc ABwi-tem.zch.G9AzIBATSYAQCgAQGAQtnd3Mtd2l6LWI28ABAQoscilent=timg ai-DU/R172_____9u2BaTsyAQCgAQGAQtnd3Mtd2l6LWI28ABAQoscilent=timg ai-DU/R172_____9u2BatgudfmAl&bih=892&biw=1920#imgrc=z8UFW-G=v5bzX

1-8-1

THE OWNER

1

ti

Lever Text

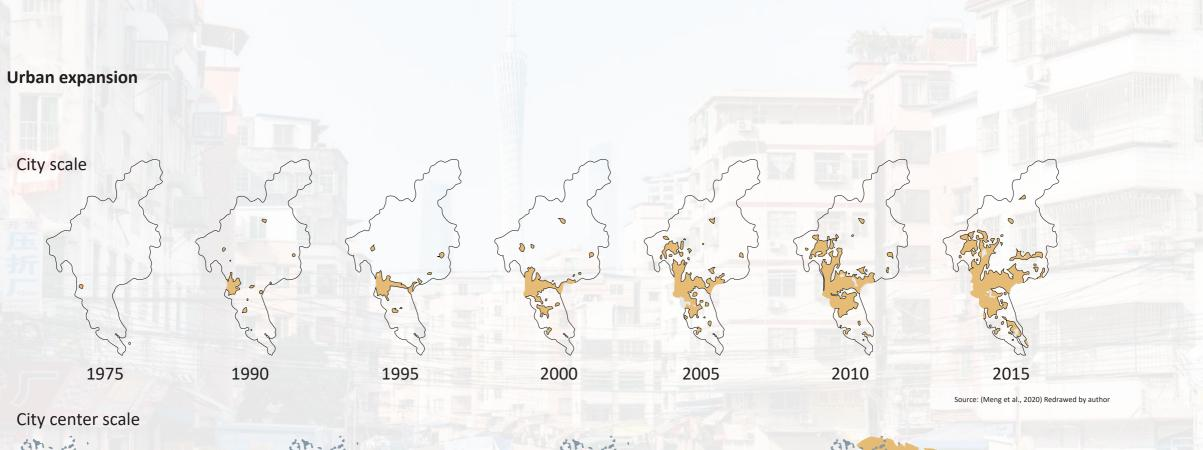
GZHOU--A CITY OF OLD AND NEW

UANGZHOU-A CITY OF OLD AND NEW

tttps://www.google.com/sea.cn/q=%E5%B9%BF%E5%B7%9E&tbm=isch&ved=2ah KEwj949nph-P8AhV9if0HHajFByMQ2-cCegQIABAA&oq=%E5%B9%BF%E5%B7%9E Isucr-CfNpbWcQAzIECCMQJzIECAMQJzICAAQgAQyBQgAEIAEMgUIABCABDIFCA AGAO_DEgaEIAEMgUIABCABDIFCAAQgAQyBQgAEIAEOgcIABCABBA/UJcKWJ4QYJc aABw.jttc=_J2ziAG9AZIBATSYAQCgAQGAQthd3Mtd2l6LWItZ8ABAQ&Scflent=img ei=DU78772_____202902PqutmAl&bih=892&biw=1920#imgrc=z8UFWcd54ShZVI


tit

Local Links





Source: Land use in Guangzhou



Data source:Xie, 2019 Master thesis


Shrinking green space

Grey urban area -- Highways + Concrete city

Dense urban villages with scarce green

1988

2010





2000







Data source:Google map

Source: https://www.sohu.com/a/289635116_701855

Source: http://slide.news.sina.com.cn/c/slide_1_2841_415050.html/d/8#p=1

Extreme temperature

广州最高温度分布图

2020-07-14

23.8-

23.6-23.4-23.2-23-22.8-22.6-113 113.4 113.2 113.6 113.8 Temperature in summer,2022 https://www.sohu.com/a/410414691_132336



Guangzhou



Aug. 2020 Source: https:// www.globaltimes.cn/ page/202008/1199011. shtml



Annual urban flooding

Sep 2022 Source: xiaohongshu

Loss of Bio diversity



https://www.toutiao.com/article/7043677432804540958/?wid=1670 256736261

Pedestrains try to shade the sun

https://static.nfapp.southcn.com/content/202207/22/c6713574.html

37

36

35

114

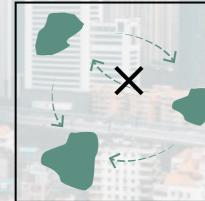
May 2017 Source: https://www. thestandard.com.hk/sectionnews/section/11/182565/ Record-floods-as-storms-hit-

PROBLEM: GREEN & RESILIENCE

More green space was occupied or pushed outside the city as a result of fast urban expansion.







GREEN SPACE

SHRINKING

IMBALANCE DISTRIBUTION

LACK OF ECOLOGY CONCERN

DECREASE RESILIENCE CAPACITY OF THE CITY

PROBLEMS

FLOOD

EXTREME TEMPERATURE

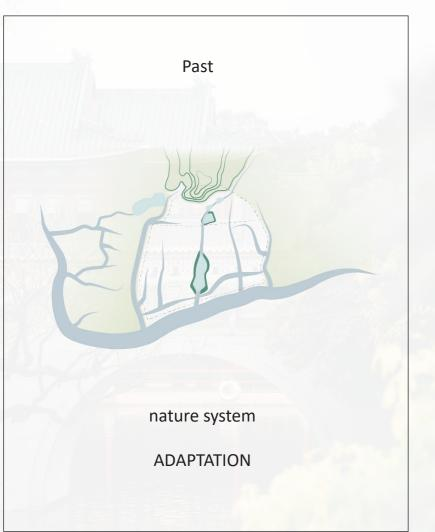
POOR LIVING QUALITY

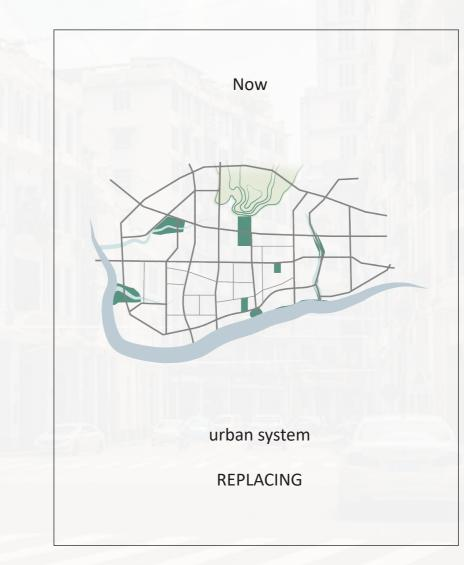
LOSS OF BIODIVERSITY

How to deal with the problems

?


System in the past and now





A LANDSCAPE-NATURE NETWORK IS NEEDED

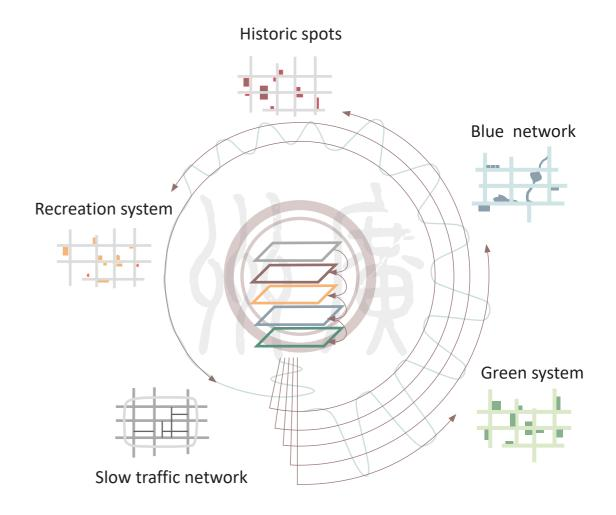
A LANDSCAPE-NATURE NETWORK IS



A LANDSCAPE-NATURE NETWORK IS



A LANDSCAPE-NATURE NETWORK IS



RESEARCH OBJECTIVE

Design the metropolitan landscape-nature network in Guangzhou in order to create a social-ecological inclusive and futureproof Guangzhou.

Sub-questions

- 1. How does the landscape-nature network function in Guangzhou?
- 2. What are the principles and strategies to develop a metropolitan landscape-nature network?
- 3. How can applying the landscape-nature network improve the urban environment and living conditions in Guangzhou through design?
- 4. What can be learned from Guangzhou for the creation of a landscape-nature network and what needs to be developed further?

Sub-questions

1. How does the landscape-nature network function in Guangzhou?

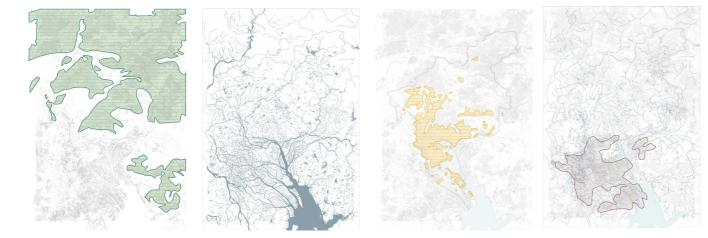
2. What are the principles and strategies to develop a metropolitan landscape-nature network?

3. How can applying the landscape-nature network improve the urban environment and living conditions in Guangzhou through design?

4. What can be learned from Guangzhou for the creation of a landscape-nature network and what needs to be developed further?

A CITY OF "MOUNTAIN-CITY-AGRICULTURE-WATER"

City scale




Mountain

Water

City

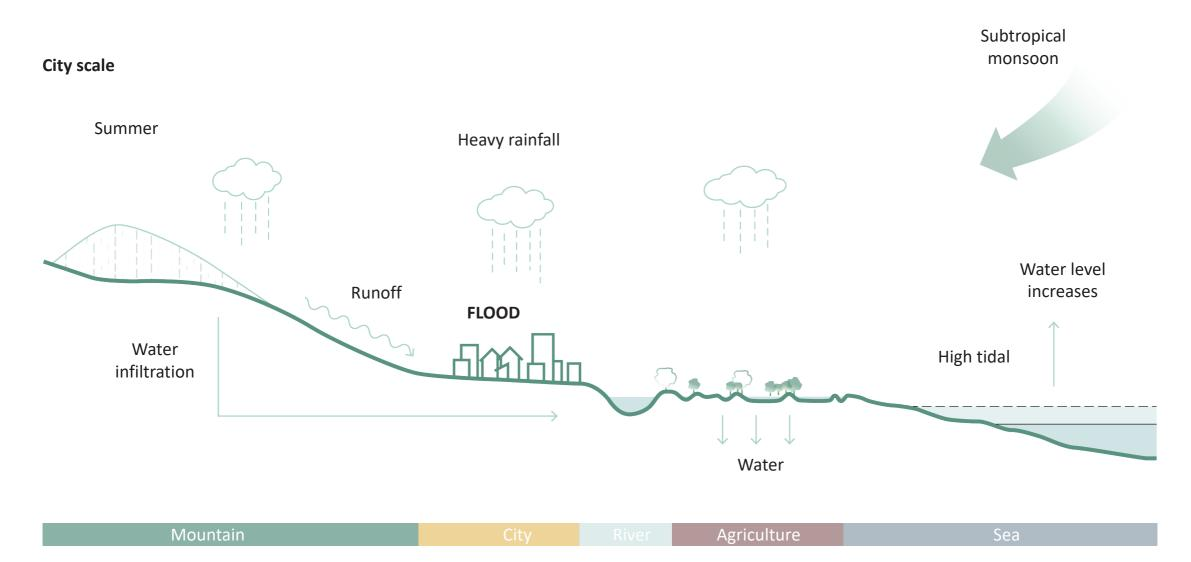
Agriculture



Why it leads to proplems

?

GREEN SPACE & FLOODING?

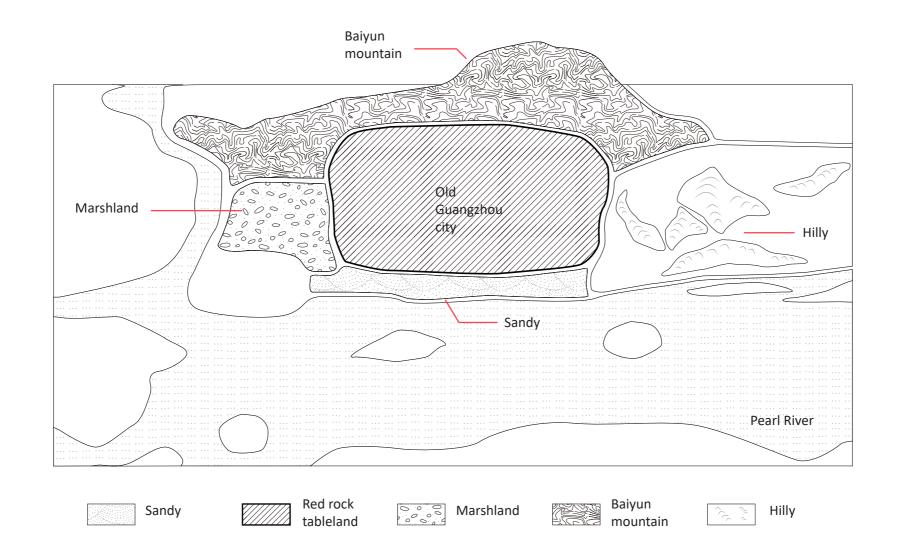


CITY WAS ALWAYS PART OF LANDSCAPE AND NATURE



羊城山水形胜, 1892 Source: https://news.dayoo.com/guangzhou/202108/29/139995_54033673.htm

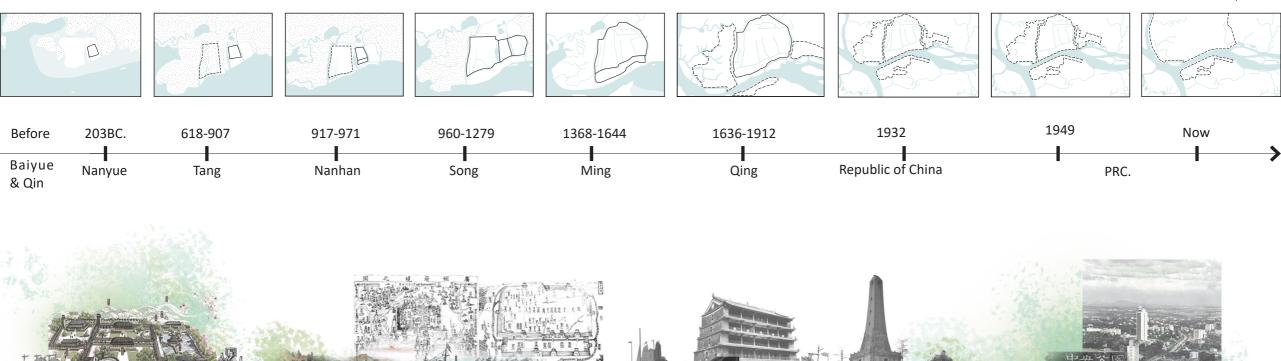
Landform of Guangzhou city in history

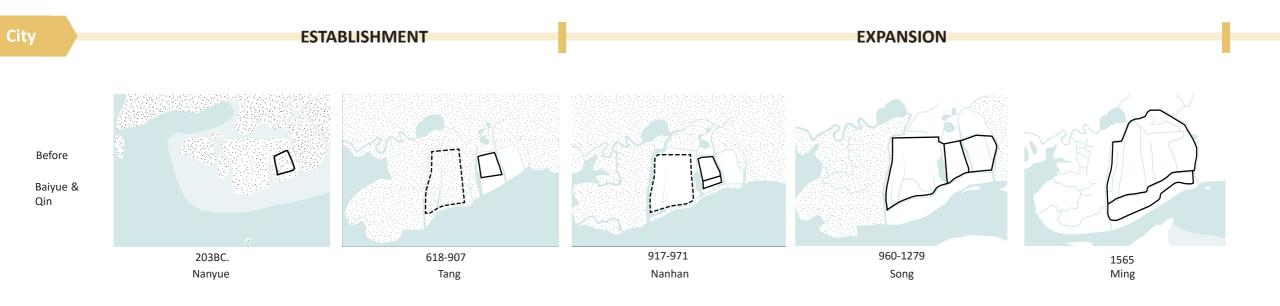


Feifan Guan , 2010 Source: Master thesis

Changes and development in Guangzhou

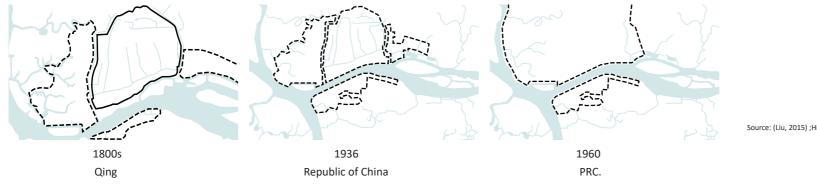
Source: (Liu, 2015) ;Historical maps of Guangzhou; (Guan, 2010) Redrawed by author





ARRANGEMENT





Source: (Liu, 2015) ;Historical maps of Guangzhou; (Guan, 2010) Redrawed by author







Pace Royal gardens + wild nature


Public defined landscape views

Source: Nanyue historic museum

Nanyue palace

Public park system

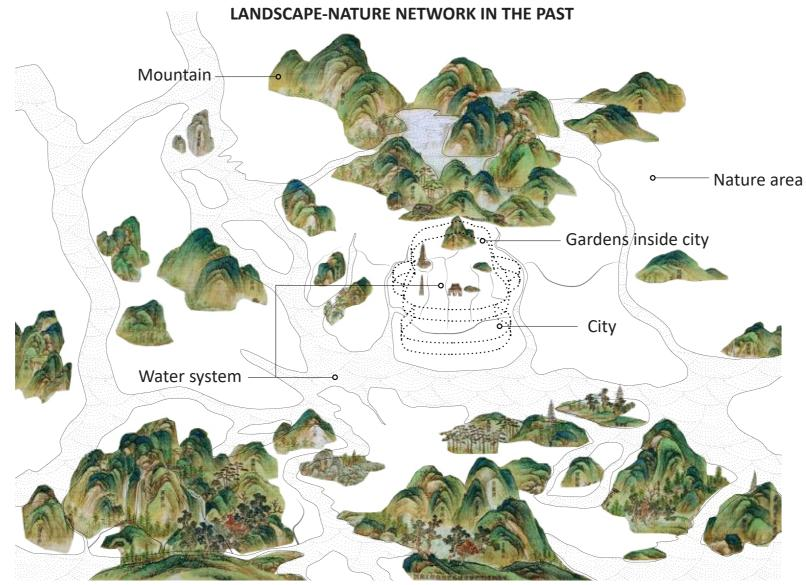
Creek



Water system in Nanyue palace




Source: 广州府舆图,1685





LANDSCAPE-NATURE NETWORK CLOSELY CONNECTED WITH PEOPLE

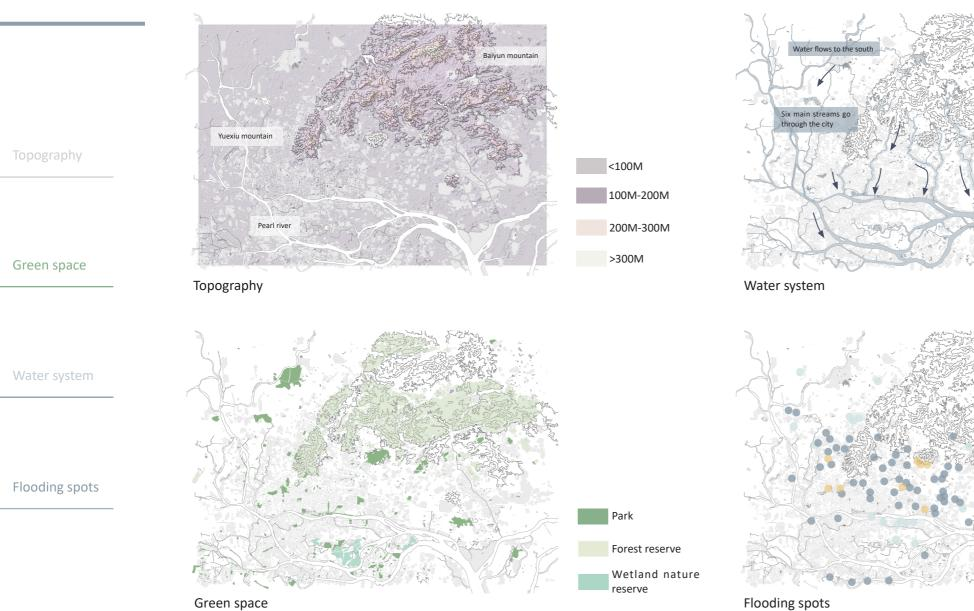


THE CITY TO RE-EMBRACE LANDSCAPE AND NATURE



Source: Google picture

NATURAL



Baiyun mountain & reserviors

River/Lake

Tributary

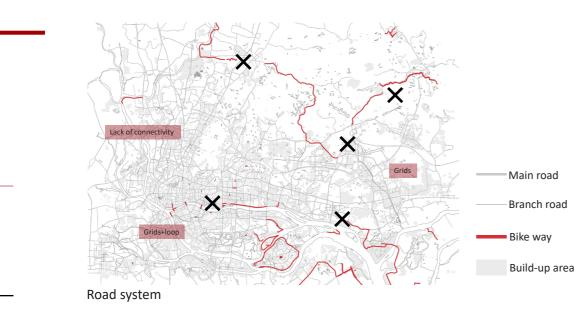
serious

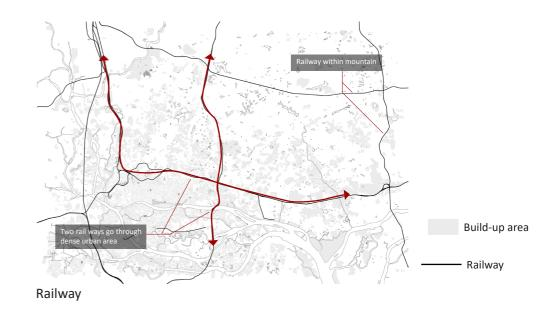
middle

low

SOCIAL

Road system





Population

Railway

Recreation & historic spots

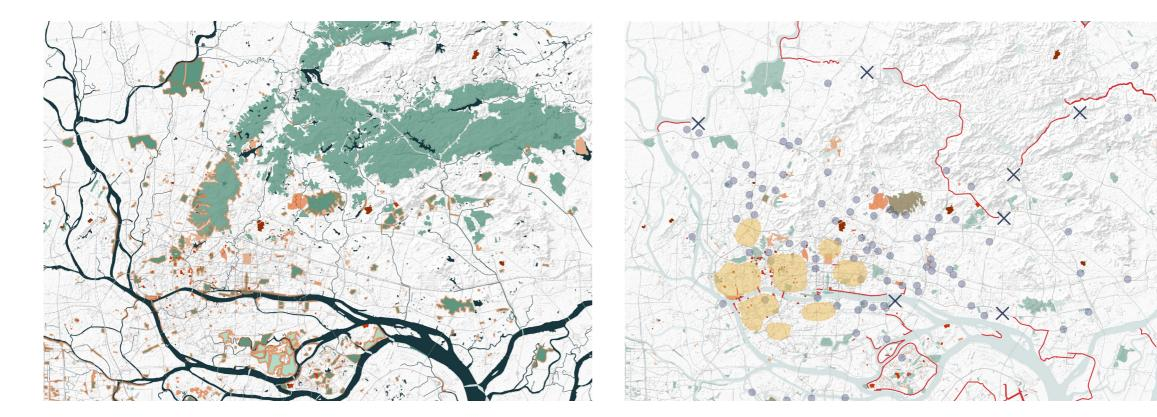


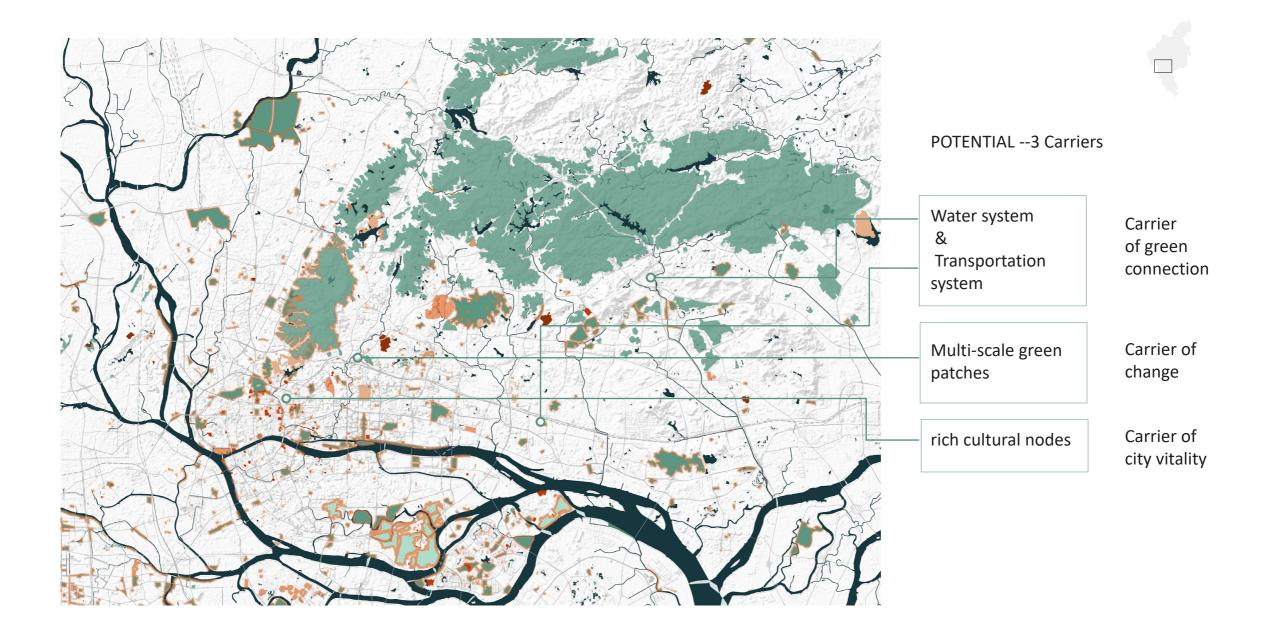


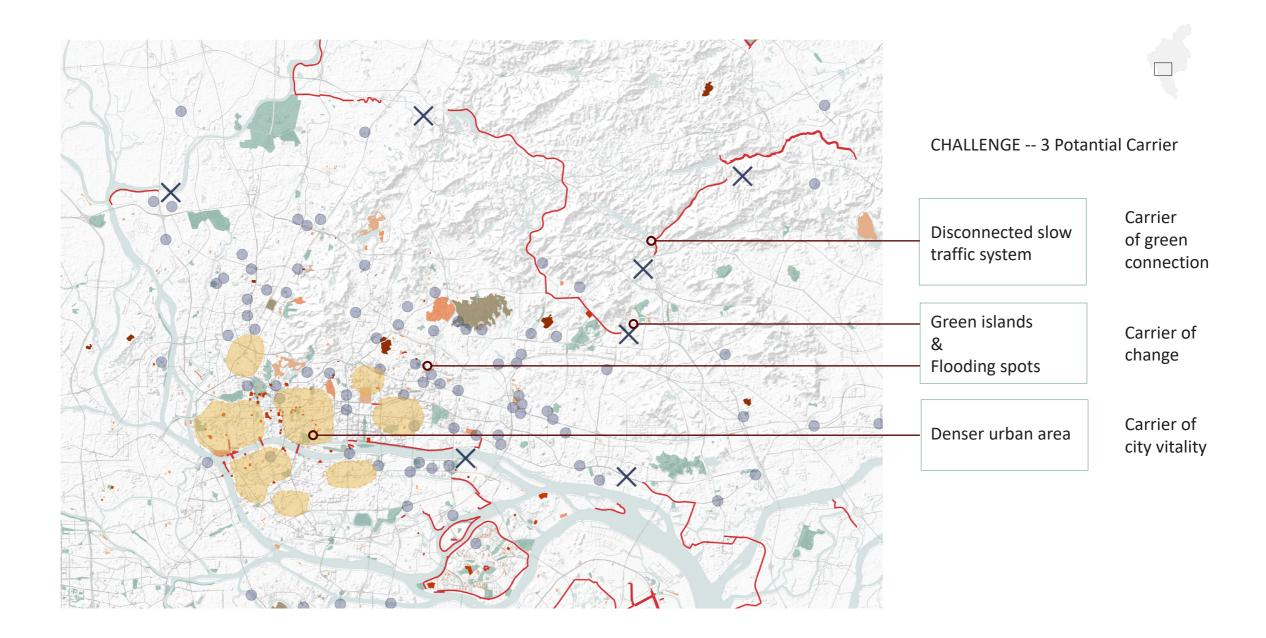
Recreation & historic spots

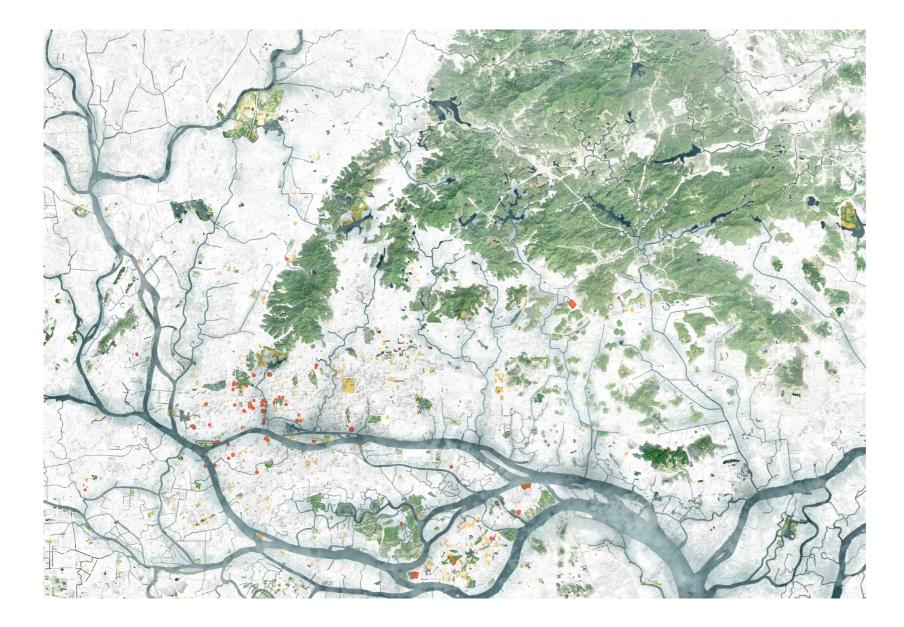
POTENTIAL

CHALLENGE









LANDSCAPE STRUCTURE

Green as Base

Water as Backbone

Recreational & Historic nodes as Highlights

Sub-questions

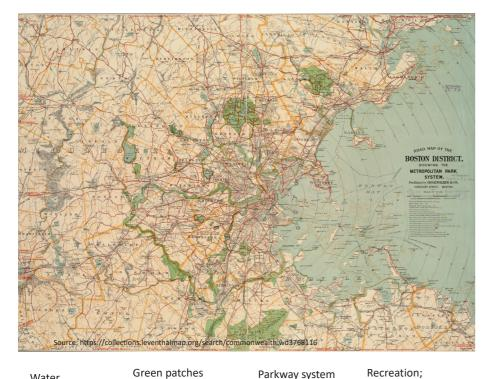
1. How does the landscape-nature network function in Guangzhou?

2. What are the principles and strategies to develop a metropolitan landscape-nature network?

3. How can applying the landscape-nature network improve the urban environment and living conditions in Guangzhou through design?

4. What can be learned from Guangzhou for the creation of a landscape-nature network and what needs to be developed further?

BOSTON'S PRACTICE OF METROPOLITAN PARK



Water

Green patches (historic landscape)

Parkway system







historic landscape



5 types of patches

connections





Riverfront

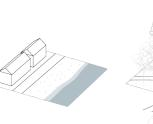


Innerbay shores and island and tidle estuary



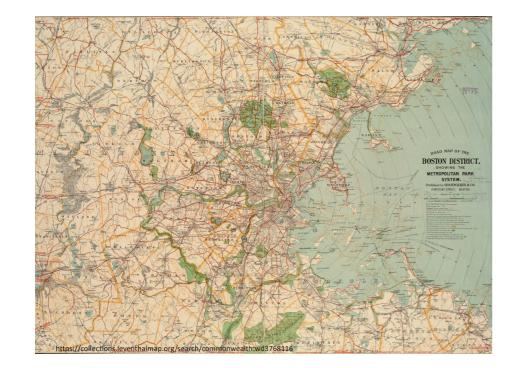
Small squares and parks in dense populated area






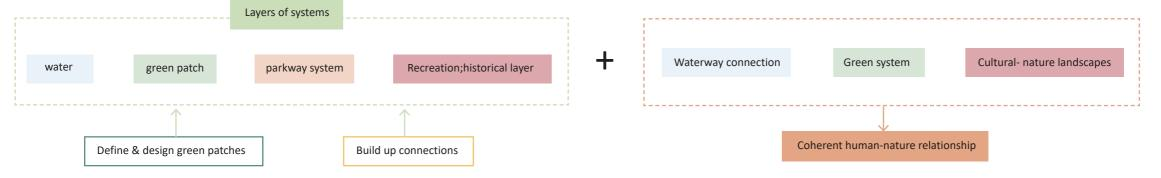


Boston Metropolitan Park



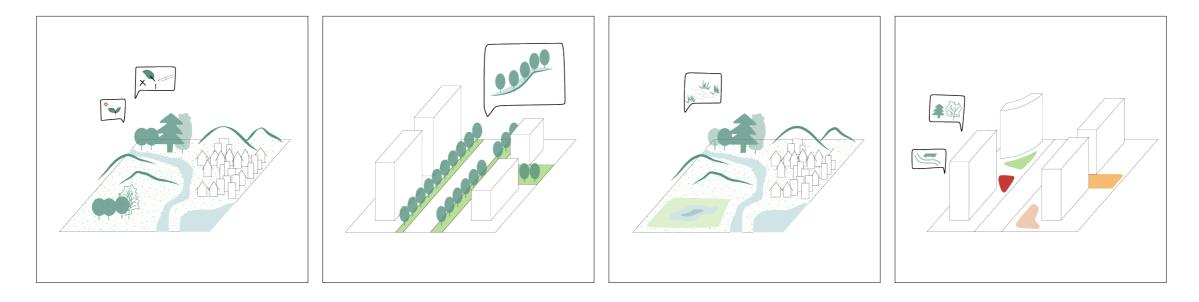
City as part of landscape and nature





STRATEGIES

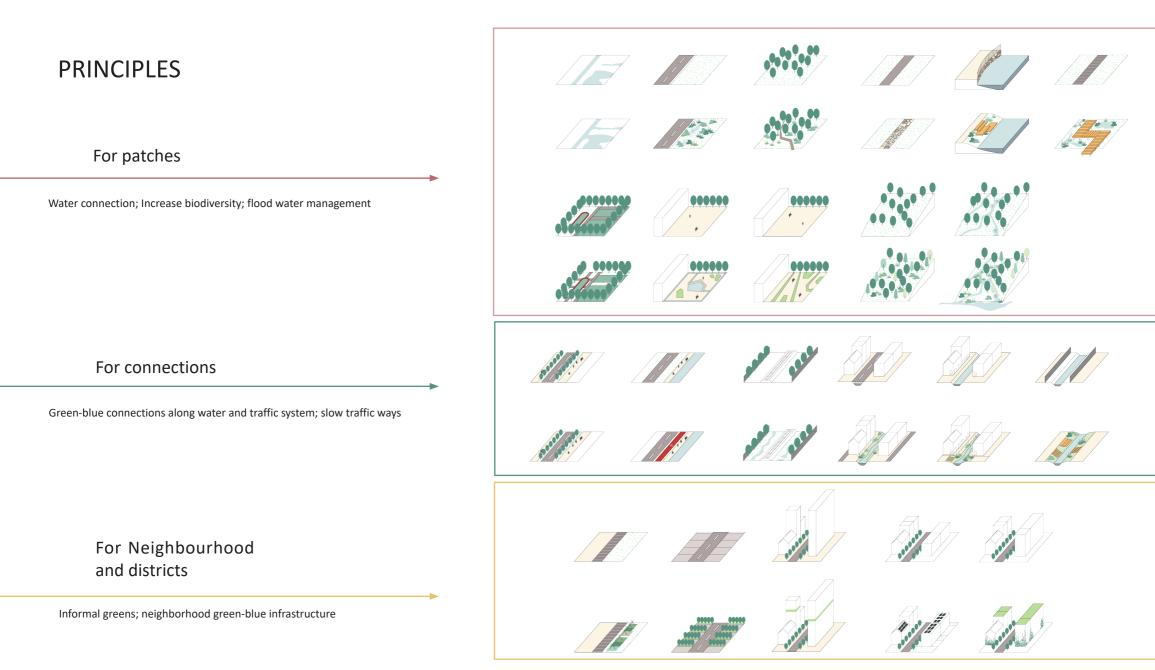
A LANDSCAPE-NATURE NETWORK IN GUANGZHOU



Preserve green patches and blue space

Add connections and neiborghhood penetration

Increase the resilience capacity Ecological concern Involve recreation and historic spots



Sub-questions

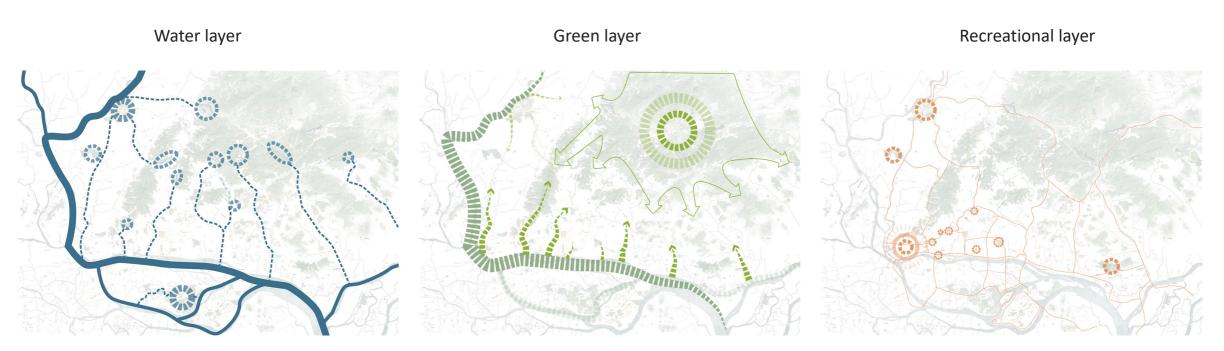
1. How does the landscape-nature network function in Guangzhou?

2. What are the principles and strategies to develop a metropolitan landscape-nature network?

3. How can applying the landscape-nature network improve the urban environment and living conditions in Guangzhou through design?

4. What can be learned from Guangzhou for the creation of a landscape-nature network and what needs to be developed further?

STRATEGIES FOR THE PARK SYSTEM



Water as the backbone

Green patches and connections

Culture identity and activity space

Guangzhou Metropolitan Park

Preserve green

Create corridors

Revitalize old city

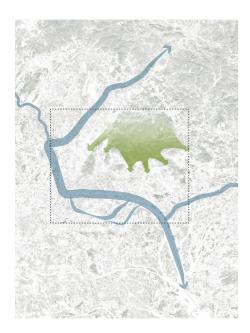
Restore cultural memories

Interactive slow traffic

MAIN STRUCTURES OF THE PARK SYSTEM

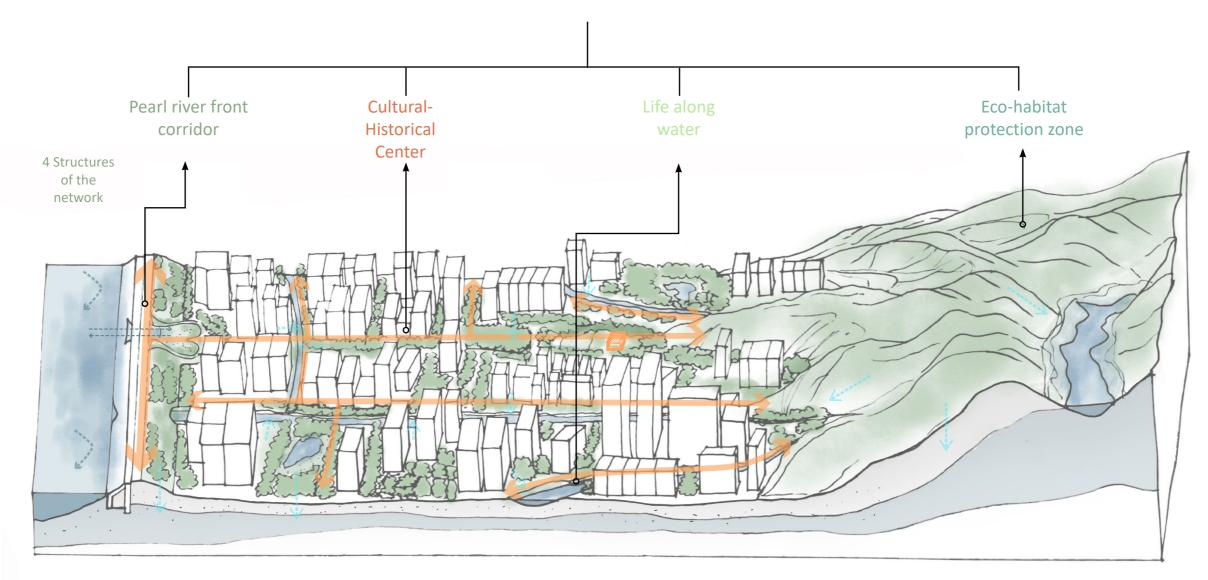
Four critical areas

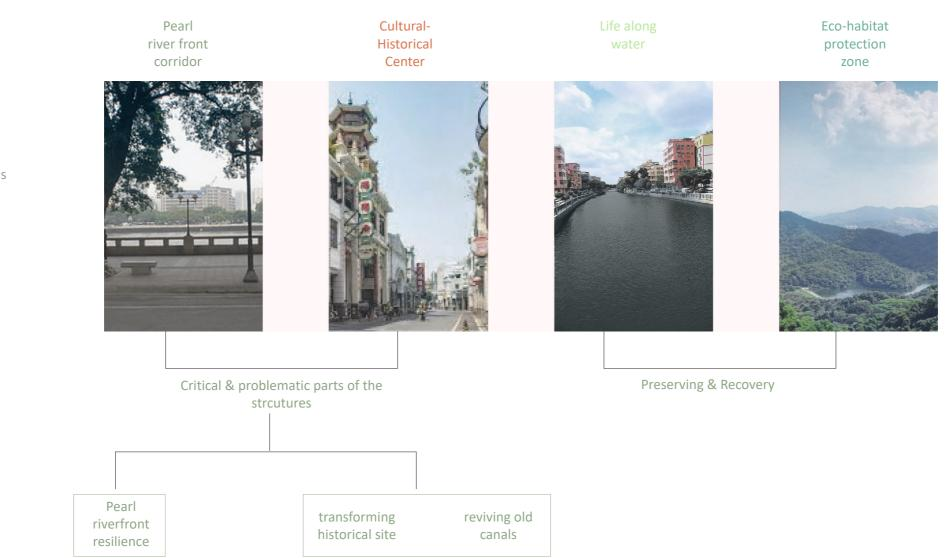
pearl riverfront corridor cultural-historical center eco-habitat protection zone inner city riverfront(live with water)





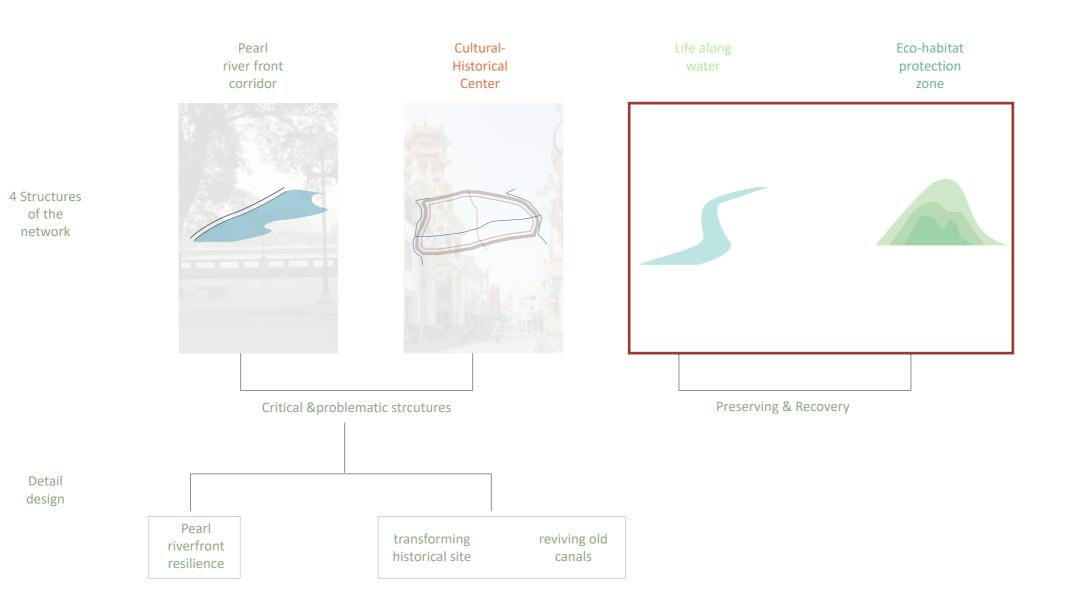
A NEW LANDSCAPE-NATURE NETWORK





4 Structures of the network

> Detail design







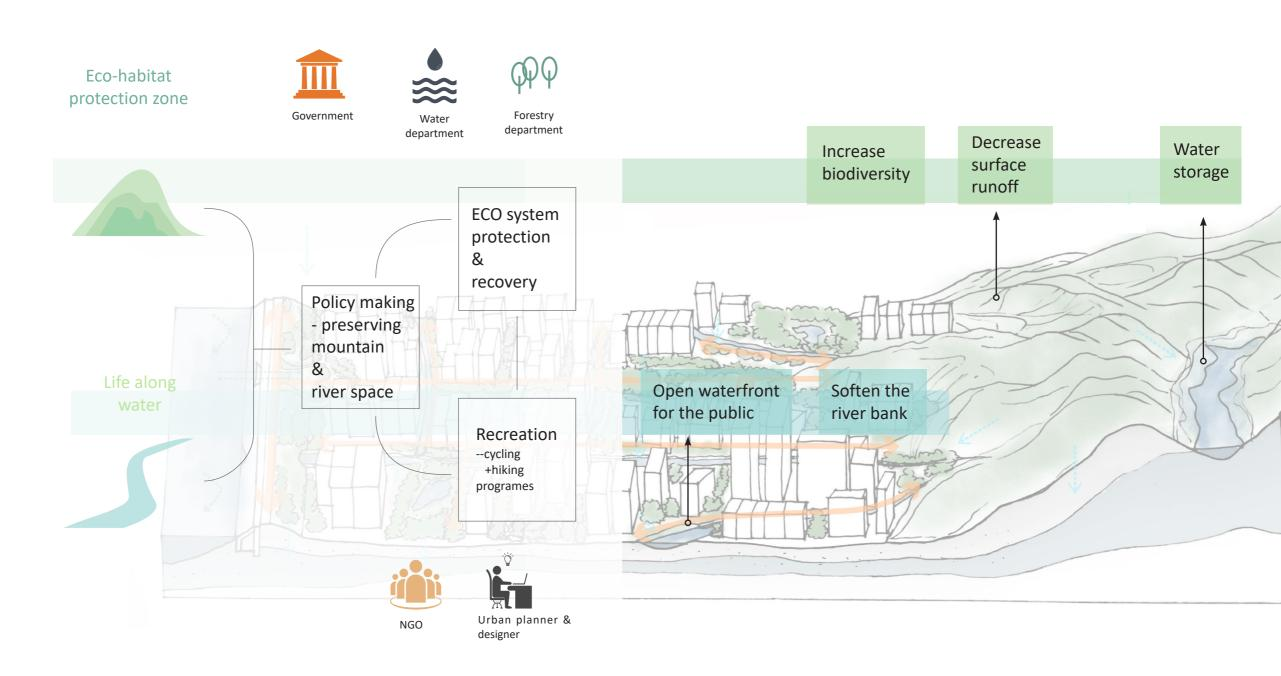
Government

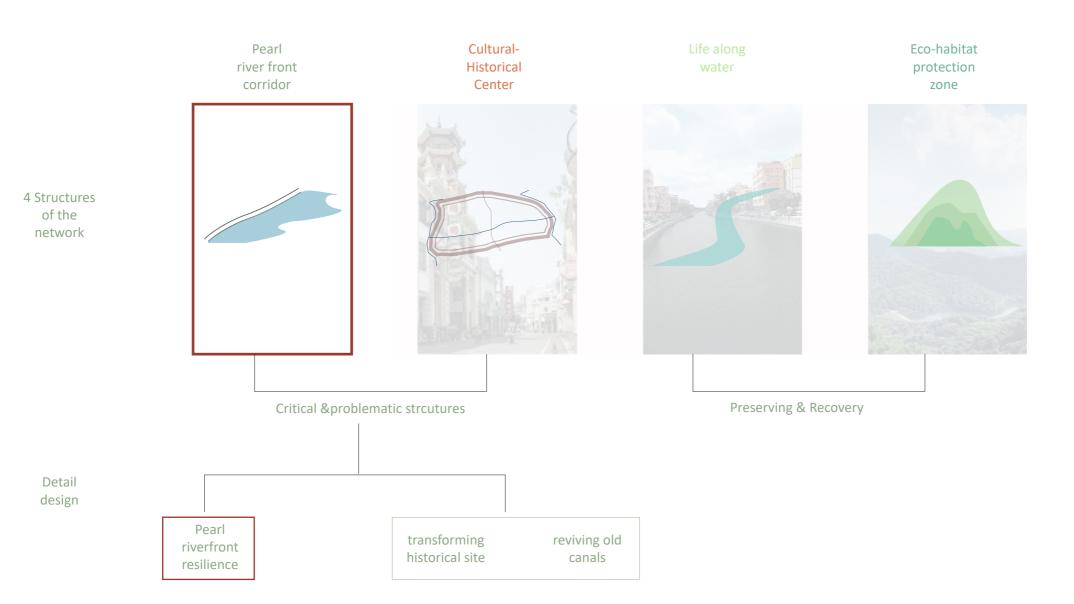


 \approx

Water





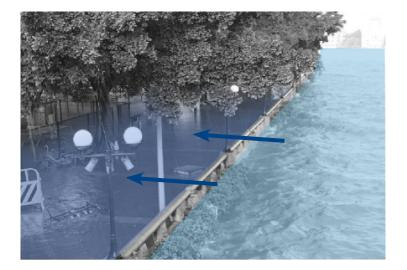


PEARL RIVER WATERFRONT CORRIDOR



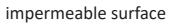
museum historical area parks recreation waterfront parkway/ blue way





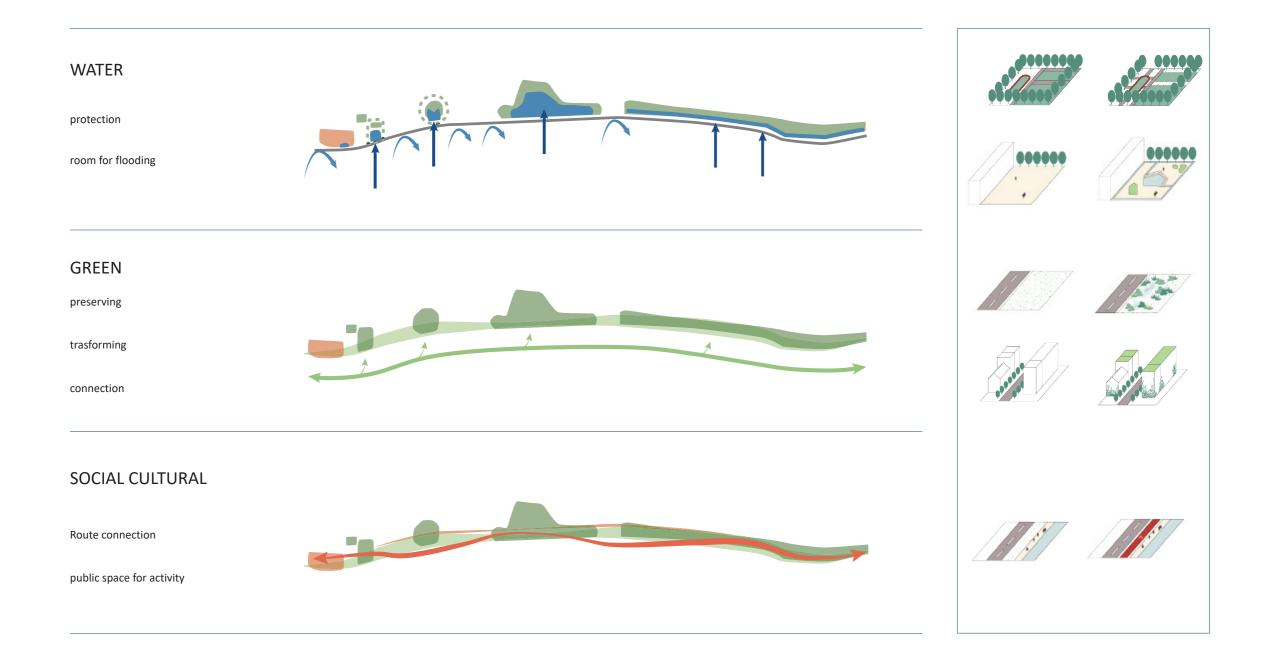
Flooding



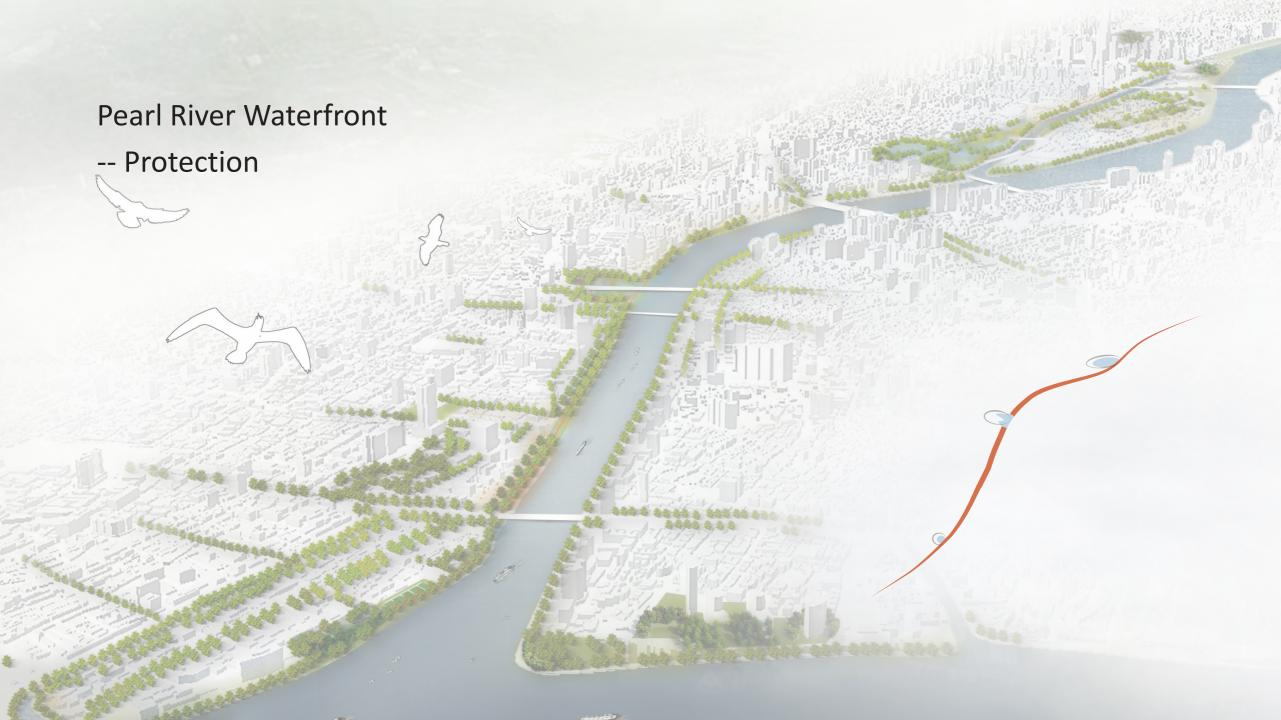


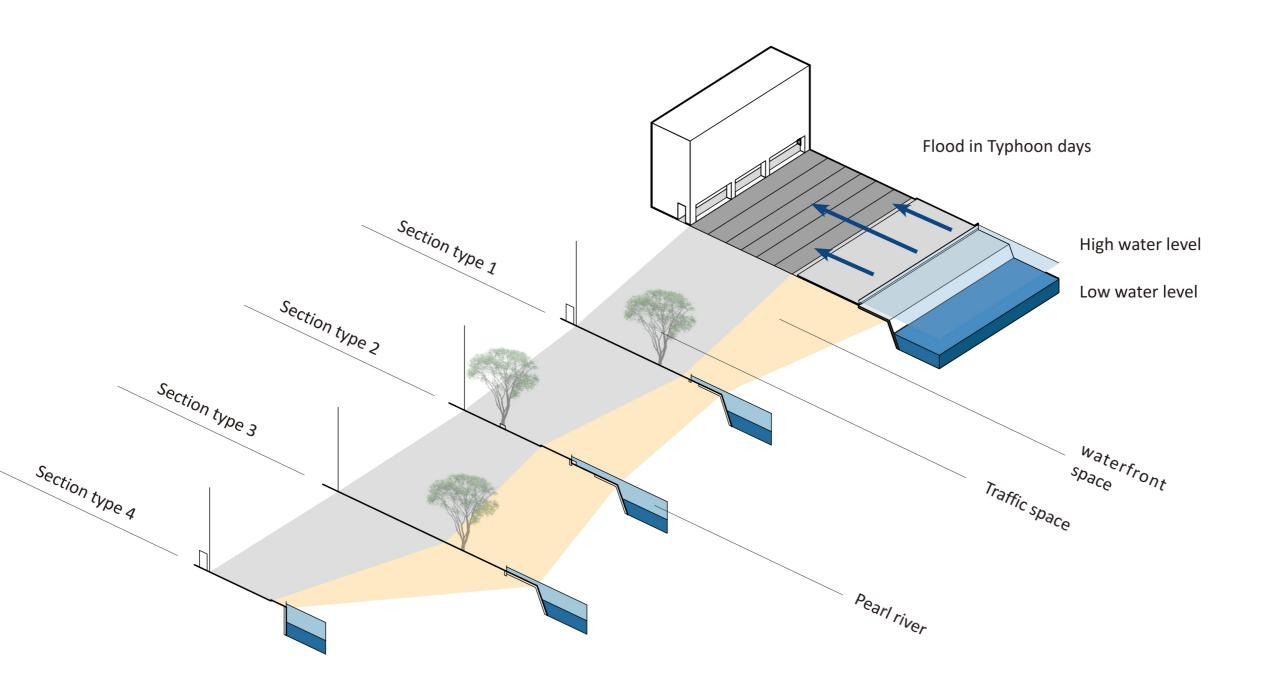


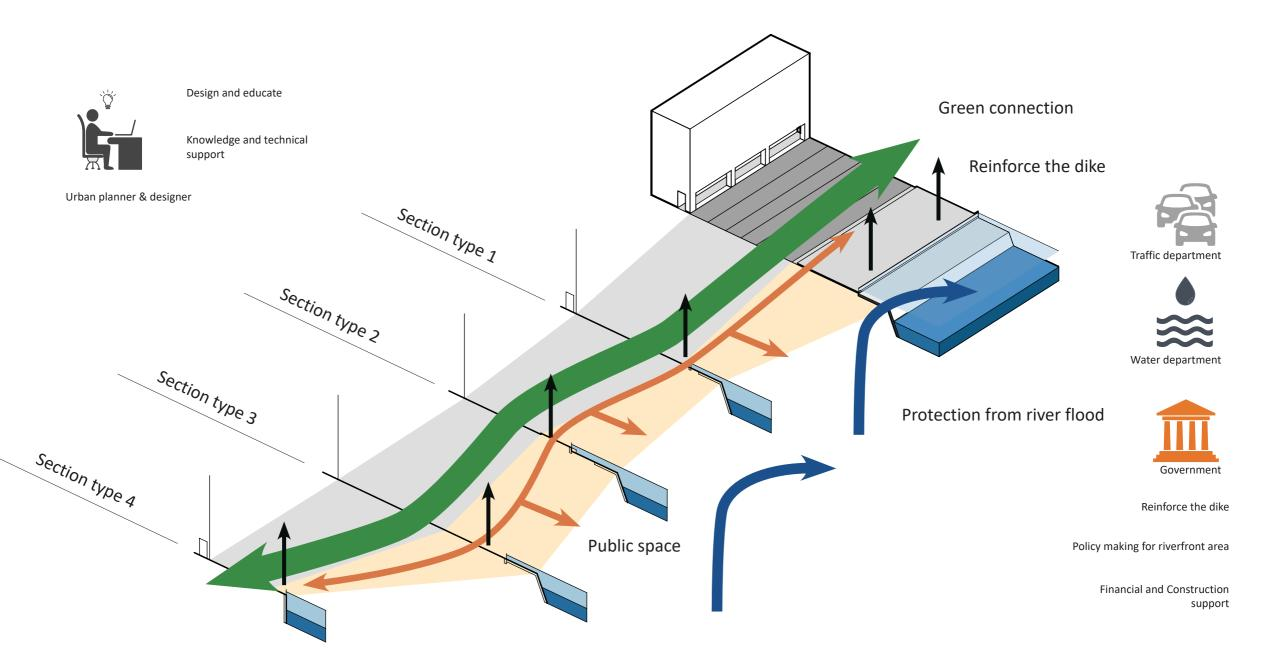
Monofunction

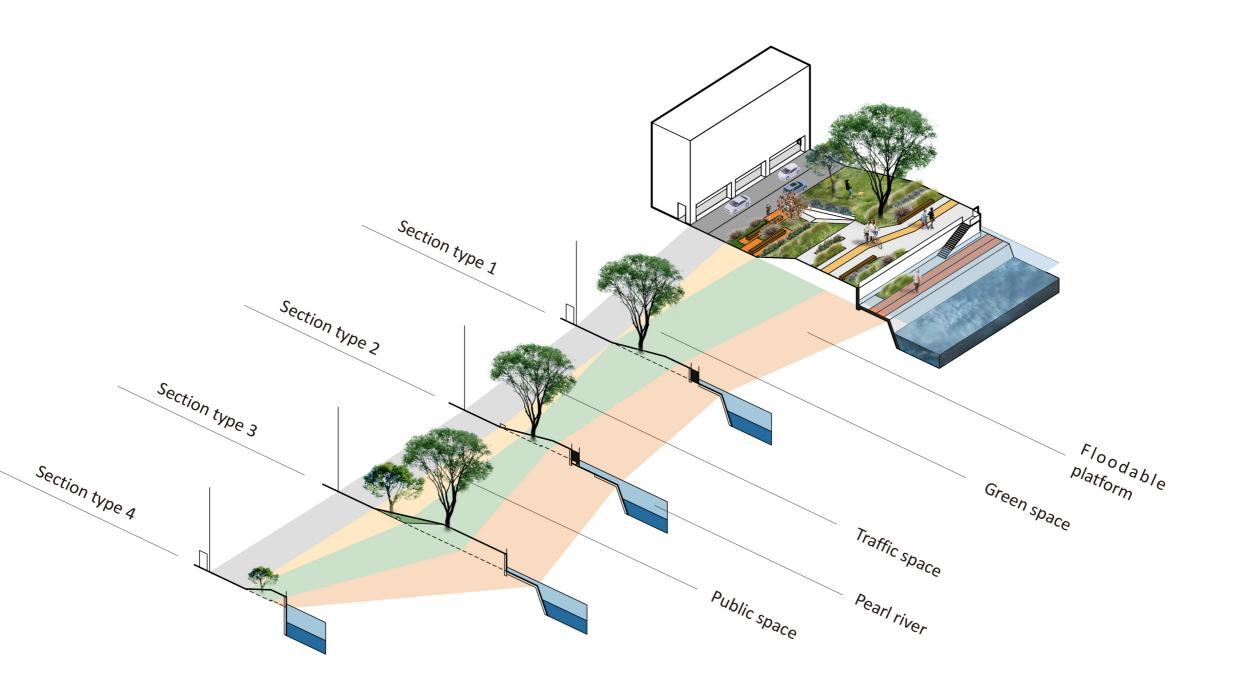


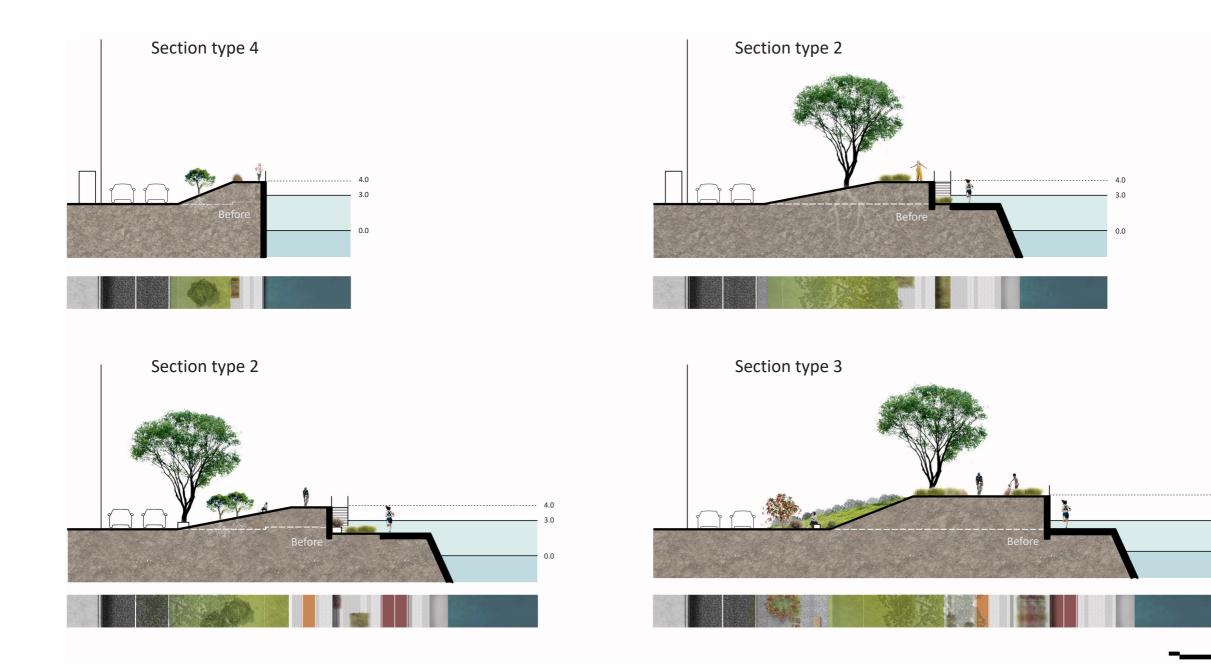












3.0

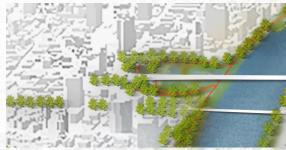
0.0

Pearl River Waterfront--Floodable area





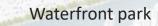
Haizhu square





Waterfront sports area

Pearl River Waterfront--Floodable area





Waterfront sports area

Haizhu square

History of Haizhu square

1900

Because of the commercial development, it used to be market for fruits and vegatable.





1938

It was bombed and destroyed in the war in 1938

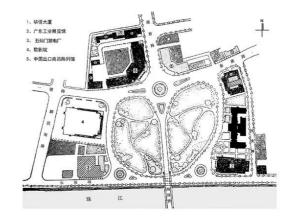


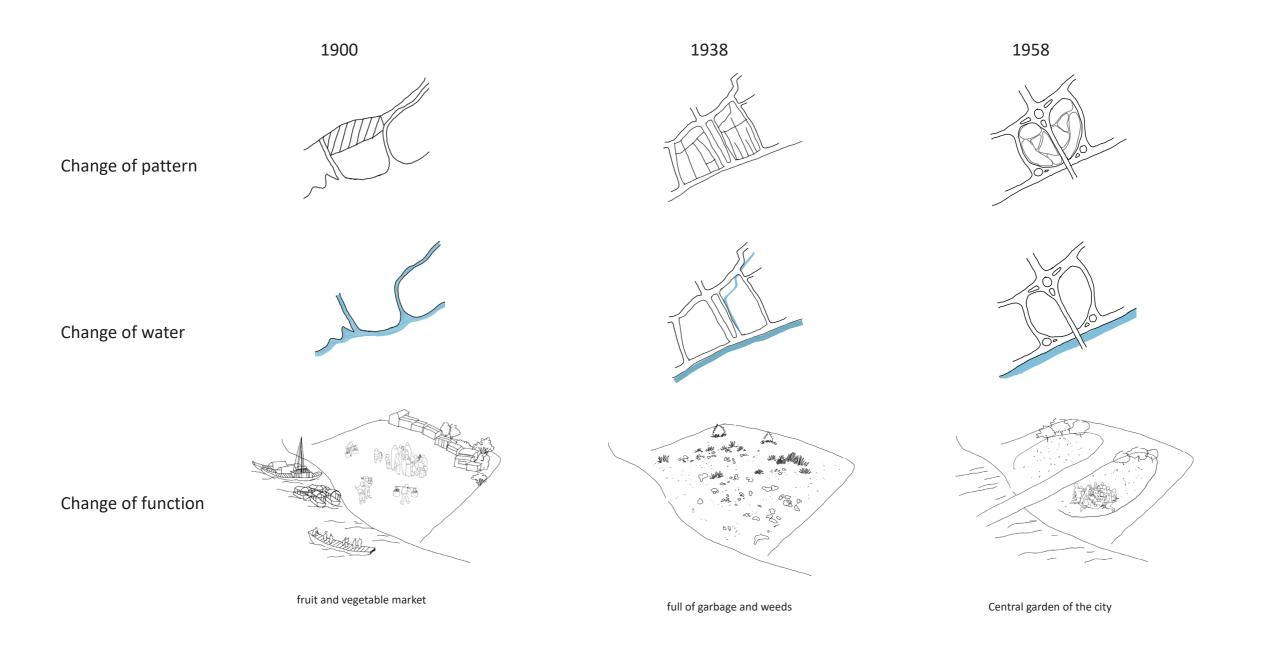


1958

Haizhu Square came into being. It was designed as the central garden of the city



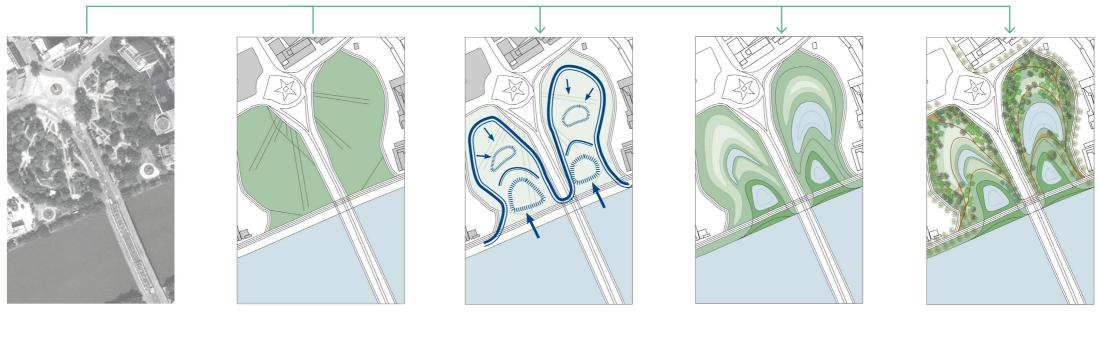




Haizhu square

Current situation

Design exploration



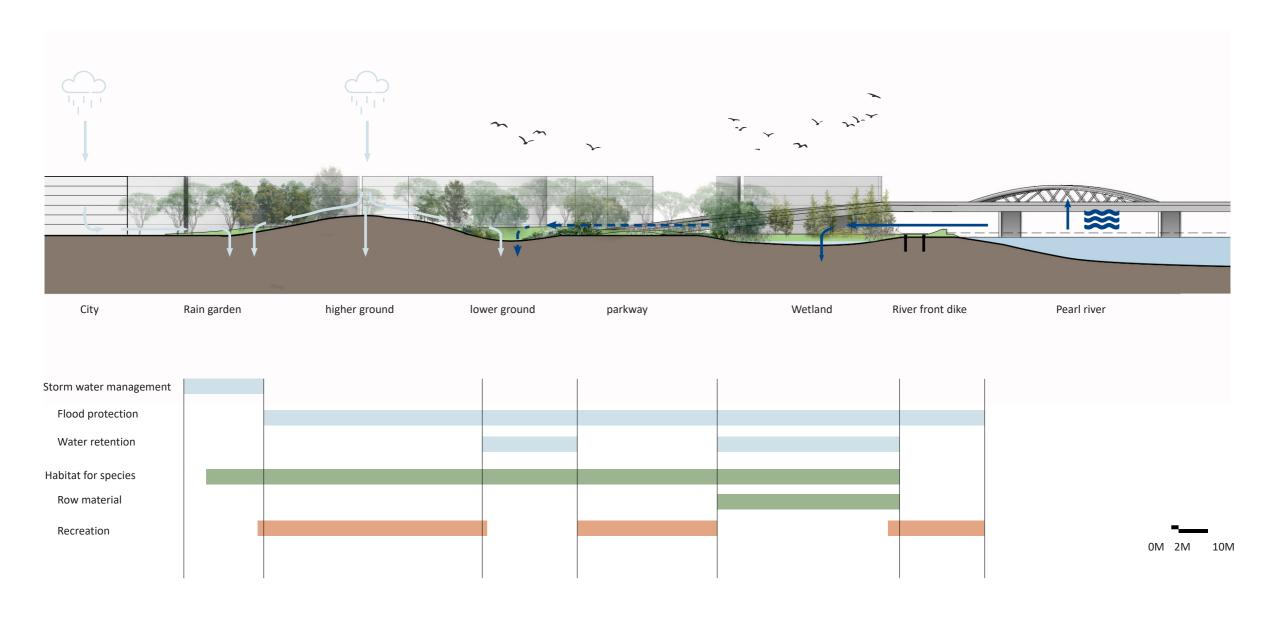
Water

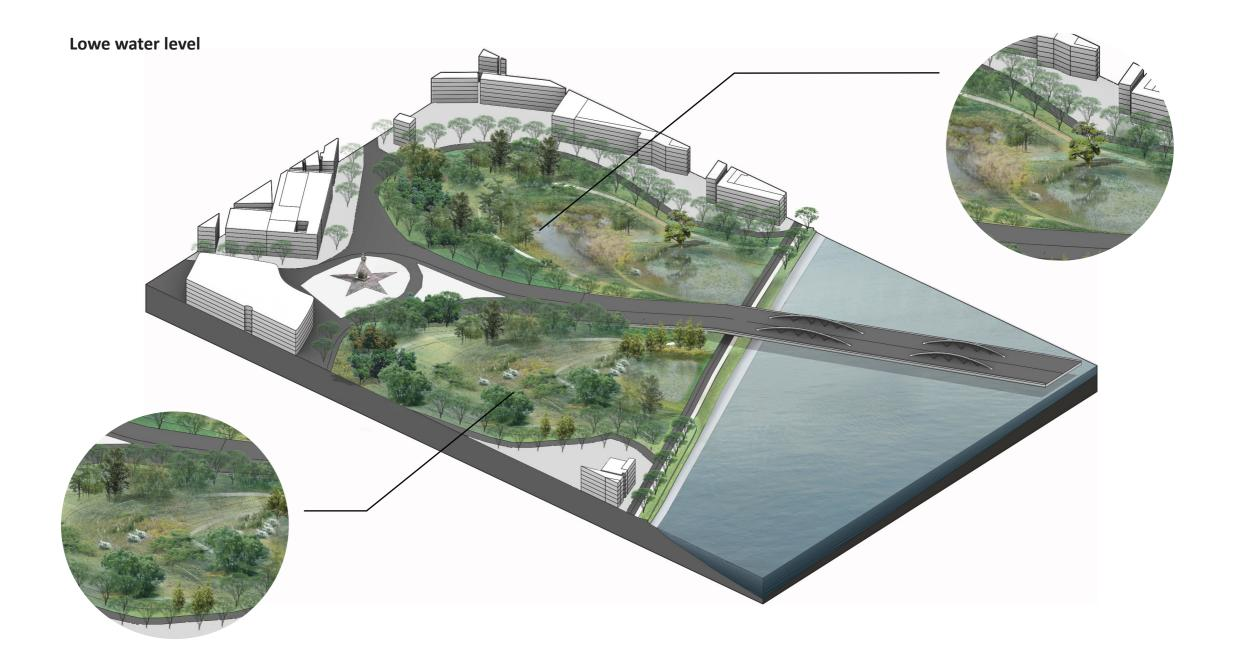
Green

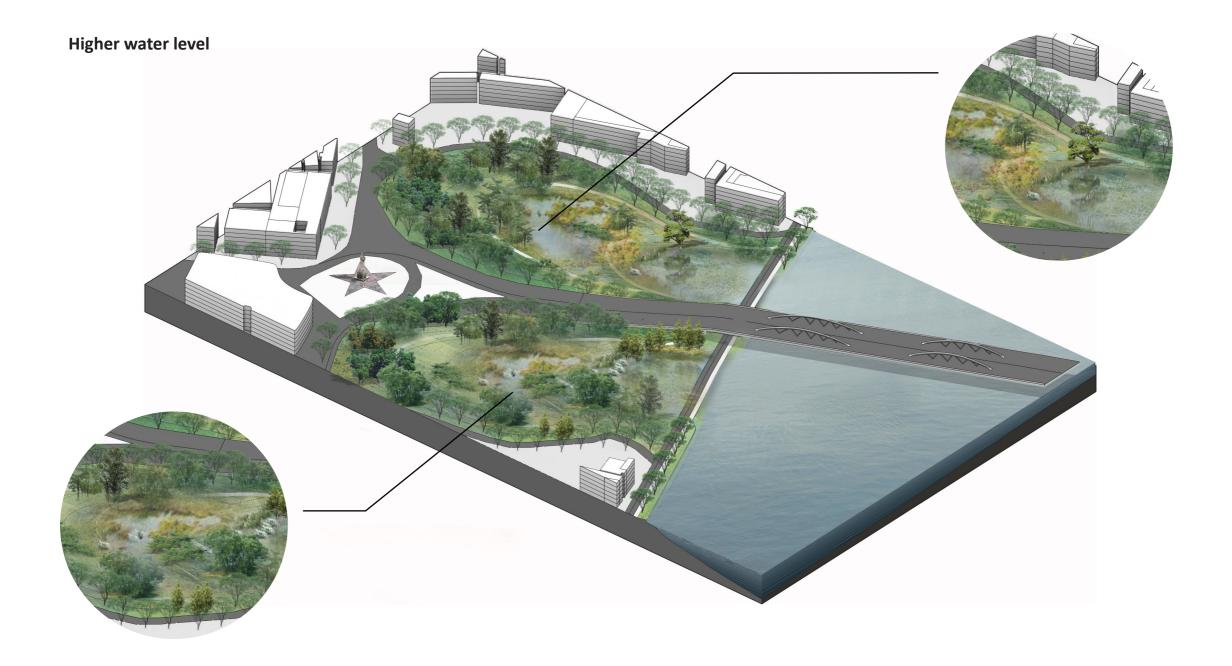
Recreation



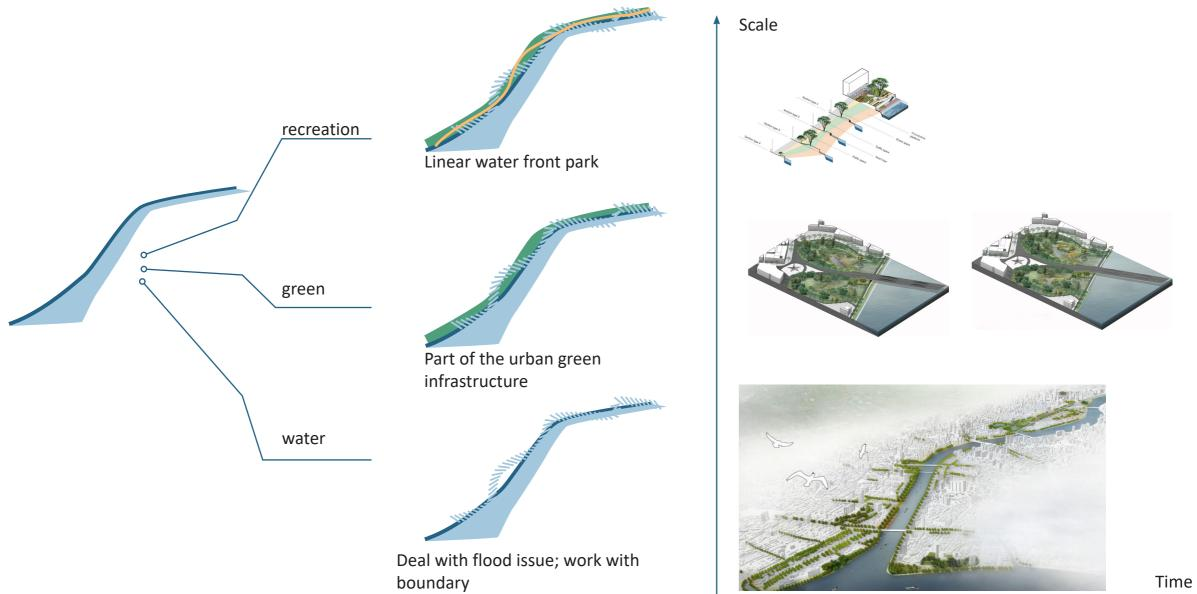
Section

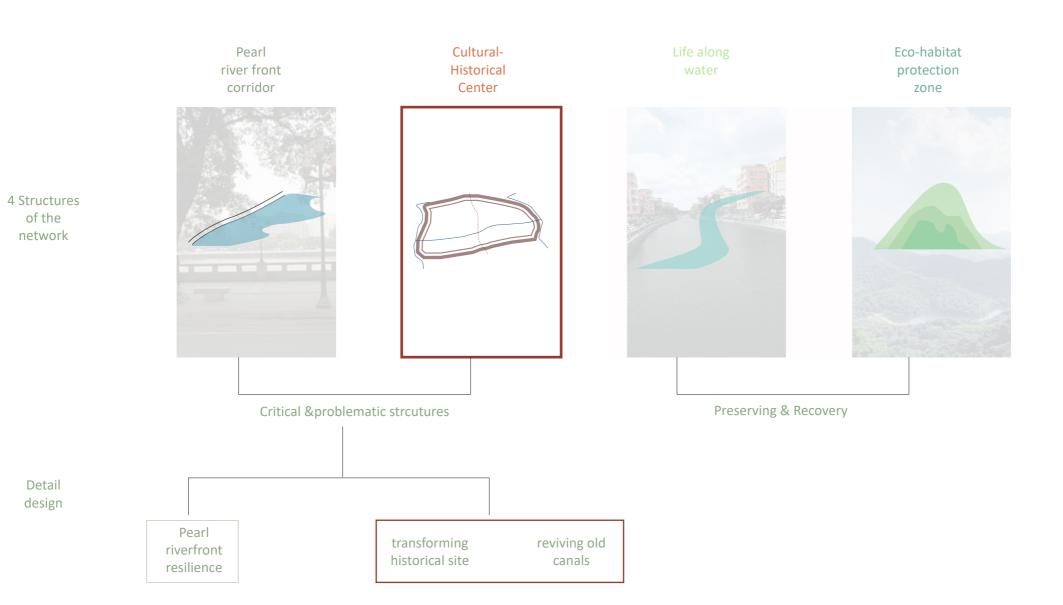


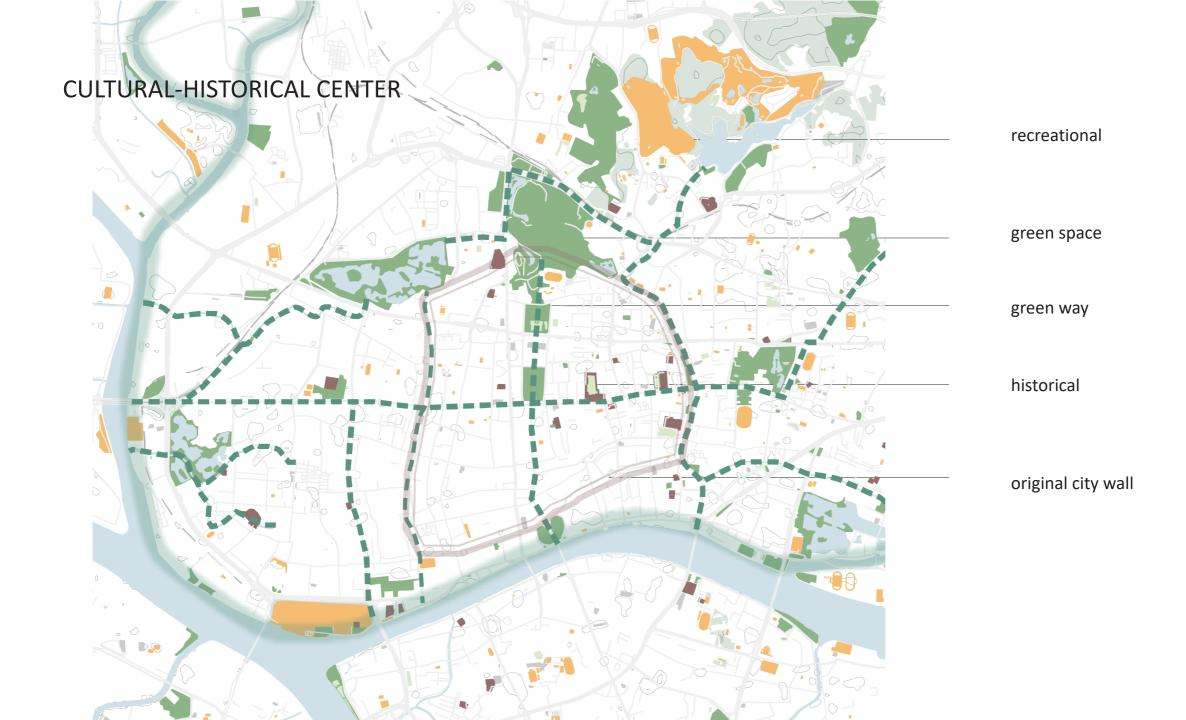




Lessons learned











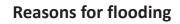
Storm water flooding

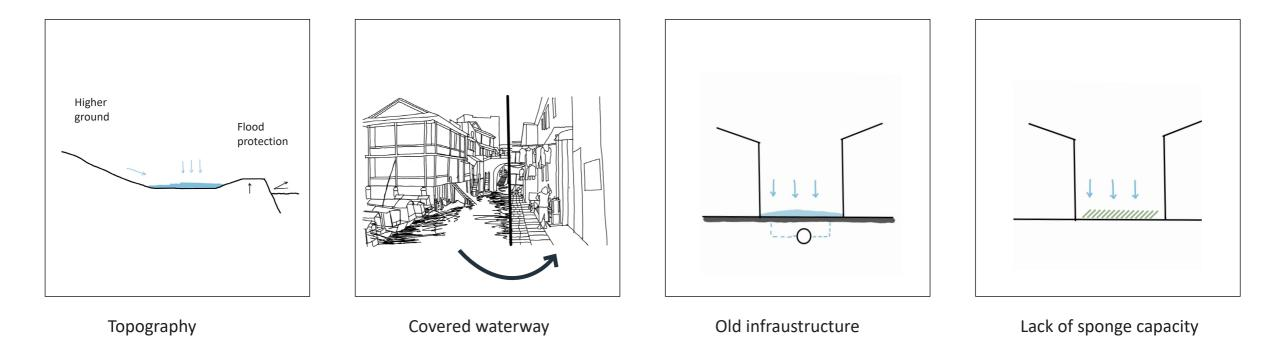


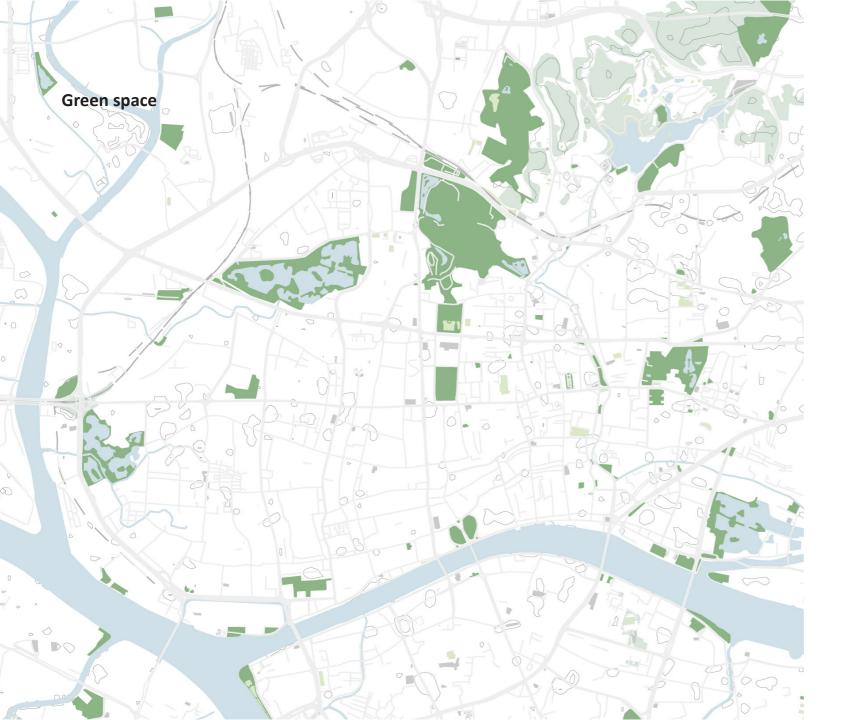


Lack of Green connection

Historical memory loss







Moutain parks

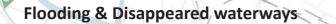
Wetland parks

city park

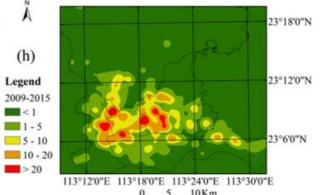
Memorial parks

Other parks and squares

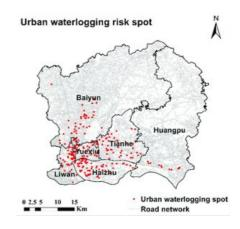
0M 500M 1500M



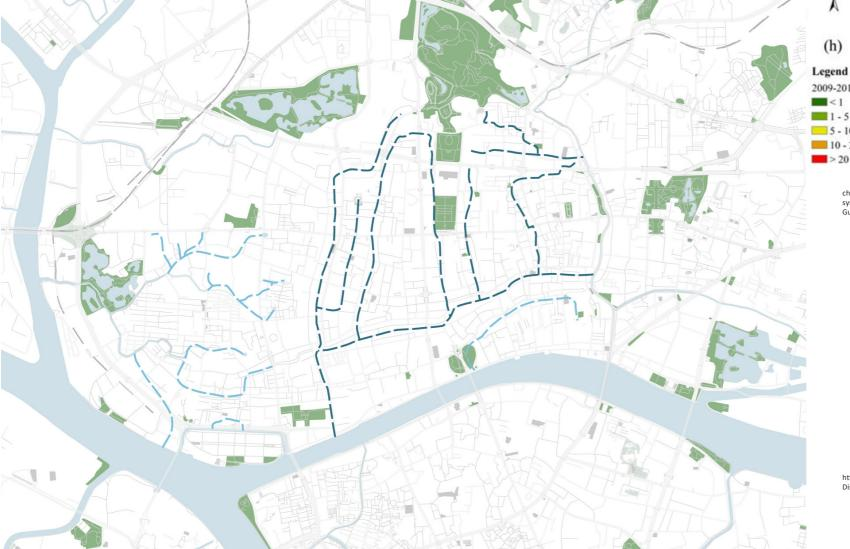
Overall urban flooding area



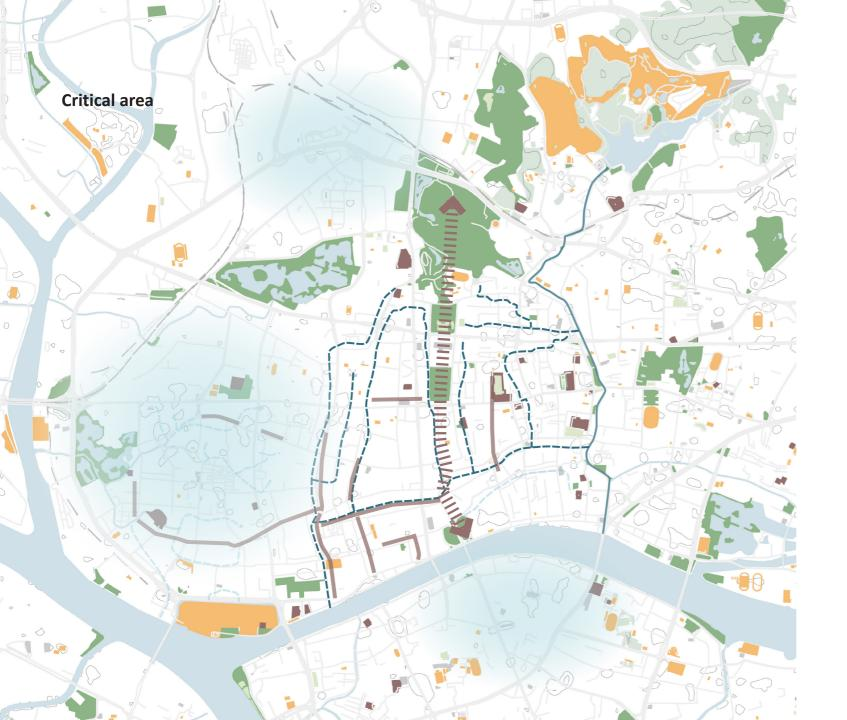
113°12'0"E 113°18'0"E 113°24'0"E 113°30'0"E 0 5 10Km chrome-extension://efaidnbmnnnbbcajpcgtcfefindmkaj/https://gp.sysu.edu.cn/sites/gp.live.dpcms4. sysu.edu.cn/files/inline-files/HuangH_WangX_2018_STE_The_changing_pattern_of_urban_flooding_ Guangzhou_China.pdf



https://www.researchgate.net/publication/325198553_Effects_of_Impervious_Surface_on_the_Spatial_ Distribution_of_Urban_Waterlogging_Risk_Spots_at_Multiple_Scales_in_Guangzhou_South_China







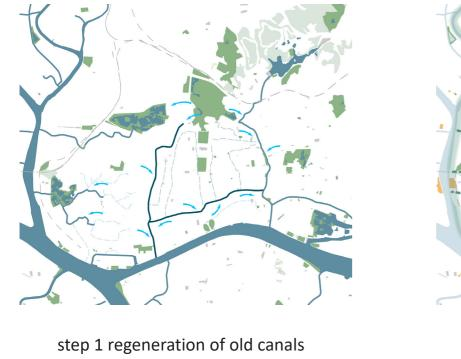
hold rain water where it is to relieve the draining pressure of west area

emphasize the cultural identity of the old city

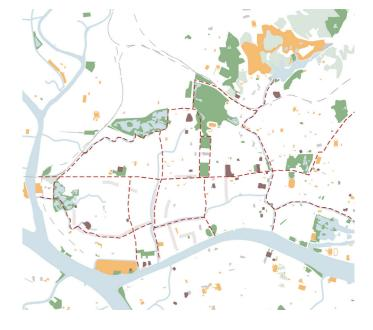
Recreational area and more green space inside old city

0M 500M 1500M


Strategies

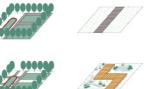


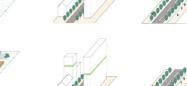




step 3 slow-life historical city







step 2 improve sponge capacity







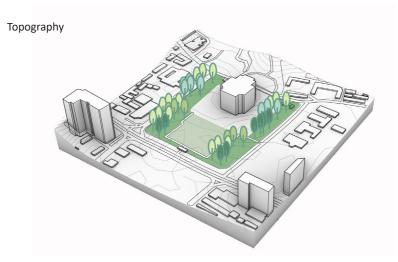
Cultural-Historical

Center s

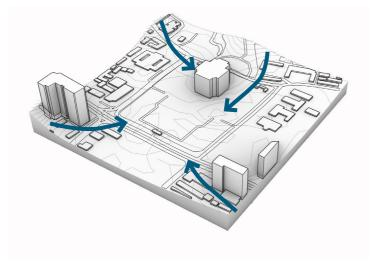
22 they


Green patch Zhongshan memorial park

Green patch-Zhongshan memorial park



Runoff flow



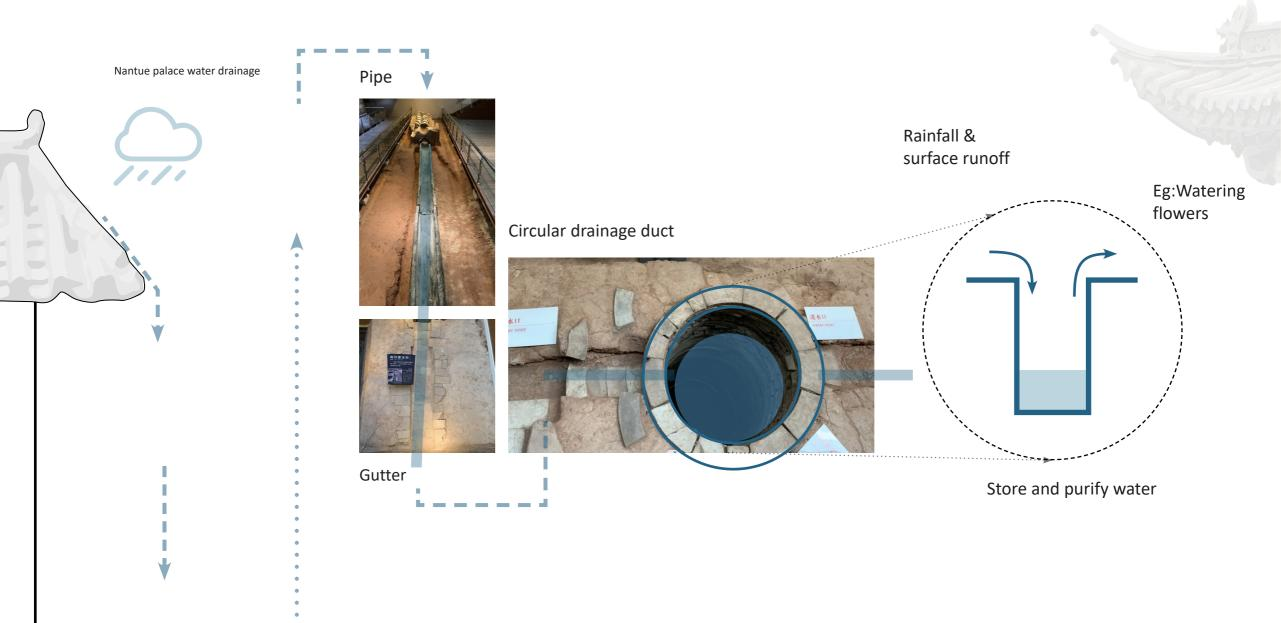


Water management wisdom from 2,000 years ago

Nantue palace garden

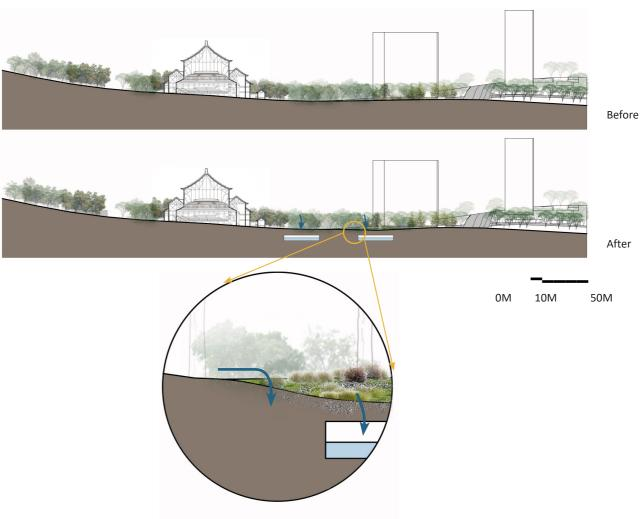


Water management wisdom from 2,000 years ago



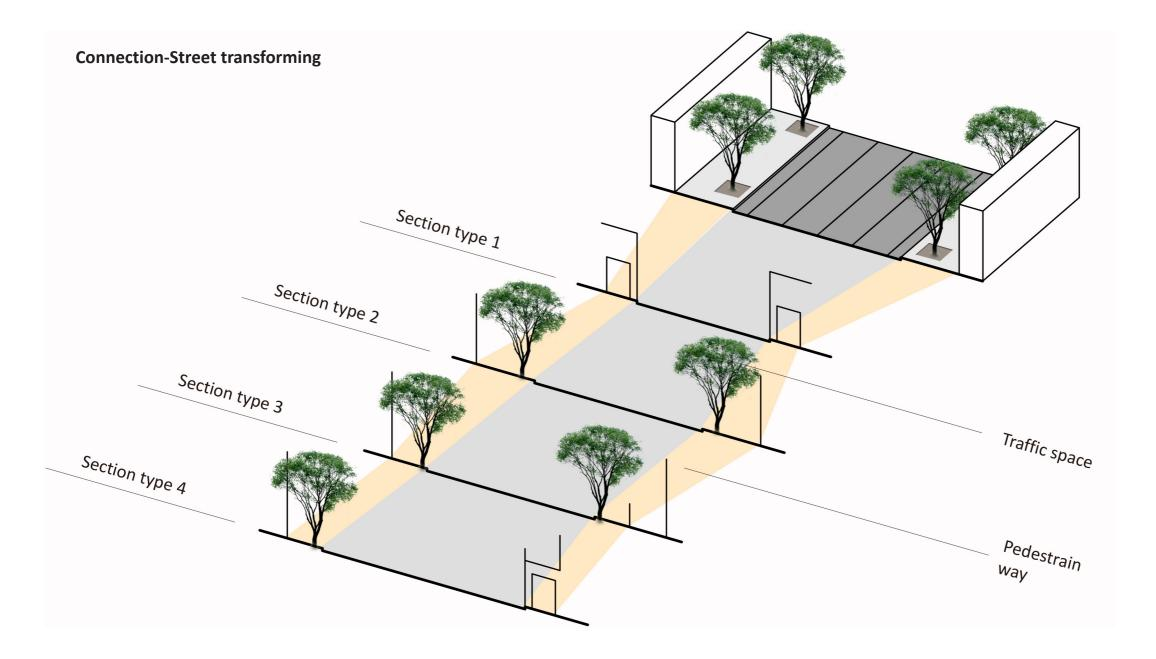
Green patch-Zhongshan memorial park

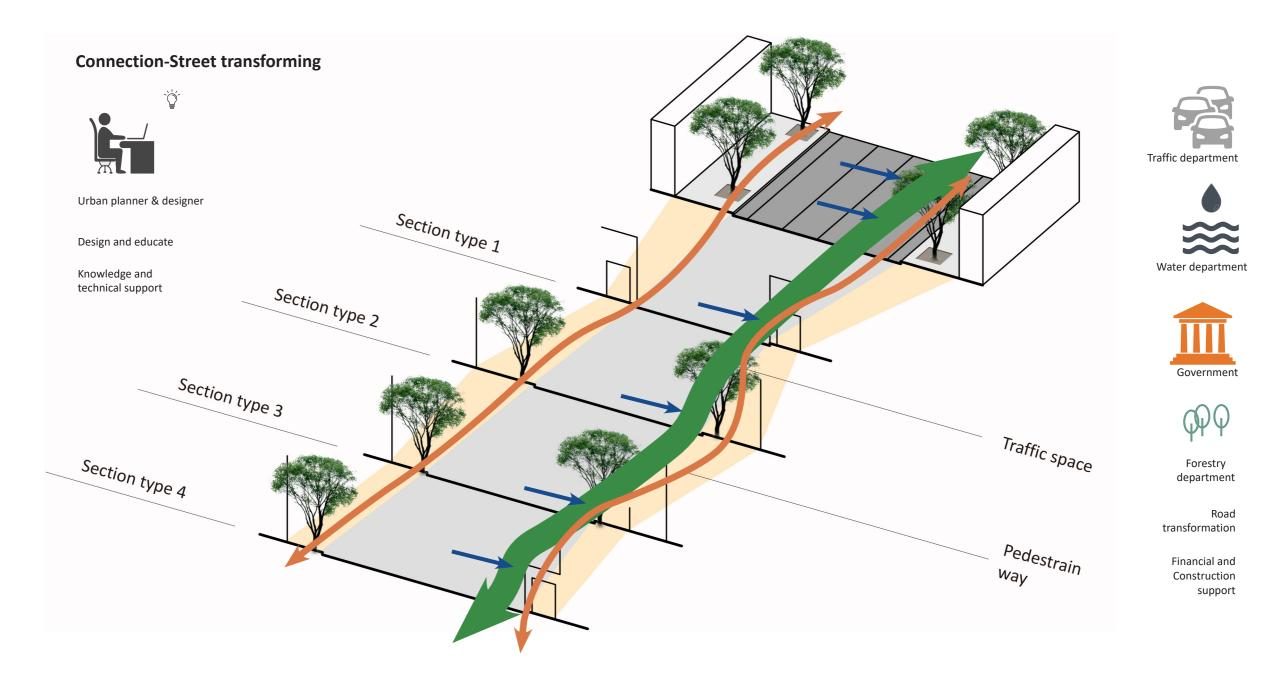


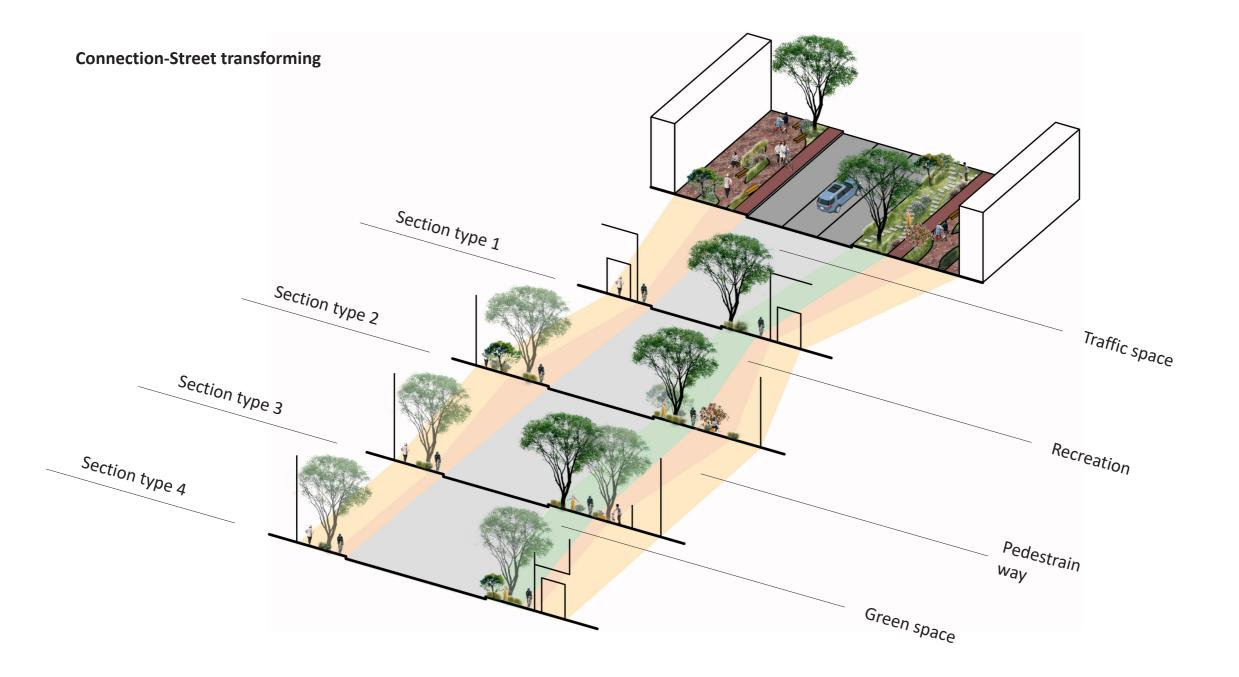


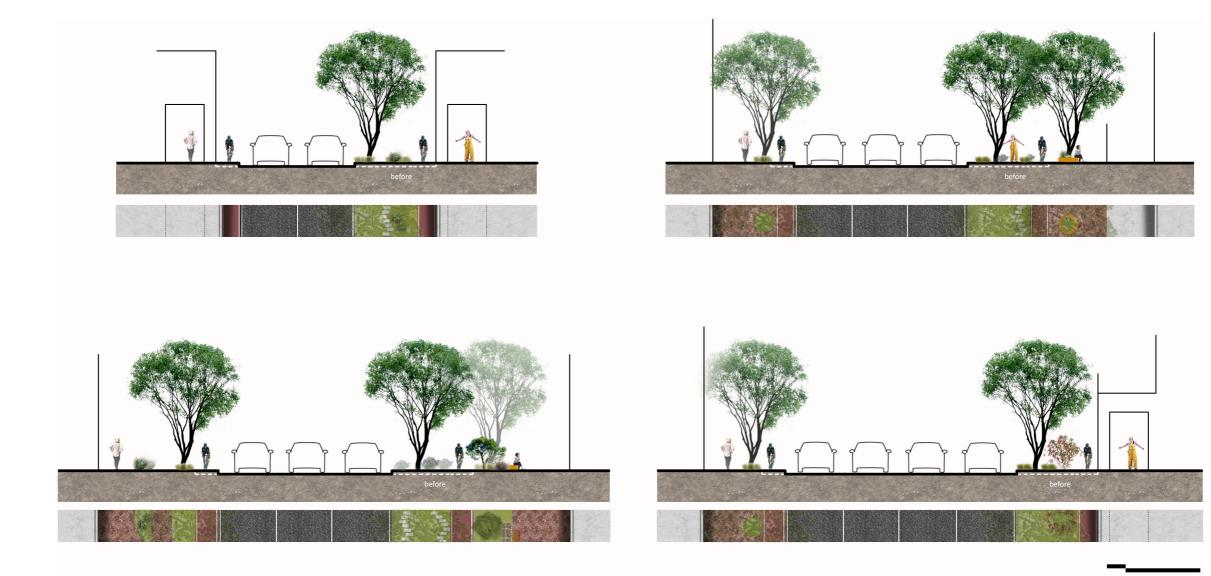
0M 10M 50M

Green Connection Street transforming








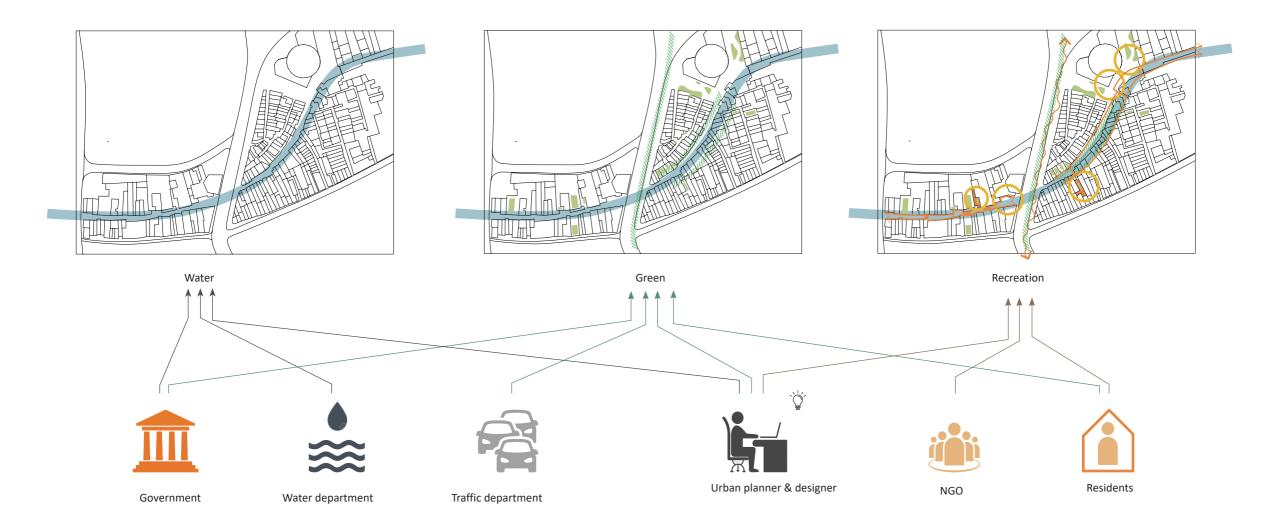


Yudaihao neighbourhood green-blue system

History of Yudaihao



Yudaihao Neighborhood green-blue system





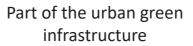


Lessons learned



Historical waterway water system connection







Interactive recreationalcultural system



Scale

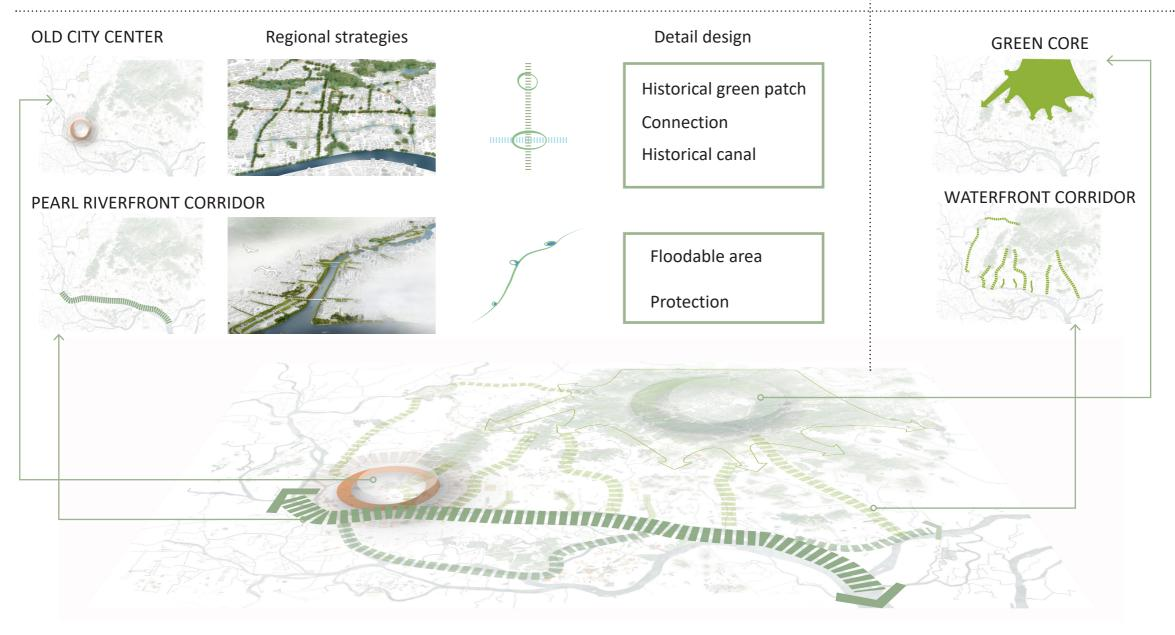




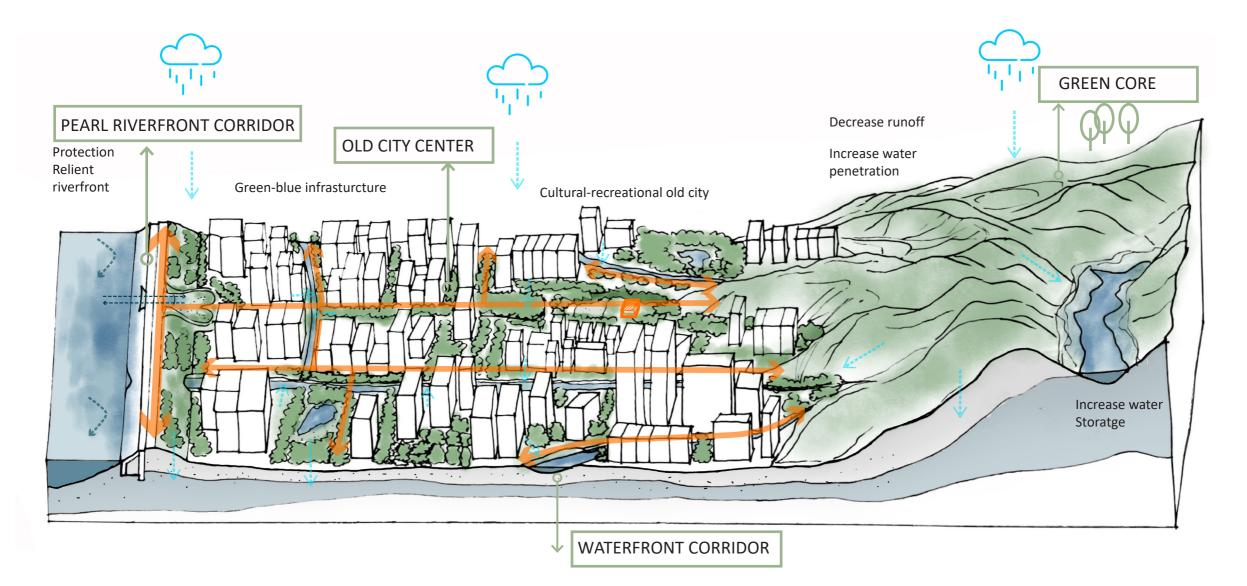


A LANDSCAPE-NATURE NETWORK IN GUANGZHOU

Existing parts of the structure



HOW DOES THE SYSTEM WORK?



A LANDSCAPE-NATURE NETWORK IN GUANGZHOU